
www.fortworthgov.org



City of Fort Worth Berry/Stalcup Urban Village Master Plan

December 2007



Prepared by: Freese and Nichols, Inc. 4055 International Plaza, Suite 200 Fort Worth, Texas 76109 (817) 735-7300 www.freese.com

In conjunction with:

Open Channels Group Komatsu Architecture Buxton Company



table of contents

Acknowledgements Project Team	
Chapter One: Introduction	
Purpose	
Background	
Project Process	
Public Involvement	18
Chapter Two: Existing Conditions	
Urban Village Context	. 20
Urban Village Existing Conditions	21
Chapter Three: Recommendations	
Summary of Recommendations	. 28
Concept Plan	
Development Opportunities	
Zoning	
Parks/Open Space	
Transportation Improvements	
Market Analysis	. 40
Appendix	
Development Opportunities Building Analysis Public Meeting Notes	



acknowledgements

Acknowledgements

City of Fort Worth elected and appointed officials, staff members, and key stakeholders from the Southeast Urban Villages provided invaluable assistance and insight throughout the process of developing this plan. The contributions of the following are truly appreciated:

Fort Worth's Mayor, City Council, and City Manager

Mike Moncrief

Mayor

Sal Espino

District 2 Councilmember

Chuck Silcox

District 3 Councilmember

Danny Scarth

District 4 Councilmember

Frank Moss

District 5 Councilmember

Jungus Jordan

District 6 Councilmember

Carter Burdette

District 7 Councilmember

Kathleen Hicks

District 8 Councilmember, Mayor Pro Tem

Wendy Davis

District 9 Councilmember

Charles Boswell

City Manager

City Plan Commission

Christopher Combest
District 1 Commissioner

Mark Barnes

District 2 Commissioner

Charles Edmonds, Jr. District 4 Commissioner

Jacq Duncan

District 5 Commissioner

Namon Hollis

District 6 Commissioner

Dennis Shingleton

District 7 Commissioner

Ramon Romero

District 8 Commissioner

Kim Martin

District 9 Commissioner

City Staff

Dale Fisseler, Assistant City Manager

Fernando Costa, Director, Planning and Development Department

Dana Burghdoff, Deputy Director, Planning and Development Department

Eric Fladager, Planning Manager, Planning and Development Department

Patrina Newton, Project Manager, Planning and Development Department

Noah Heath, GIS Planner, Planning and Development Department

We also would like to thank the following City departments for their

participation and support in this planning process:

Code Compliance

Community Relations

Department of Engineering

Economic & Community Development

Housing Department

Police Department

Parks & Community Services

Transportation & Public Works

Water Department



acknowledgements

Acknowledgements (cont.)

Local Agencies

Fort Worth Metropolitan Black Chamber of Commerce
Fort Worth Transportation Authority
Office of Congressman Michael Burgess, M.D.
Texas Department of Transportation - Fort Worth District
Southeast Fort Worth, Inc.

Stakeholders

Carver Heights East Neighborhood Association

Eastland Neighborhood Association

Historic Carver Heights Neighborhood Association

Ramey Place Neighborhood Association

Stop Six Sunrise Edition Neighborhood Association, Inc.

Project Team

Alfred Vidaurri Jr., AIA , AICP Principal-In-Charge, *Freese and Nichols, Inc.*

Wendy Shabay, AICP, Assoc. AIA Planner (Project Manager), *Freese and Nichols, Inc.*

Chris Bosco, P.E. Transportation Manager, *Freese and Nichols, Inc.*

Scott Fisher, AIA Architect, *Freese and Nichols, Inc.*

Mark Trance, Assoc. AIA, LEED Intern Architect, *Freese and Nichols, Inc.* **Shad Comeaux**, Assoc. AIA Planner, *Freese and Nichols, Inc.*

Tonya Veasey President (Public Relations), Open Channels Group, L.L.C.

Karl Komatsu, AIA President. *Komatsu Architecture*

Gordon Marchant, AIA Architect, Komatsu Architecture

Eugene Dominguez, AIA Architect. Komatsu Architecture **Charles Wetzel**Chief Operating Officer, *Buxton Company*

Chris BriggsProject Manager, *Buxton Company*



project team

Project Team Roles

Freese and Nichols, Inc. (Lead Firm)



Freese and Nichols is a Fort Worth-based engineering, planning, architectural and environmental science firm. Since 1894, Freese and Nichols has built its practice on a strong foundation of client service and a continued commitment to project excellence. With offices through-

out Texas, the firm retains a professional group of nearly 400 planners, architects, engineers, environmental scientists, construction managers, technical professionals and support personnel.

Freese and Nichols' role on this project was to lead the urban design and planning effort and serve as project manager, coordinating all team efforts. Freese and Nichols provided oversight and facilitation for stakeholder and public meetings, coordinated with City staff, and produced the *existing conditions* and *recommendations* sections of this report.

Komatsu Architecture





Komatsu Architecture is a Forth Worth-based architecture firm providing expertise in architecture,

interior design, renovation, and adaptive reuse. Established in 1959, Komatsu has enjoyed a long history providing architecture and related services to local, state, national, and international clients.

Komatsu's role on this project was to recommend urban village boundaries and identify appropriate and realistic development opportunities based on existing use analysis, available land, proposed zoning and preferred densities.

Buxton Company



Buxton Company is the industry leader in customer analytics and retail site selection technology, providing strategic target marketing research services to major retailers, cities and economic development groups throughout the United States.

Buxton's role on this project was to perform site visits and initial analysis of the retail potential on the urban village. Its team identified retail matches for each village's trade area and assembled individual marketing packages for each targeted retailer. The market analysis is a separate document that accompanies this master plan.

Open Channels Group



Open Channels Group, L.L.C. is a minorityowned public affairs firm, which provides services to public, private, special interest groups, and grassroots organizations.

Open Channels Group led the public involvement plan by identifying and contacting Southeast Fort Worth stakeholders for input and involvement during the urban village planning process. Open Channels organized stakeholder roundtable discussions, community stakeholder public meetings, and provided information for neighborhood association newsletters, mailings, and meeting notes to keep the public informed.





In April 2007, the City of Fort Worth engaged the planning, architectural and engineering firm of Freese and Nichols, Inc. to produce a master plan for five of the City's urban villages in southeast Fort Worth. This document addresses the Berry/Stalcup Urban Village.

Purpose

A master plan provides a process to make informed decisions, manage development in an orderly fashion, and guide the physical evolution of the built environment. The master planning process is intended to engage participants, build consensus, and provide a road map to achieve desired growth and development of an area.

As a result of a planning grant awarded for the Berry/Stalcup area, the City selected a team of consultants led by Freese and Nichols to focus on issues that included:

- Determination of an appropriate boundary for mixed-use zoning.
- · Analysis of existing and proposed land uses.
- Identification of transportation needs and priorities.
- Exploration of development opportunities.

This plan is designed to attract new and quality businesses, promote higher-density residential development, generate economic opportunities, and improve the pedestrian experience. It is a working document and can assist the City of Fort Worth in prioritizing capital improvement projects for urban villages over the next decade and beyond.



Background

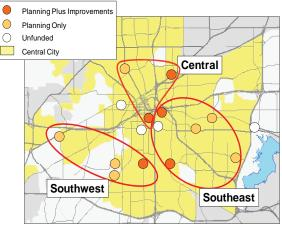
Since 2002, the City of Fort Worth has been working with private developers, business groups, and neighborhood associations to transform many of the central city's older yet memorable commercial districts into vibrant "urban villages." Active, diverse and prosperous urban villages will help promote the central city as an appealing alternative for families, businesses, and individuals.

What Are Urban Villages?

Urban villages are defined urban places where concentration of jobs, housing, commercial uses, public spaces, public transportation, and pedestrian activity is desired and actively promoted. They are frequently centered around significant

intersections. Urban villages serve as catalysts for public and private investment and support renewed economic activity in the central city, effectively building on the strengths of the area and connecting to adjacent neighborhoods.

In order to take advantage of the incentives available, an urban village must be zoned for "Mixed-Use" (MU). Because of the variation



The 16 designated urban villages have been clustered into three groups. The scope of this plan addresses the Berry/Stal-cup Urban Village located in the Southeast Cluster.

of stages in which planning has been done in these areas, each village requires its own unique planning emphasis. The villages vary in community involvement, status of mixed-use zoning, and previous planning efforts.

Urban Village Program History

The mayor-appointed Commercial Corridors Task Force, with guidance from neigh-

borhood stakeholders and community leaders, identified 13 urban villages along seven high-priority commercial corridors. The villages were identified as areas that are ripe for development and that hold investment potential despite social and economic redevelopment challenges. The identification and study of these villages was the subject of a two-year planning effort overseen by the Task Force.

The resulting Commercial Corridors Revitalization Strategy provided specific recommendations and strategies for revitalization that were adopted by reference into the City's Comprehensive Plan. Three strategies are central to the revitalization effort: mixed-use zoning, economic incentives, and capital improvements.

In 2005, the City Council directed the City Plan Commission to evaluate existing and potential new urban villages. As a result, six commercial districts were designated as urban villages. Several villages have been added or combined, and two have been eliminated from the original 13, bringing the total number of urban villages to 16.

Currently, the City is implementing strategies from the original report for these 16 urban villages. In the FY 2004 and FY 2005 federal appropriations bills, the City of Fort Worth received \$4.5 million in transportation funds ("Urban Village Funds") from the Federal Highway Administration earmarked for 12 urban villages. These funds were allocated for planning and transportation-related capital improvement projects within those urban villages.

The Urban Village Development Program

The Urban Village Development Program uses mixed-use zoning, Neighborhood Empowerment Zone benefits, and capital improvements to promote redevelopment and economic growth in the areas that have been designated as urban villages.

Mixed-Use Zoning

Mixed-use zoning helps provide a desirable combination of compatible residential, office, retail, and selected light industrial uses. Vibrant, compact, mixed-use districts:

- Help reduce the frequency and distance of car trips.
- Foster safe, active pedestrian environments.



- Provide residential and employment density to support public transportation and neighborhood businesses.
- Attract residents and employees looking for urban amenities.



Mixed-use retail and residential development

Neighborhood Empowerment Zones

The City's principal incentive for urban village revitalization is the Neighborhood Empowerment Zone (NEZ) program. Economic incentives greatly increase the success of the urban villages by promoting desirable residential and commercial development and density. Household growth in and around the villages strengthens the market for area businesses. These businesses, in turn, provide goods, services and jobs for area residents. Central city economic redevelopment also expands the city's tax base.

An NEZ designation offers incentives to qualified mixed-use, residential (owner-occupied, investor-owned single-family, and multifamily developments), community facilities, commercial, and industrial projects. Incentives include, but are not limited to, municipal property tax abatement, development fee waivers, and release of city liens.

Capital Improvements

One of the strategies for revitalizing the urban villages is to provide capital improvements that leverage private investment and enhance pedestrian and transit access. Three types of public investment will help spur development in the villages:

- Off-site improvements (infrastructure, streetscape, and landscape improvements).
- Specific community facilities (structured parking, water and sewer service, roadways and sidewalks, or other public amenities).
- Collaboration with developers and investors through Community Facilities Agreements (CFA) or by facilitating the approval process.

There are other funding options that may be available for urban village development, such as the State Transportation Enhancement Program and the North Central Texas Council of Governments (NCTCOG) Sustainable Development program. The urban village development program uses the tools described above to create and promote compact, pedestrian-oriented mixed-use development.

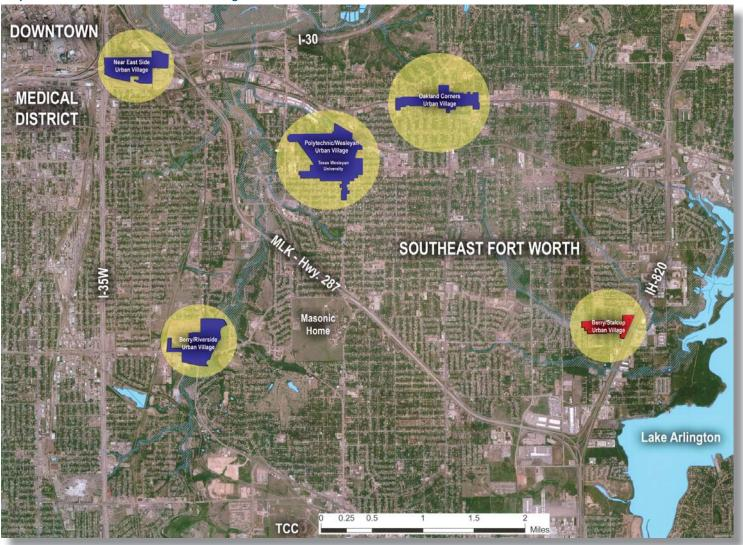
Priority Task

As part of the application for funding, stakeholders identified priority tasks for their respective villages choosing between four tasks: market analysis, traffic engineering, mixed-use zoning, and design guidelines. The chart below depicts the priority in which these items were ranked for each village. Based on this stakeholder prioritization, the Berry/Stalcup Urban Village master plan includes a market analysis. The market analysis will be used to identify potential businesses for future economic development.

	PHASE ONE				PHASE
Village	Mixed-Use Zoning	Market Analysis	Traffic Engineering	Design Guidelines	TWO
Berry/Riverside	3	4	1	2	✓
Berry/Stalcup	2	1	4	3	
Near Eastside		3	1	2	1
Oakland Corners	4	2	1	3	
Polytechnic/ Wesleyan	4	1	2	3	



Map of Southeast Cluster Urban Villages



Source: Freese and Nichols, Inc.




Previous Planning Documents

Below are previous plans and documents that have addressed the Berry/Stalcup Urban Village, which can also be used in coordination with this Master Plan for quidance in the village's future growth and development.

For additional information on these plans, contact the Planning and Development Department at 817-392-8000, or visit the websites referenced below.

Comprehensive Plan, City of Fort Worth (2007)

The Comprehensive Plan is the City of Fort Worth's official guide for making decisions about growth and development. The Plan is a summary of the goals,



City of Forth Worth's 2007 Comprehensive Plan

objectives, policies, strategies, programs, and projects that will enable the City to achieve its mission of focusing on the future, working together to build strong neighborhoods, developing a sound economy, and providing a safe community.

The City's mission is evident in the Comprehensive Plan's promotion of the

Urban Village Development Program, which encourages mixed-use zoning in designated villages and Neighborhood Empowerment Zone benefits for qualifying development projects. The Urban Village Development Program provides capital improvements that leverage private investment and enhance pedestrian and transit access.

The Comprehensive Plan lists criteria for urban village designation, including:

- Presence of a market opportunity in the near/long-term.
- Upward trend in local investment.
- Ability to create mixed-use activity centers, emphasizing live/work/play opportunities with multi-modal access.
- Demonstrated community need, both perceived and quantified, and presence of unified, energetic stakeholders.
- · Compatibility with the Comprehensive Plan.
- Physical environment including parks and open space, public improvements, historic building stock, etc.
- Potential for creating key entryways or gateways into development areas.

For more information, go to www.fortworthgov.org (navigate to the Comprehensive Plan on the Planning and Development Department's web page).

Central City Commercial Corridors: Revitalization Strategy, Final Report of the Commercial Corridors Task Force (2002)

Commercial districts located on commercial corridors are reemerging as regional destinations in cities throughout the nation. In virtually every story of success, redevelopment and new development within these districts has been the result of nurturing and growing each diverse segment of the local economy, eliminating barriers to investment, and marketing positive changes through an overall image of vitality.


The City of Fort Worth seeks to revitalize its central city and commercial corridors by promoting redevelopment in mixed-use growth centers – districts that are compact, contain a mix of land uses, and give emphasis to pedestrian and transit access. Encouraging new investment to develop a mix of land uses in an environment that promotes pedestrian and transit access and that creates a unique sense of place has been identified as the central goal in the renaissance of these mixed-use growth centers. The Commercial Corridors Revitalization Strategy provides the direction to move this vision towards reality.



The Commercial Corridors Task Force identified and prioritized commercial corridors located in the central city. City staff identified 31 corridors, based on three criteria:

- Corridors must be located along a designated arterial street.
- · Corridors must be one mile or greater in length.
- Corridors must be characterized by predominantly commercial land uses.

Given the large number of corridors and limited City resources, the Task Force asked staff to analyze the corridors according to criteria related to economic distress and development potential. Based on this analysis, the Task Force assigned priority to 15 corridors. In an effort to further concentrate revitalization efforts, the Task Force then assigned top priority to five corridors: East Lancaster Avenue, East Rosedale Street, Hemphill Street, West Seventh Street, and Camp Bowie Boulevard. In addition to the five commercial corridors selected by the Task Force, the City Council had previously assigned priority to Berry Street, North Main Street, and the Downtown portion of Lancaster Avenue. In 1998, the City allocated capital improvement bond funds to these three corridors, and has subsequently



Central City Commercial Corridors

secured significant amounts of federal and state funding to provide streetscape and landscape improvements.

For more information, go to www.fortworthgov.org (navigate to the Central City Commercial Corridors report on the Planning and Development Department's web page).

Fort Worth's Mixed-Use Zoning Standards (2005)

The City of Fort Worth Comprehensive Plan designates mixed-use growth centers as areas where compact, pedestrian-scaled, mixed-use neighborhoods and commercial districts should be developed. Within these growth centers, and in other

appropriate areas, such as designated urban villages, mixed-use zoning helps provide a desirable combination of compatible residential, office, retail, and selected light industrial uses.

Mixed-use zoning standards are significantly different than the conventional standards of other commercial districts. Because the classifications are intended



Fort Worth's Mixed-Use Zoning Standards

to encourage a compatible mix of residential and non-residential uses, the mixeduse standards place more emphasis on the form, or design, of new development. This illustrated guide is the most effective way to present these form-based standards.

The mixed-use zoning classifications are:

- MU-1 Low-Intensity Mixed-Use District Provides areas in which a variety of housing types may exist among neighborhood-serving commercial and institutional uses.
- MU-1G Greenfield Low-Intensity Mixed-Use District* Promotes low intensity mixed-use development in undeveloped mixed-use growth centers.



- MU-2 High-Intensity Mixed-Use District Provides areas in which a variety of higher density housing types may exist among commercial, institutional, and selected light industrial uses.
- MU-2G Greenfield High Intensity Mixed-Use District* Promotes high-intensity, mixed-use development in undeveloped mixed-use growth centers.
 - * The greenfield zoning classifications are limited to sites of at least 100 acres.





MU-1: Low-Intensity Mixed-Use Development.

MU-2: High-Intensity Mixed-Use Development

For more information, go to www.fortworthgov.org (navigate to the Mixed-Use Zoning Guide on the Planning and Development Department's web page).

Southeast Fort Worth Action Plan (1999)

The Southeast Fort Worth Action Plan identified more specific plans and a series of action steps to fulfill specified economic goals over a 10-year period. These economic development actions are designed to complement neighborhood development initiatives and the City's Comprehensive Plan. The goals of the action plan include major business growth, new business locations, and the creation of quality jobs close to home for southeast residents. This will result in substantial economic empowerment of southeast residents when combined with focused workforce development, training, and neighborhood capacity building.

This plan established key action steps:


• Establish and sufficiently fund Southeast Fort Worth, Inc. The absence of "master developers/investors" to plan and promote all or portions of the southeast is the main

obstacle to attaining the economic potential and goals of the area. Businesses that are expanding and relocating expect to find the services and investment confidence that comes from committed investors/developers.

- 1. Apply an "all-day-every-day" focus on the economic development action steps.
- 2. Fulfill the role of "master developer/investor." Advocate for the economic zones and business park areas in collaboration with all stakeholders.
- 3. Be a facilitator for investors and businesses to be assured that their investments will have short term and long term value success.
- Start immediate implementation of one or two initiatives in each of the target areas. There are nine initiatives recommended for immediate implementation.
- Create hiring priorities, customized training, and similar programs to maximize hiring and upward mobility for residents of the southeast area.

The Southeast Fort Worth Action Plan provides a strategic opportunity for business development, workforce development, and retail development.

For more information, contact Southeast Fort Worth, Inc. at 817-871-6542 or www.southeastfw.com



Southeast Fort Worth Action Plan



Model Blocks Program

The Model Blocks (MB) Program is the City of Fort Worth's premier neighborhood revitalization program aimed at "building strong neighborhoods, a safe community and sound economy". It makes a visible impact in a manageable geographical area by concentrating City activities and resources of \$1.2 million in Community Development Block Grant (CDBG) and HOME Investment Partnerships Program (HOME) funds in the selected neighborhood. From the inception of the program in 1993, 18 MBs have been selected.

The Stop Six Sunrise Edition Model Blocks Plan was completed in 2005. This neighborhood is located in southeast Fort Worth. During the past thirty years,

a decline in population, increase in criminal activity, lack of economic investment, and aging housing stock have contributed to the current state of distress. Neighborhood disinvestment is evidenced by the prevalence of vacant lots where homes once stood. The Model Blocks plan addressed housing, infrastructure, and public safety. These same issues will be addressed in the urban village master plan.

The boundary of this Model Blocks neighborhood overlaps the Berry/Stalcup Urban Village boundary. The Model Block's bound-



Stop Six Sunrise Edition Model Blocks Boundary

aries are: Ramey to the north, Village Creek to the west, East Berry Street to the south, and Stalcup to the west.

The close proximity of this neighborhood to the urban village will help develop public-private partnerships and leverage resources to become more effective in the redevelopment of both the Stop Six Sunrise Edition and the Berry/Stalcup Urban Village.

Stop Six NEZ Plan

This plan is used by the Historic Stop Six Empowerment Coalition (HSSEC) as a guiding document for itself and its partners to address demographic, economic, and physical challenges facing the Stop Six neighborhood. The NEZ plan specifies the goals, objectives, strategies, and activities that the organization will undertake or facilitate to achieve its vision. The goals of HSSEC's activities are: improve existing conditions, increase diversity, and promote targeted mixed-use development. The major activities HSSEC envisions include:

Housing and Community Development

- Raise funds from public and private sources to improve the existing housing stock.
- Develop decent, affordable, and diverse housing through land banking, infill development (construction of new homes), and purchase, rehabilitation, and resale of existing homes.
- Facilitate quality housing development initiated by other developers.

Economic Development

- · Work with the City to reuse abandoned vacant properties through land banking.
- Raise funds and work with the City and other non-profit organizations to establish
 a business loan fund, and provide technical assistance and job training programs.
- Raise funds to conduct a market study for the NEZ.

Infrastructure Improvements

• Work with the City and raise funds to improve the conditions of the neighborhood, including streets, sidewalks, water, sewer, streetscape, and parks.

Public Services


- Raise funds and work with the Fort Worth Independent School District and other non-profit organizations to establish youth programs, drug prevention and treatment programs, etc.
- Organize neighborhood clean-ups to improve the image of the neighborhood.
- Organize and work with the city in fighting crime and drug problems.

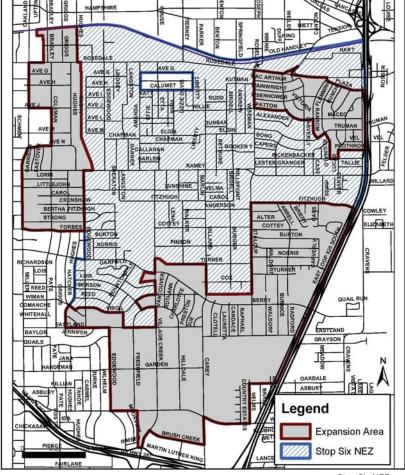


The implementation time frame for the above activities is ten years. In order to develop a focus for redevelopment, HSSEC identified five target areas in the NEZ for commercial and mixed-use development:

- 1. East Berry Street between Village Creek Boulevard and Edgewood Terrace.
- 2. East Rosedale Street.
- 3. Ramey Avenue.
- 4. Amanda Avenue.
- 5. Intersection of Loop 820 and Ramey Avenue.

These are the target areas where HSSEC will concentrate its short-term activities. Specific short-term strategies for the first three years, the funding needed to accomplish them, and potential funding sources are also identified in the NEZ plan. At the time the plan was prepared, no funding was committed except for the housing development projects. HSSEC will raise funds from public and private sources and partner with various organizations including Southeast Fort Worth, Inc., Stop Six/Poly Oversight Association, developers, lenders, the City of Fort Worth, and other partners in the implementation of the NEZ Plan.





Stop Six NEZ



Project Process

The planning team employed a proven planning methodology which included five phases of work: Mobilization, Data Gathering, Analysis, Review and Recommendations.



Mobilization

During the Mobilization Phase, the planning team met with stakeholders and City staff to kick-off the urban village planning process. At that time, the schedule and a public involvement process plan was established.



Data Gathering

During the Data Gathering Phase, the planning team collected and compiled a large amount of data to provide essential background information necessary to adequately assess the urban village. The planning team collected site data, photographs, maps, plans, and reports.

The planning team also conducted a series of public meetings with community stakeholders. On three occasions, the meetings were held at locations within or near three of the urban villages. The meetings were well attended and the team received a tremendous amount of information and input that helped shape the final plan.



Breakout sessions for the five urban villages were also conducted at each meeting. These breakout sessions gave stakeholders from each village the opportunity to present their collective vision and discuss in detail the issues in their village.



Analysis

During the Analysis Phase, the planning team gave thorough consideration of existing conditions. Issues were summarized and potential recommendations were explored. The team received continual feedback from various stakeholders; City staff; District 5 representative, Councilmember Frank Moss; and affected agencies, which brought consensus to recommendations and future improvements.



Review


During the Review Phase, the planning team drafted concepts and preliminary recommendations and presented to the community at the second public meeting to gather feedback. The draft concepts and recommendations were reviewed by City staff and a group of developers and investors for a reality check.

The input from all the parties above resulted in some changes and new information made to the concepts and recommendations.

Recommendations

During the Recommendation Phase, draft reports were written summarizing the process, issues, and outcomes of the planning effort. These reports were presented to the City Plan Commission and City Council for review and comment.

This report concludes the recommendations of a seven-month planning effort to ultimately be adopted by the City Council and serve as a guide for future development in the Berry/Stalcup Urban Village.



Public Involvement

Public involvement and community support are critical components of the urban village planning process. It is imperative to understand the dynamics from a neighborhood and business stakeholders' perspective. The public involvement in Berry/ Stalcup's master plan was an integral part of the planning effort to help build consensus among stakeholders.

Open Channels Group, a local public affairs firm located in southeast Fort Worth, provided an array of services to ensure ongoing stakeholders' input and involvement. Because people appreciate the ability to be heard and give their input, public and stakeholder meetings were held throughout the project.

Following is a summary of the overall public involvement plan:

- Held three public meetings at facilities in or near one of the five southeast urban villages.
- Outreach made to Hispanic residents by drafting the meeting notice in Spanish, distributing those notices to organizations with a high number of Hispanic clients, and providing Spanish translation at the public meetings.
- Mailed and distributed over 550 meeting notices and placed notices at libraries and community centers located in the southeast sector, and sent email reminders prior to each public meeting.
- Used a questionnaire to receive stakeholder input.
- Drafted meeting notes.
- Posted the meeting presentations and other information on the City's website.

During these meetings, a broad spectrum of issues and needs were discussed including traffic circulation, streetscape improvements, mixed-use development, transportation, etc. A summary of the most notable issues for the Berry/Stalcup Urban Village are listed in the recommendations section.

Public Meetings

Date	Time	Meeting Location		Attendance
4-12-07	6:30-8:30 p.m.	Public Meeting #1	Polytechnic United Methodist Church	76
7-19-07	6:30-8:30 p.m.	Public Meeting #2	Dunbar High School	59
7-25-07	1:30-4:00 p.m.	City Plan Commission Briefing	City Hall	*
9-20-07	5:30-8:30 p.m.	Congressman Burgess' Economic Summit	Tarrant County Resource Connection	60
9-27-07	6:30-8:30 p.m.	Public Meeting #3	Morningside Middle School	44
11-16-07	10:00 a.m noon	City Plan Commission Briefing and Public Hearing	City Hall	*
11-27-07	8:30-10:00 a.m.	Pre-Council Briefing	City Hall	*
12-4-07	7:00-9:00 p.m.	City Council Public Hearing	City Hall	*

^{*} These meetings were open to the public. Attendance was not taken.





Many of the major issues and needs were discovered through a thorough study of the existing conditions. The planning team noted many recurring themes, statements, and observations.

This section captures the existing conditions of the village including context, zoning, ownership, and other conditions related to land use and development.



Urban Village Context

The Berry/Stalcup Urban Village is located in southeast Fort Worth about seven miles southeast of Downtown. East Berry Street and Stalcup Road run through the heart of the urban village. Loop 820 is less than a mile east of the village.

The Berry/Stalcup Urban Village is approximately 37.7 acres. Light industrial, neighborhood commercial restricted, general commercial, and two-family residential are the predominant zoning classifications in this village. There are many vacant lots that have redevelopment potential. The nearby neighborhood just south of East Berry Street has residential infill opportunities.

The Fort Worth Independent School District has four schools less than a mile from this urban village: Sunrise-McMillian Elementary School, Maudrie M. Walton Elementary School, Dunbar Middle and High Schools. There are five parks within two miles of the urban village, with the potential of park development along Wildcat Branch Creek within the village boundaries.

The Fort Worth Transportation Authority has several routes that run through the village connecting residents to various areas of the city.

Stakeholders of the Berry/Stalcup village envision a vibrant, compact, pedestrian-oriented mixed-use environment that provides neighborhood retail services and open-space amenities within walking distance to residential areas.

Major Accomplishments

Several major activities have been accomplished within this village. These accomplishments include:

- The area has been designated as a Neighborhood Empowerment Zone.
- Historic Carver Heights, Stop Six Sunrise Edition, and the Carver Heights East neighborhoods were each awarded a \$1.2 million grant from the City's Model Blocks program.





Urban Village Existing Conditions

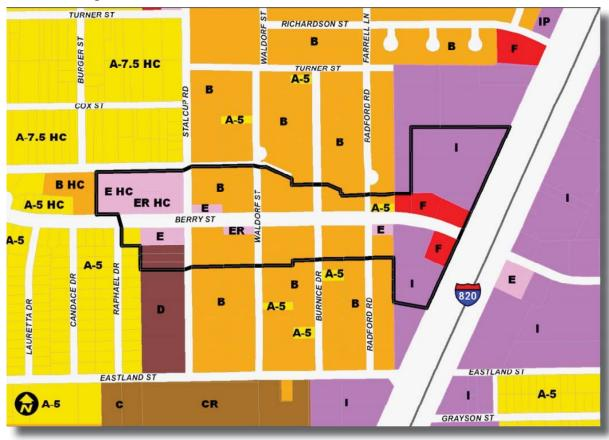
Berry/Stalcup Urban Village Boundary



This village is bounded by Loop 820 on the east, Wildcat Branch Creek to the north, Raphael Street to the west, and approximately four parcels south of East Berry Street to the south. This includes two large parcels along Loop 820 frontage road: one on the south side of East Berry Street and one just north of Wildcat Branch Creek.



Current Zoning





Source: City of Fort Worth Planning and Development Department

Seven zoning classifications exist in the Berry/Stalcup Urban Village.

The parcels located in the center of the village are primarily zoned duplex (B). The existing commercial zoning is primarily located along the western end of the village near the intersection of East Berry and Stalcup Road. Light industrial (I) and general commercial (F) zoning make up the eastern end of the village.

These zoning classifications reflect past land uses that were generally segregated, e.g., residential and commercial uses were separate. The development standards associated with these zoning districts are not conducive to creating a compact, pedestrian-oriented, mixed-use urban village.

The master plan recommends rezoning the property in the village to an appropriate mixed-use zoning classification (refer to Recommendations section for more detail).



Future Land Use



The future land use maps of the City of Fort Worth's 2007 Comprehensive Plan reflect a traditional neighborhood pattern of predominantly single-family residential uses, with neighborhood commercial centered around a key intersection.

In the Berry/Stalcup Urban Village, the single-family residential designation represents 40.6 percent of the property. To be compatible with the recommended MU-1 zoning, the single-family designation will need to be changed to one that supports MU-1, such as general commercial.

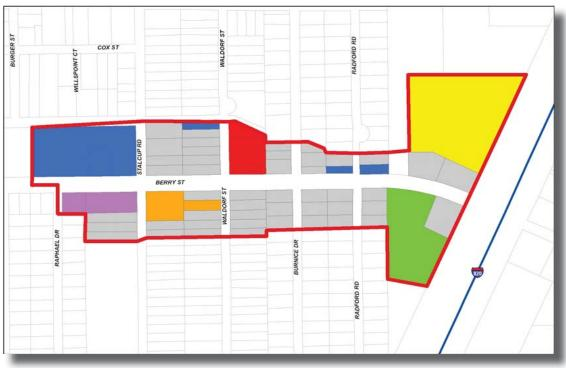
The freeway frontage properties are designated light industrial and a mixed-use growth center, which are appropriate designations for the recommended MU-2 zoning.

Source: City of Fort Worth Planning and Development Department

Future Land Use Designations Agricultural (Vacant) Low-Density Residential General Commercial Infrastructure Rural Residential Medium-Density Residential Light Industrial Open Space Suburban Residential High-Density Residential Heavy Industrial Existing Public Parkland Single-Family Residential Institutional Manufactured Housing Neighborhood Commercial Industrial Growth Center



Major Property Owners by Acreage



ID	Property Owner	# Parcels	Acres
	Fort-Rowlett-Land, JV	1	6.17
	City of Fort Worth	5	4.43
	DJK, Inc.	1	3.27
	Sanders Etal.	6	1.28
	Dinh Vo, Etux BE	2	1.14
	St. Matthews Baptist Church	2	1.09

Source: Tarrant Appraisal District, 2007.

Based on Tarrant Appraisal District property records, the two largest property owners in this village are Fort-Rowlett-Land Joint Venture and the City of Fort Worth. The other property owners listed own at least one acre, and the remaining owners in the village own less than an acre.



Brownfield

Brownfield sites are "real property, the expansion, redevelopment, or reuse of which may be complicated by the presence or potential presence of a hazardous substance, pollutant, or contaminant." Brownfield sites may or may not have environmental contamination.

Brownfields are land previously used for certain industrial or commercial purposes that may be contaminated by low concentrations of hazardous waste or pollution, but which has the potential to be reused if cleaned up. Land that has higher concentrations of hazardous waste or pollution, such as Superfund or hazardous waste sites, does not fall under the brownfield classification.

Generally, brownfield sites are found in a city's industrial section. Brownfield sites may contain abandoned factories or commercial buildings, or other potentially polluting operations. Many brownfield sites are close to important shipping routes such as highways and rivers. Small brownfield sites also may be found in older residential neighborhoods. For example, former dry cleaning establishments and gas stations used and stored materials that could contaminate the environment. Such real or perceived contamination may cause land to sit idle for decades. Cleaning up and reinvesting in these properties increases the local tax base, facilitates job growth, capitalizes on existing infrastructure, reduces the need to consume raw land for development, and protects the environment.

Fort Worth's Brownfield Program encourages the redevelopment of economically distressed areas through environmental assessment, remediation, and education. The Environmental Management Department oversees the City's Brownfield Program. The Department has an extensive database of environmentally contaminated sites, as well as abandoned or idle commercial and industrial properties. Financial assistance in the form of



Legend

Source: City of Fort Worth Environmental Management Department



Brownfield Parcels

grants and loans is available to assess and clean up environmental contamination on a property. The City can provide information on the history of a property and assist with streamlining the regulatory and development process.

Redevelopment of brownfield sites plays an important part in the revitalization of older commercial districts, while supporting economic development and providing land needed for housing, transportation improvements, green spaces, and recreational facilities.

For more information on redeveloping a brownfield site, go to www. fortworthgov.org/dem, or call 817-392-6088.



Berry/Stalcup Brownfield Sites



BF Site #400 - 5729 East Berry Street







Recommendations for improvements and future of development are depicted in the following section. These include:

- Summary of Recommendations
- Concept Plan
- Development Opportunities
 - Land Analysis
 - Zones
 - Building Opportunity Analysis (see Appendix for calculations)
- Zoning
- Streetscape and District Identity
- Parks/Open Space
- Transportation Improvements
- Market Analysis



Summary of Recommendations

Following is a summary of recommendations pertinent to this village followed by the concept plan depicting proposed developments.

Development

- Concentrate development from Loop 820 to Stalcup.
- Encourage redevelopment of existing strip center.
- Accelerate foreclosures and demolition of run-down vacant building and houses along East Berry and near the Berry/Stalcup intersection.
- Encourage mixed-use development (commercial/office, residential, and retail).

Zoning

- Adopt the Berry/Stalcup Urban Village boundary as depicted in the concept plan on the following page.
- Rezone the area within the urban village boundary to Mixed-Use (MU-1 and possibly MU-2 along freeway frontage).

Streetscape/District Identity

- Create district identity, including monument signs, banner poles, public art, and signage.
- · Install trees along East Berry Street and additional landscaping.
- Provide gateway features at East Berry Street/Loop 820.

Parks/Open Space

Create a linear park along Wildcat Branch Creek. A trailhead for the park with
parking and a public plaza should be created on the northeast corner of East
Berry and Burnice. Consider commemorating the history of the area through the
design of the park/plaza area that is recommended along Wildcat Branch Creek.

Transportation

- Improve intersection at Berry/Stalcup.
- Improve bus stops along East Berry (signage, shelters, and pull-through drop-off/ pick-up lanes).
- Create pedestrian-friendly streets with wide sidewalks, street furnishings, and pedestrian lighting.

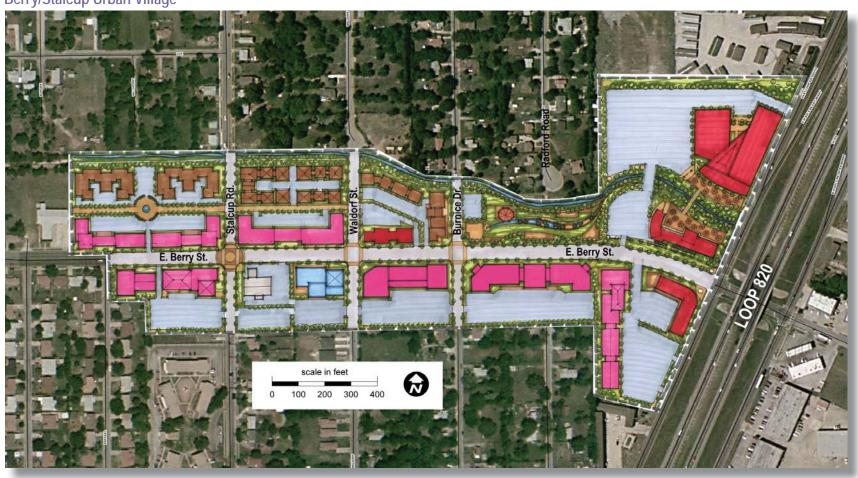
Market Analysis

• Target and pursue retailers based on the Buxton market analysis that accompanies this report.



Concept Plan

Berry/Stalcup Urban Village



Legend





Commercial/Retail





Institutional



Existing Building



Development Opportunities

To determine viable opportunities for future development, the land within the village boundary was assessed for the following:

- Land recommended to continue current usage for the foreseeable future, this includes St. Matthews Baptist Church (shown in red).
- Underutilized land recommended for higher and better uses (shown in green).
- Unimproved or vacant land that offers a potential for development (shown in purple).
- Unimproved land recommended for open space (shown in gray).

This land analysis was used as a basis for development of the concept plan.

Land Analysis





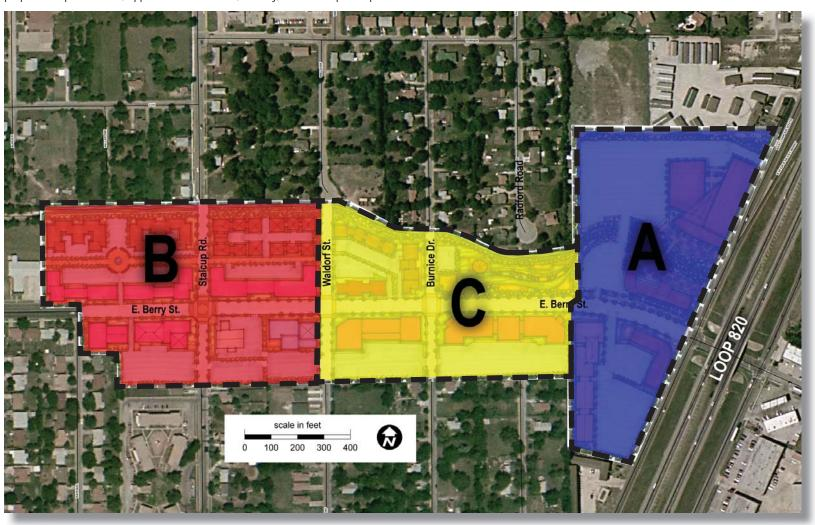
LAND & IMPROVEMENTS: UNDERUTILIZED- RECOMMEND HIGHER/BETTER USAGE UNIMPROVED LAND:
POTENTIAL FOR
DEVELOPMENT

UNIMPROVED LAND:
RECOMMEDATION FOR
OPEN SPACE USAGE



Development Opportunities Zones

The concept plan is divided into three zones for the purpose of focusing on the detail of proposed improvements, approximate land area, density, and development potential.





Zone A



Recommendations

Zone A borders Loop 820 on the east, providing an ideal location for a highly visible commercial redevelopment project. The site is proposed to feature an attractive greenway along Wildcat Branch Creek, providing an opportunity for outdoor dining with views of the restaurant/commercial facility envisioned for the northwest corner of East Berry Street and the Loop 820 service road.

The proposed greenway extends for the full length of the urban village. A walking/hiking/biking trail along the creek will provide pedestrian connectivity, recreational opportunities, and an open space corridor through the village. A pedestrian footbridge is recommended to provide pedestrian access to parking adjacent to the intermediate-sized retail store at the extreme northeast corner of the village. This area will provide additional parking for the restaurant as the enhanced pedestrian environment between the buildings promotes shared or complementary functions between the proposed retail store and restaurant.

Vehicle access is provided to the site directly from the Loop 820 service road. The restaurant will be accessible from the service road via a creek crossing provided to connect the parking areas, as well as from East Berry Street.

The recommended use for the southern portion of this zone incudes a retail site and/or convenience store at the corner of East Berry Street and Loop 820 along with a mixed-use center along the frontage road.

The village gateway feature for the east terminus of the village will be constructed in this zone on East Berry Street.

Building Opportunity Analysis GROSS LAND AREA LAND WITH DEVELOPMENT POTENTIAL DENSITY/SF OF BUILDING AREAS

FLOOR AREA RATIO

560,400 SF/12.87 ac. 498,400 SF/11.44 ac. 137,000 SF 0.27



Zone B



Recommendations

Zone B should contain urban village gateway features at the west terminus of the village. The intersection of East Berry Street and Stalcup Street should be reconstructed to provide an attractive village focal point with special crosswalk pavement, intersection-control upgrades, and pedestrian upgrades as described in the Transportation Improvements section.

The proposed Wildcat Branch greenway borders the northern edge of Zone B, providing a natural amenity for the planned residential development along the creek. Direct access to the planned hike/bike trail can be provided at numerous points along the northern edge of Zone B.

The new institutional facility proposed adjacent to the existing church is envisioned as a community facility for adult day care, community meetings, and other community center functions. The proposed facility would augment the services to be provided at the church, offering additional parking, food preparation/serving capability, increased meeting room space, and other similar characteristics.

Building Opportunity Analysis

GROSS LAND AREA
LAND WITH DEVELOPMENT POTENTIAL
DENSITY/SF OF BUILDING AREAS
FLOOR AREA RATIO

470,050 SF/10.79 ac. 435,050 SF/9.99 ac. 343,000 SF 0.78



Zone C



Recommendations

Zone C is the mid-section of this east-west linear village. This area is expected to accommodate new residential development along the creek, as well as, retail/commercial developments with upper level residential along Berry. A park is planned for the area directly north of Berry where the creek bends south. This provides an opportunity for direct access to the hike/bike trail system. The park should include playground facility, a pavilion, and other amenities to enhance the park setting. A small parking lot within the park serves as a trail-head for the linear trail system. A plaza commemorating the historic significance of "Stop Six" is recommended as a part of the open space.

Pedestrian footbridges can provide access from the cul-de-sac at Radford Road and other points along the creek, enhancing connectivity with the neighborhood to the north.

Building Opportunity Analysis GROSS LAND AREA LAND WITH DEVELOPMENT POTENTIAL DENSITY/SF OF BUILDING AREAS FLOOR AREA RATIO

348,700 SF/8.01 ac. 274,400 SF/6.3 ac. 206,000 SF 0.75



Recommended Zoning



Source: City of Fort Worth Planning and Development Department



The current zoning districts, which promote segregated uses, will not support the community's vision of a mixed-use, pedestrian-oriented urban village as described in this master plan.

Low intensity mixed-use (MU-1) is recommended for the entire village except for the freeway frontage property, which is recommended for high intensity mixed-used (MU-2).

The design characteristics of both the MU-1 and MU-2 development include pedestrian-friendly streets with wider sidewalks; taller buildings with minimal setbacks and transparent storefronts; on-street parking and street trees to help separate pedestrians from street traffic; and structured parking or surface lots located behind buildings.

MU-2 zoning is more intense than MU-1 and allows for selected light industrial uses.



Example of MU-1: Retail and Residential



Example of MU-2: Restaurant, Office and Residential



Streetscape and District Identity



Legend

Sidewalk

Streetscaping
New Trails

Gateways

Intersection Improvement

The Berry/Stalcup Urban Village will have more places to live, work, shop and play. It will be a unique and pedestrian-oriented place, that offers a higher quality of life. This village will serve as the east gateway entrance to the East Berry Street Corridor and the west gateway to Lake Arlington. The streets in this village should be safe for pedestrian walking and crossing. They should also provide amenities to establish a comfortable walking environment. Lighting is an additional need to establish a district identity and to promote a safer environment.

Recommendations for streetscape and district identity include:

- Preserve history of the Stop Six historic area by including public art, signage, public plazas, statues, and other opportunities to display and respect the heritage of the area.
- Create a district identity along East Berry Street by adding appropriate monument signs, banner poles, public art, signage, benches, trash receptacles, and other street furnishings.
- Provide gateways at the corner of East Berry Street and Loop 820, and at the Berry/Stalcup intersection.
- Add street trees and pedestrian lighting evenly spaced along East Berry Street as a first priority and Stalcup as second priority.
- Berry/Stalcup is the major intersection in this village, so it should stand out with special paving patterns, enhanced crosswalks, and public art.
- Add continuous sidewalks along all streets within the village and replace existing sidewalks that are in disrepair.



Example of Streetscape Improvements



Parks/Open Space



Legend

Sidewalk

Streetscaping

New Trails



Example of an Urban Trail/Walkway

The Berry/Stalcup Urban Village has a unique opportunity to take advantage of Wildcat Branch Creek along the northern boundary of the village. The creek is currently overgrown and underutilized. It should be cleaned up and dredged as needed, and a linear park along the creek should be established. Other park and open-space recommendations include:

- Create a trailhead for the community to access the proposed creekside trail and Wildcat Branch linear park.
- Provide a park/plaza area within the village. The ideal spot for a
 plaza and trailhead is shown on the concept plan. This area is
 centrally located in the village and, because of the flood plain that
 encompasses much of these parcels, open space is a viable land
 use. The plaza could serve as a location for public art to commemorate the history of the area.



Proposed linear park in the Berry/Stalcup Urban Village

Transportation Improvements

Assessment

East Berry Street within the Berry/Stalcup Urban Village limits is a four-lane undivided roadway. The pavement surface is asphalt and in good condition. There is no streetscaping and no pedestrian lighting (image 1). There are overhead utility lines that run along several streets (image 2).

Transportation Deficiencies

The most significant deficiency on the East Berry Street corridor is a lack of ADA compliant accessible ramps.



(Image 1)

Other deficiencies include crumbling curbs at East Berry and Loop 820 (northeast corner), and sidewalks in disrepair north of Berry with grass overgrowth along sidewalks and curbs throughout the village. In addition, crosswalks are currently not provided or difficult to distinguish (image 3).



(Image 2)



(Image 3)



Transportation Recommendations

- Construct new ADA sidewalk ramps at the East Berry Street intersections with Stalcup, Waldorf, and Burnice.
- Close the connection of Radford Road to East Berry Street.
- Improve Bus Stops along East Berry Street, including bus pull off areas.
- Construct surface treatment to East Berry Street to improve roadway aesthetics.
- · Bury overhead utility lines.
- Add decorative pedestrian crosswalks.
- Install traffic calming devices as warranted.



ADA Sidewalk Ramp

Planning Level Cost Estimate for Berry-Stalcup Urban Village						
Project	POST OF SUIT STORY SERVICE AND THE PROPERTY OF SUIT OF	Design and Administration	Funding Source			
Intersection Improvements at Berry/Stalcup including 400' roadway approaches in all directions.	\$780,000.00	\$130,000.00	Unknown, CIP, Developer Assisted			
Roadway and Intersection Improvements from Waldorf to Loop 820	\$630,000.00	\$120,000.00	Unknown, CIP, Developer Assisted			

Note: Costs of burying overhead utility lines are not included in cost estimate.

Construction Items (Preliminary)

- · One-Course Slurry Seal.
- New Sidewalks and ADA Ramps.
- · New Crosswalks.
- · Minor Curb Repair.
- · Minor Drainage Improvements.
- · Roadway Lighting.
- · Pedestrian Lighting.
- · Landscaping and Irrigation.
- · Minor Signal Modifications.
- Design and Administration fees.





Market Analysis

Purpose of the Market Analysis

The Buxton Company was retained to undertake a market analysis to determine the viability of the Berry/Stalcup Urban Village and its surrounding neighborhood to attract retailers and restaurants. The market analysis study that accompanies this master plan is intended to identify specific retailers and restaurants that are most likely to consider the Berry/Stalcup Urban Village as a potential location. The information from the market analysis was used to develop the concept plan by identifying the types and associated size of retail uses that could be sustainable and meet community retail needs.

The Buxton Company used its economic and demographic analysis program (CommunityID) to analyze the characteristics of the Berry/Stalcup trade area. Designed specifically for use in community economic development CommunityID analyzes data down to the household level and looks at lifestyle, behavior patterns, and buying habits.


Findings

The market analysis findings for the Berry/Stalcup Urban Village are:

- The urban village possesses large numbers of nearby households with strong purchasing habits that appeal to a wide variety of retailers and restaurants.
- The urban village benefits from large traffic counts on East Berry Street and its close proximity to Loop 820.
- Overall, the urban village is well situated to attract a quality mix of desired retailers and restaurants.

Selected Retailers and Restaurants

Buxton examined thousands of retailers and restaurants to determine those with location requirements that best match the buying habits and demographics within the Berry/Stalcup trade area. Initially, hundreds of quality matches surfaced which is a testament to the character of the Berry/Stalcup trade area as an attractive retail location. The initial list was narrowed to approximately 39 targets based on additional research of each retailer and restaurant. Factors used in the additional research included relative match scores, community preference, business strategies and conditions, and proximity to existing retail locations.



Berry/Stalcup Market Analysis Final Report





How to Use The Market Analysis Report

The Buxton market analysis report will be used in conjunction with the master plan to market sites within the Berry/Stalcup Urban Village market to the retail and restaurant firms identified as a good match for the Berry/Stalcup area. The City of Fort Worth, Southeast Fort Worth, Inc., and Berry/Stalcup stakeholders will market the urban village to the retail and restaurant firms identified in the market analysis report.

Local small businesses seeking to fill the area's market demand can also use the market analysis to determine if the Berry/Stalcup Urban Village is an appropriate location for their business. Small businesses that may need financial and technical assistance can use the services offered at the Fort Worth Business Assistance Center (BAC). For a complete list of services offered at the BAC, visit www.fwbac.com.

For additional information on the market analysis results, visit www.fortworthgov.org (navigate to the Urban Village section on the Planning and Development Department's webpage, or call 817-392-8000).

Retailer	Retailer Classification	US Locations
Al's Formal Wear	Bridal/formal wear	395
Applebee's Neighborhood Grill	Accessories, restaurants/bars	1.896
Belk	Department stores	233
Big 5 Sporting Goods	Sporting goods/athletic wear	335
Braum's Ice Cream/Dairy	Candy/ice cream/yogurt	280
Casa Ole Mexican Restaurant	Restaurants/bars	46
Chick-fil-A	Fast Food	1.250
Chuck E Cheese Pizza	Amusement/play centers, restaurants/bars	507
Cinemark Theaters	Movie theaters	399
Conn's Appliances	Electronics, major appliances	58
Country Kitchen Restaurant	Restaurants/bars	145
Dariy Queen	Candy/ice cream/yogurt, coffee bars/juice bars, fast food	5.643
Denny's Restaurant	Fast food, restaurants/bars	1,559
Eye Masters	Optical/eyewear	378
Family Video	DVD rental/sales	472
Famous Footwear	Shoes	970
Fox's Pizza Den	Fast food	265
Godfather's Pizza	Fast food	570
Golden Fried Chicken	Fast food	72
Goody's Family Clothing	Apparel-Children's, men's, women's, shoes	385
Grandy's Country Cookin	Restaurants/bars	80
Hasting's Books Music Video	Book stores, cds/music, dvd rental/sales	154
Hibbett Sporting Goods	Sporting goods/athletic wear	491
Hungry Howie's Pizza & Subs	Fast fod	530
Johnny Carino's	Restaurant/bars	143
Krystal	Fast food	411
Logan's Roadhouse Inc	Restaurants/bars	169
Movie Gallery	DVD rental/sales	4,749
Mr Gatti's Inc	Fast food	149
Ponderosa	Restaurants/bars	800
Shoe Show	Shoes	1,007
Sizzler	Restaurants/bars	270
Southern Maid Donuts	Bakeries/bagels/pretzels	85
Taco John's	Fast food	431
Тасо Мауо	Fast food	93
United Supermarkets	Supermarkets	43
Western Sizzlin Steakhouse	Restaurants/bars	130
Wienerschnitzel	Fast food	353
Wingzone	Restaurants/bars	86







Building Opportunity Analysis

Based on proposed land uses and preferred densities, this analysis depicts the potential amount of retail, residential, commercial, and institutional uses with associated parking. This table indicates the assumptions made related to mix of use, height, and unit size for each new building depicted on the concept plan. The building square footages reflect the actual building footprints shown on the plan, and parking requirements are based roughly on the requirements of the City's development codes.

	Berry/Stalcup																				
	Land Use Typ																				
	Mixed-Use	es																			
	Commercial																				
	or Retail																				
	Residential																				
	Institutional																				
ZONE	Building	Use Key	Estimated Ground Floor SF	lleana	2nd Floor SF	lleane	3rd Floor SE	lleage	4th	lleage	5th Floor SF	Heaga	Total Bldg. SF	Parking Required (spaces) Retail, Comm.	Total Residential Area	No. Units	Area/Unit	Parking Required Res. (spaces) Parking Residential Criteria	Building	Notes	Future Use Key
LONE	A-1	itey	70,500		11001 01	Usuge	11001 01	Cauge	1 1001 01	osage	1 1001 01	osage	70,500	212	Alec	1100.	Aicaoine	0 2/unit	A-1	110.03	Hotes
	A-2		16,800										16,800	50				0 2/unit	A-2		
	A-3		15,700										15,700	47				0 2/unit	A-3		
A	A-4		32,200		32,200	Res.	32,200	Res.					96,600	97	64,400	48	1,342	96 2/unit	A-4		
Totals			135,200		32,200		32,200		0		0		199,600	408	64,400			96			
	B-1		6,500	Res.	6,500	Res.							13,000		13,000	4	3,250	8 2/unit	B-1		
	B-2		6,500	Res.	6,500	Res.							13,000		13,000	4	3,250	8 2/unit	B-2		
	B-3		17,500	Res.	17,500	Res.							35,000		35,000	12	2,917	24 2/unit	B-3		
	B-4		26,500	Comm.	26,500	Res.	26,500	Res.					79,500	80	53,000	80	663	160 2/unit	B-4		
	B-5		17,800	Inst.									17,800	60				n/a	B-5		Proposed Community Center
	B-6		15,700	Res.	15,700	Res.	15,700	Res.					47,100		47,100	24	1,963	48 2/unit	B-6	5	
	B-7		15,700	Res.	15,700	Res.	15,700	Res.				Y .	47,100		47,100	24	1,963	48 2/unit	B-7		1
	B-8		31,000	Comm.	31,000	Res.	31,000	Res.					93,000		62,000	36	1,722	72 2/unit	B-8		
	B-9		12,400	Comm.	12,400	Res.							24,800		12,400	12	1,033	24 2/unit	B-9		
	B-10		17,100	Comm.	17,100	Res.							34,200		17,100	16	1,069	32 2/unit	B-10	2	
В	B-11		8,550	Inst.									8,550			16		n/a	B-11	Existing Church	Continued use as Institutional
Totals			175,250		148,900		88,900		0		0		413,050	140	299,700	228	17,828	424			
	C-1		36,000		36,000		36,000						108,000	108	72,000		_	130 2/unit	C-1		
	C-2		28,000		28,000	_	28,000	Res.					84,000	84	56,000	50	1,120	100 2/unit	C-2		
	C-3		8,500		8,500	Res.							17,000		17,000	15	1,133	30 2/unit	C-3		
	C-4		8,500		8,500	Res.							17,000		17,000	15	1,133	30 2/unit	C-4		
С	C-5		8,000	Comm.									8,000	24				n/a	C-5		
Totals			89,000		81,000		64,000		0		0		234,000	216	162,000	145	4,494	290		<u> </u>	
Village Totals			399.450		262,100		185,100		0		0		846.650	761	526,100	421	23,664	810			



Building Opportunity Analysis Legend





SOUTHEAST CLUSTER URBAN VILLAGES



MEETING NOTES

Public Meeting #1
April 12, 2007
6:00 p.m.
Polytechnic United Methodist Church
1310 Collard Street, Fort Worth

Prepared by: Open Channels Group, LLC and Freese and Nichols, Inc.

CONTACT INFORMATION

Patrina Newton Senior Planner City of Fort Worth 817-392-8068 patrina newton@fortworthgov.org Wendy Shabay Project Manager Freese and Nichols 817-735-7259 wds@freese.com Tonya Veasey Public Involvement Open Channels Group 817-332-0404 openchannelsgroup@sbcglobal.net

Opening Session

The April 12 public meeting is the first of three scheduled meetings for the southeast cluster urban villages. The purpose of the public meetings is to receive clitzens' input on the development of master plans for five urban villages located in southeast Fort Worth. The City of Fort Worth hired a consultant team led by Freese and Nichols, Inc. to develop the master plans for the southeast cluster villages that include: Berry/Riverside, Berry/Stalcup, Near East Side, Oakland Corners, and Polytechnic/Wesleyan, and to engage the community in this process by holding three public meetings.

The meeting was convened by the City of Fort Worth and Freese and Nichols, Inc. Fort Worth Councilmember Kathleen Hicks made opening remarks.

At the April 12 public meeting, the consultant team presented an overview of the five urban villages, along with a timeline of the master planning process. The meeting format included an opening session and separate breakout sessions for the five urban villages. The breakout sessions provided an opportunity to focus on issues unique to each urban village.

The following information was presented. The City of Fort Worth approved twelve urban villages for master plan development, which includes the five southeast cluster villages. The remaining seven villages are located in ether the central or southwest clusters, which are located in other parts of the central city. The City allocated \$50,000 each to twelve urban villages to develop master plans. The master plan process, or Phase One planning, began in March 2007 and is scheduled to end in November 2007 when the plans are scheduled to be presented to the City Council for adoption. In addition, the City allocated \$740,571 each to five villages for the design and construction (Phase Two) of transportation-related improvements that would be determined during the planning phase. The BerryfRiverside and Near East Side villages were approved for design and construction work.

An urban village is an urbanized place with a mix of uses, jobs, public spaces, transportation connections, pedestrian activity, and a sense of place. The City is promoting the development of urban villages by constructing capital improvements to upgrade infrastructure and create high quality public spaces, applying economic incentives to make urban infill projects competitive with suburban development; and applying mixed-use zoning to permit high-density, pedestrian-oriented development consistent with the community's vision.

The urban village master plans will outline strategies to redevelop each village and include transportation and infrastructure improvements, development opportunities, and zoning recommendations. Shabay explained that the purpose of the Phase One planning is to create a master plan that outlines strategies for redevelopment that include: developing a vision for development, identifying potential improvements, and working with community stakeholders in a collaborative effort. The purpose of Phase Two is to design and construct transportation-related improvements with the \$740,571 funds that stakeholders prioritized during the planning phase.

Southeast Cluster Urban Villages	Phase One: Planning	Phase Two: Unspecified Improvements	Total (Maximum)
Near East Side	\$50,000	\$740,471	\$790,571
Berry/Riverside	\$50,000	\$740,571	\$790,571
Oakland Corners	\$50,000	***	\$50,000
Polytechnic/Wesleyan	\$50,000		\$50,000
Berry/Stalcup	\$50,000		\$50,000
Total:	\$250,000	\$1,481,142	\$1,731,142

Page 2 of 11



Breakout Session: Berry/Riverside Facilitator: Wendy Shabay, Freese and Nichols

Question: What improvements would you like to see?

- Signal light at the corner of Riverside and Berry.
- . Getting rid of the motels around Riverside and Berry
- Sycamore Creek channel needs to be cleared; after a heavy rain the creek overflows (Comment made that the Parks and Community Services Department is already working on this problem)
- . Minimize the small convenience and liquor stores which turn into hang out spots for young people
- . Get rid of all the wrecking yards.
- Build a major grocery store.
 Give Berry/Riverside the same renovations as seen on West Rosedale near Forest Park and the Evans &
- Renovate the old Montgomery Ward store like the Montgomery Ward renovations on 7th Street. Preferred uses
 - include: o AMC theater.
 - Nice restaurants
 - Grocery store. Bank.
- Drug store.

Question: What type of character changes would you like to see? • Preserve the Briscoe school's architectural character.

- Add sidewalks and curbs.
- Landscape (remove weeds, illegal dumping of trash).
 There is too much demolition in the district, therefore this area doesn't have a lot of history or architectural character to play off for future development.
- There are too many wrecking yards.
- . Give the district a historic preservation flare.

Question: What about Cobb Park?

- On the eastside, the creek is the problem
- . On the westside, the misuse of the land is the problem
- · Safety is a huge issue.
- · Redirect the channel and add a road which is accessible.
- Land uses around Cobb Park, lack of access and lighting have created a huge safety concern; nobody goes
 there at night and the neighborhood doesn't use it the way they should because of safety.
- · Create a Kids Zone in the park.

Question: If improvements are made to the park would it then be considered an asset?

Question; Would creating Code Blue or neighborhood associations improve the conditions at the park?

Question: What type of transportation improvements would you like to see?

- Railway.
- Glen Garden is the worst street, in need of many repairs.
- Buses are fairly adequate, many people no longer use the buses.
- . Lighting: pedestrian and street (on Berry after you pass I-35W there is no lighting).
- Sidewalks: ADA compliance; pedestrian crosswalks, signal buttons for pedestrians.
 Improvements of the signal light at the intersection of Berry and Riverside to include a better pedestrian crossing.
- . Zoning change for Berry at Mississippi to get rid all of the diesel trucks.

Question: What final comments do you have regarding improvement in this district? • Pressure the city to sale the vacant lots, boarded up houses and buildings.

- Bring the zoning up to compliance.
- Beautification---too much concrete and asphalt.
 Create a motel ordinance---the motels have to go.
- Whatever you do, take your time and do it right and proper, even if that means development is slow to occur.
- Have police do their job.

Page 3 of 11

Southeast Cluster Urban Villages, Public Meeting #1.

- No police storefronts, build a police station.
 Enforce City ordinances, i.e. convenience and liquor stores closing at the proper time.
- Get rid of all the convenience stores and hotels along Berry and Riverside.
- . Get rid of or minimize all the Pawn shops in the district.

Final Comments and summary Create better usage of land.

- Clean up Cobb Park.
- Beautician throughout the district
- Lighting.

Berry/Riverside Breakou	t Session Attendance*		
Name	Organization	Name	Organization
Mary Blakemore	New Improved Hillside NA	Margaret Daniels	New Improved Hillside NA
Deanna Boaz	Sierra Vista	Tom Carter	New Improved Hillside NA
Mary Gray	New Improved Hillside NA	Andre McEwing	Fort Worth Metro Black Chamber
Terry Ottley	Southeast FW Inc.	Kevin D. Beene	Code Compliance
Juna Allen Harris	Morningside NA	Greg & Jessica Scott	Hillside NA
Jesse Kemp	Berry Street TIF	Kathleen Hicks	District 8 Representative
Martha Townsend	A Prep Center of TC	Janice Martin	
Glenn Forbes	Southeast Fort Worth Inc.	Curvie Hawkins	The T
Mohammad Ralman	Food Heaven	Shamaz Chowdhuy	Food Heaven
Jacq Duncan	Planning Commissioner	Patrina Newton	City of Fort Worth
Patricia Bostic	Congressman Burgess	Clifford Martin	Rolling Hills Addition
	and the second s	The state of the s	The second secon

*Based on the sign-in sheet

Page 4 of 11



Breakout Session: Berry/Stalcup Facilitator: Charles Wetzel, Buxton Question: What land uses are not wanted? Adult entertainment. Convenience stores Service stations What about churches? Not an asset in a mixed use development. Nightlife (avoid uses that attract prostitution). Car washes. Anything that creates unsafe environment. · Parks with benches. Blood and plasma donor stations. Theaters. Homelessness shelters "there are enough on the Eastside". More apartments. Gentrification is a major concern. Increased taxes Trailer blocks. "Don't cookie cutter" development. Question: What land uses are wanted? Marketing to people with disposable income. · Funding for home improvements. Crime free community. Name brand restaurants e.g., Chili's, La Madeleine, Panera Bread. Small business development (Floyds, Subway). Minority owned businesses (Buxton can help). Starbucks. Young urban professionals returning to neighborhood. Spas & boutiques. Department stores. Chick-Fil-A. Replica of "Camp Bowie" shops. Create jobs to get people from selling drugs. Wal-Mart. Two-story development. True mixed use is desired and will bring new developers. Final comments and summary 60% of property currently vacant. Transportation a major factor. Landbanking. Purpose is to create culture and an enhanced environment. Healthy eating establishments. . The location of the village boundaries were discussed. Berry/Stalcup Breakout Session Attendance* Organization Torchy White Historic Carver Heights NA Louis Armstrong Historic Carver Heights Jane Mergerson Rollins Development Group Moss RED Group Nell Cass Council Candidate Franklin D. Moss District 5 CFW Plan Commission Dolores Connor Historic Carver Heights Jacq A. Duncan Tammy Pienci *Based on sign-in sheet Page 5 of 11 Southeast Cluster Urban Villages, Public Meeting #1

Breakout Session: Oakland Corners

Question: What improvements would you like to see?

- Intersection safety improvements at East Lancaster and Oakland.
- Extend sidewalks, add curbs and gutters.
- Request for additional street signs to say "Oakland Corners".
- Median irrigations.
- Drainage problems need to be addressed before any improvements can be made. (residents feel it is a waste of money if city does not fix drainage problems before making other improvements). Street improvements (allow property owners to do their own landscaping, some property/business owners would be willing to maintain their landscaping).
- Comment from a resident: TXDOT has to approve infrastructure. State does not allow planting in median. If you invest in median landscaping TXDOT will reimburse 50% of all median improvements. Most residents in this area do not know about this 50% reimbursement information. Irrigation is not a TXDOT requirement. It is only the responsibility of the person who takes care of the trees.

 Rezone area. Comment: Councilwoman has requested help from property owners to rezone the village.
- Problem with automotive and motel business in the area.
- Point of urban village is to encourage a mix of businesses.
- Request for lights to be turned off (statement from one resident only, all others disagree).
- Historical lamppost along with street art for pedestrian sidewalk.
- Buildings closer to the street.
- Safety and encroachment with single family homes is the major concern with the village concept that encourages parking to be located in the rear of a business instead of in the front.
- Incorporate some of the downtown design and style into the standards for this area. What is the future outlook of businesses still in the area.
- Safety for pedestrian in cross walk.
- Suggestion: have a landscape contest for medians, suggest to local business owners, schools and residents to get involved.
- Residents with disabilities: what is being done to improve handicap ramps and accessibility to business.
- · More police stations.
- Address vagrancy while implementing the program.
- Liquor stores and panhandling is a problem.
 Can these meetings start later, e.g. 6:30 or 7:00 p.m.?

Oakland Corr	ners Breakout	Session	Attendance*

Name	Organization	Name	Organization
Harvey Caraway	Central Meadowbrook NA	F. Stenlyn	
Michael Matthews		Gigi Goesling	West Meadowbrook NA
Edward Sakerka	West Meadowbrook NA	Tonya Ferguson	West Meadowbrook NA
Micheal Phipps	West Meadowbrook NA	William Vandergriff	
Jimmy Stanford	Fort Worth PD	Sam Brinegar	Fort Worth PD
Marisa Colin	CFW/TPW	Don Boren	West Meadowbrook NA
Julie Bews	Central Meadowbrook NA	Karen Foley	Herb Health
Logan Swords	Swords Co.	Mary Dellis	West Meadowbrook NA
Louis McBee	West Meadowbrook NA	Ray Mow	
Clarence and Margaret Weimer	CMNA		

*Based on sign-in sheet

Breakout Session: Near East Side

Question: What are your dreams for this community?

- Better traffic flow.
- Sidewalks and crosswalks.
- Better lighting for pedestrians.
- Clean, bright and safe streets within the village and extend to Riverside Drive
- Style not as important as functionality
- Again, lighting, really bright lighting, no pockets of darkness, particularly under I-35W.
- Buffers to control business perimeters
- Signage.
- Create a campus for Presbyterian Night Shelter.
- U.S. Hwy 287 ramp is very dangerous...improvement is needed.
- Funding for building improvements.
- Create a sense of safety is most important.
- Stop the flow of drug traffic and loitering
- Become an art district.
- Add warehouse lofts.
- Add artist studios.
- Add a variety of retail business to include a coffee house, photography studio, performance studio, etc.
- A plan to better accommodate the homeless population and create a safe clean village for the art community.
- A new police station located within the village.
- Benches (or at least some method of controlling loitering and the homeless sleeping on the benches). Be more strategic on design and placement of benches.

- Question: What do you not want in this community?
 Satellite towers removed or at least reconstructed so they are more pleasing to look at.
- . Do not want Kennedy Street closed, but would like to see "no parking signs" put up.

Final comments and summary

- . The plan should consider fencing along the railroad right-of-way. A significant amount of drug activity occurs south of the railroad tracks.
- The stakeholders would like the City to install "No Trespassing" signs on City-owned property.
- The Day Resource Center has outgrown its building and needs to be relocated within the village.

 The Presbyterian Night Shelter would like to consider fencing their facility to create a campus environment.
- · Prioritize safety features on East Lancaster
- Address traffic
- Consider street closures on El Paso, Chambers, Presidio and Cypress.
- Improve lighting.

Near Fastside Breakout Session Attendance*

Name	Organization	Name	Organization
Dennis Pennington	PNS	Bob Gallant	Eastside Marble
Todd James	CEHH	Suzette Watkins	Riverside Kennel
Dennis Mitchell	Code Compliance	Barbara Asbury	Housing Dept.
D.K. Eldridge	Fort Worth PD	D.L. Cram	Fort Worth PD
Lacina Thomas			

Page 7 of 11

Southeast Cluster Urban Villages, Public Meeting #1

Breakout Session: Polytechnic/Wesleyan

Question: What are your dreams for the Polytechnic/Wesleyan Village?

- Cyberspace cafes---there are elementary, middle & high schools, kids want/need to have access to computers.
- . Bring more retail establishments that are attractive to a younger population
- There's an essential need to provide connectivity, particularly to the college students, need restaurants.
- Connectivity was lost a long time ago. Disconnect between residents, college, police department. No connectivity between the school and adjacent neighborhood. We need businesses where people would want to patronize. Currently, residents do not go to the existing convenience stores. Business owners need to improve
- their services... "bring it to the next level, not just a storefront".

 Businesses that were part of the "Poly" area have gone to other areas. Overall improvement to the area is necessary in order for development to occur.
- People are afraid to get out at night.
- There was a time when the Poly strip was more vibrant. This was an incorporated city at one time. Wesleyan [TWU] cannot be expected to take the full load. Business needs to be encouraged. There are not any nearby take out places [restaurants]. The consultant team needs to be aware of who is in the room (African Americans) are not representative of the Poly area. The area is highly populated by Hispanics. The consultant team needs to go out in the community and get their input.
- We all want the same things, stores, restaurants and we should have what other areas have
- Number one priority is to prevent slumlords from coming in and throwing up 900 sq. ft. shacks. More design
 guidelines are needed. Currently, there are no residential guidelines and builders are "setting up all kinds of stuff [Houses] over here".

Question: Was this meeting advertised to the community?

- . This is an issue we need to bring to the forefront
- Open Channels worked with the City and mailed several notices to several neighborhood associations and property owners along with sending email reminders.
- Group doesn't think this meeting was publicized well—advertisement should have been in the Black Voice and/or the LaVida newspapers.
- Everyone in this area doesn't have computers and they are Spanish speaking.
- . Hispanic community---it is hard to reach them because of language barrier. The way to reach them is through churches & schools
- · A Spanish translator is needed at the public meetings.

Questions and comments regarding TWU and crime

- Number one priority for Polytechnic is marketing. TWU is going to have to be involved in what's going on in the neighborhood. TWU representatives stated they want to learn what the community wants.
- The properties on Rosedale across from TWU have been vacant for over 10 years.
- Friends of Wesleyan [TWU] have made an offer and want to buy.
 Group would like to see development such as Mama's Pizza, Cyberspace Café, coffee shops, eateries, and gas
- stations around the university. . Texas Wesleyan says it's not just about the students; but they are also interested in what the community wants
- . We had all those things but students/faculty didn't patronize them.
- . Wesleyan has been around for a long time but has not had the money to invest in land owned by third parties. The vacant Rosedale storefront buildings are having a negative impact on the remaining existing businesses
- TWU representatives gave assurances that they want to be part of the solution and work with the community in identifying retail uses that the community would like to see along with ones that would be sustainable
- . What is the City going to do about the crime in the area? Cars are broken in to everyday, trees stolen. Before
- improvements are made the crime issue would need to be addressed.
- Comment from a police officer in the group:
 Poly is a very safe neighborhood statistically speaking.
 - Crime is down 10%, violent crime is way down, property crime is down—46 in a month.

 A new police station is proposed in the village along Nashville. The additional police force that will be part of
 - the new station will help reduce crime further
 - The police are doing all they can...police presence can only go so far.

Final thoughts and summary

- The Polytechnic/Wesleyan area is stereotyped. Perception has been around for years. Repaint stereotype.
- . We know we need to deal with infrastructure and stereotypes but Wesleyan [TWU] is stereotyped also as the

Page 8 of 11



Public Meeting Notes - April 12, 2007

- . Market the area to quality convenience stores, outlet stores, cleaners, franchise stores, health food store,
- drugstore, etc.
- Cyberspace café.
- Build spec houses. Address sustainability.
- Historic preservation is important.
- Fox & Hound type restaurants.
- Nightlife places (jazz clubs).
- Arts & cultural type places (art galleries).
- A Community/educational center is needed
- Improve overall neighborhood image by holding block parties, celebrations, etc.

Name	Organization	Name	Organization
Gunnar Jones	New World Industries	Sharon Armstrong	Stop6/Polytechnic Association
Faye M Brown	Poly Heights	Paul & Thann Meadows	Burge Harware
Ramon Romero	Plan Commission & El Poly Pyramid	Joann Turner	Home Owner
Cindy Olivera	Sigma Kappa Lambda Service Sorority	LE. Walker	Herzog & Wagner
Jason Gibson	Herzog & Wagner	Christopher Johnson	Herzog & Walker
Debbie Roark	Texas Wesleyan University	Sara Horsfall	Texas Wesleyan
Harold G. Jeffcoat	Texas Wesleyan University	Murtaza Natalwalia	Royal Childrens Home Inc.
Albert Wooldridge	Resident & Business Owner	Edward Kelley	
Claudean Love	Polytechnic CDC	Reba Henry	Resident
Dolores Garza	CFW Economic and Community Dev. Dept.	Eric Fladager	CFW Planning and Dev. Dept.

*Based on sign-in sheet

Page 9 of 11 Southeast Cluster Urban Villages, Public Meeting #1

PUBLIC MEETING #1 CITY OFFICIALS AND CONSULTANT TEAM

City of Fort Worth Elected and Appointed Officials

Kathleen Hicks Jacq A.Duncan Councilmember, District 8 Planning Commissioner

City of Fort Worth Staff

Patrina Newton Eric Fladager Senior Planner Planning Manager Planning and Development Dept. Planning and Development Dept. Senior Planner Homeless Coordinator Planning and Development Dept. Housing Dept. Community Relations Dept. Scott Bellen Otis Thornton Angelica Cruz Jay Chapa Spanish Translator Economic and Community Dev. Dept.
Economic and Community Dev. Dept.
Code Compliance Dept.
Fort Worth Police Dept. Assistant Director Specialist Code Officer Dolores Garza Dennis Mitchell D.K. Eldridge Police Officer D.L. Crim Police Officer Fort Worth Police Dept. Jimmy Stanford Police Sergeant Fort Worth Police Dept. Kelvin Beene Supervisor Code Compliance Dept.

Freese and Nichols Consultant Team

Freese and Nichols, Inc. Urban Design Consultant and Project Manager Principal-in-Charge Urban Design Consultant Wendy Shabay Alfred Vidaurri

Scott Fisher Mark Trance Consultant

Chris Bosco Transportation Planning Consultant

Buxton Company Charles Wetzel

Market Analysis Consultant Chris Briggs Market Analysis Consultant Tim Keith Market Analysis Consultant Philip Davis Market Analysis Consultant

Komatsu Architecture, Inc. Gordon Marchant

Architectural Consultant Eugene Dominguez

Open Chanels Group, LLC

Tonya Veasey Keishi High Public Involvement Consultant Public Involvement Assistant Joyia Simmons Nicole Ashford Public Involvement Assistant Public Involvement Assistant Mary Edward Krystal James Public Involvement Assistant Public Involvement Assistant

Page 10 of 11



Public Meeting Notes - April 12, 2007

PUBLIC MEETING #1 STAKEHOLDER PARTICIPANTS Participants & Organization Barbara Williams Participants & Organization Michael Matthews Mary Blakemore, New Improved Hillside NA Gigi Goesling, West Meadowbrook NA Mary Gray, New Improved Hillside NA Tonya Ferguson West Meadowbrook NA Margaret Daniels, New Improved Hillside NA Clarence & Margaret Tom Carter, New Improved Hillside NA Don Boren, East Fort Worth Business Association Deanna Boaz, Sierra Vista Karen Foley, Herb N Health Kelvin Beene, Code Compliance Julie Bews, Central Meadowbrook NA o Jura Allen Harris, Morningside NA Mary Dellis, West Meadowbrook NA Greg & Jessica Scott Logan Swords, Swords Jesse Kemp, Berry Street TIF Edward Sakerka, West Meadowbrook NA Kathleen Hicks, City of Fort Worth, District 8 Michael Phipps, West Meadowbrook NA Martha Toombs, A Prep Center William Vandergriff Janice Martin Louis McBee, West Meadowbrook NA Clifford Martin, Rolling Hills Addition Gunnar Jones, New World Industries, Inc. Patricia Bostic, Congressman Burgess Office Sharon Armstrong, Stop 6/Poly NA Terry Ottley, Southeast Fort Worth Inc. Faye M. Brown, Poly Heights Glenn Forbes, Southeast Fort Worth Inc. Paul & Thann Meadows, Burge Hardware Curvie Hawkins, The T Claudean Love, Polytechnic CDC Mohannad Ralman, Food Heaven Reba Henry, Resident o Shahmas Chowthuy, Resident JoAnn Turner, Homeowne o Torchy White, Historic Carver Heights NA Cindy Olivera, Sigma Kappa Lambda Louis Armstrone, SEARCH L.E. Walker, Herzog & Wagner Nell Cass, Eastland NA Jason Gabson, Herzog & Wagner o Tammy Pierce, Council Candidate, District 5 Christopher Johnson, Herzog & Walker o Franklin Moss, Moss Red Group Albert Woolridge, Resident & Business Owner o Jason Jones, Rollins Development Group Edward Kelley Jane Mergerson, Historical Carver Heights NA Harold Jeffcoat, Texas Wesleyan University o Dennis Pennington, PNS Debbie Roark, Texas Wesleyan University Todd James, CEHH Murtaza Natalwalla, Royal Children's Home Suzette Walkins, Riverside Kennel o Sarah Horsfall, Texas Wesleyan University Harvey Caraway, Central Meadowbrook NA Page 11 of 11 Southeast Cluster Urban Villages, Public Meeting #1.



Public Meeting Notes - July 19, 2007

SOUTHEAST CLUSTER URBAN VILLAGES



MEETING NOTES

Public Meeting #2 July 19, 2007 6:30 p.m. Dunbar High School 5700 Ramey Avenue

Prepared by: Open Channels Group, LLC and Freese and Nichols, Inc.

CONTACT INFORMATION

Patrina Newton Senior Planner City of Fort Worth 817-392-8068 patrina.newton@fortworthgov.org Wendy Shabay Project Manager Freese and Nichols 817-735-7259 wds@freese.com Tonya Veasey Public Involvement Open Channels Group 817-332-0404 openchannelsgroup@sbcglobal.net

Opening Session

The July 19 public meeting was the second of three public meetings or workshops for the southeast cluster urban villages. At the July 19 public meeting, the consultant team presented their findings and preliminary recommendations for the five urban villages.

The meeting opened with welcome and other remarks by City Councilmembers Frank Moss, District 5, and Kathleen Hicks, District 8. Following the opening remarks, Wendy Shabay of Freese and Nichols provided an overview of the City's Urban Village Development program and the master plan development process.

The opening session closed with no questions from attendees. Attendees were directed to the five breakout sessions to discuss the existing conditions, consultant analysis and findings, transportation issues, development opportunities, and preliminary recommendations for each traban village.

Page 2 of 10



Public Meeting Notes - July 19, 2007

Breakout Session: Berry/Riverside Facilitator: Wendy Shabay, Freese & Nichols

Current Conditions
Current progress; Neighborhood Empowerment Zone (NEZ) and a Tax Increment Financing (TIF) District designations. The TIF will fund public infrastructure improvements along the East Berry Street corridor including water, sewer, drainage, roads, and sidewalks associated with mixed-use development. Also, the Sierra Vista residential development includes 232 singlefamily affordable homes built by History Maker Homes.

Transportation Issues

- Too many light poles.
- Overgrowth on Sycamore Creek Bridge.
 Question: What is being recommended in Phase One?
- Answer: Streetscape improvement on Berry Street. Streetscaping should reflect the character of the neighborhood.
- Question: Is there sufficient space near businesses for streetscaping?
- The consultants have secured preliminary cost estimates which indicate enough funds to possibly fund new pedestrian lighting, new sidewalk, and a gateway at the bridge, and improvements to the Berry/Riverside intersection.
- Create streetscape improvements that are highly visible and inspirational. It is better to do a smaller section of the road and do it right, than extend improvements with little or no visual impact.
- Sidewalks are needed for pedestrian safety.
- Question: Can money be leveraged with other dollars?

 Answer: Yes, but there is a timeframe for using the TxDOT Phase One and Phase Two funds. The TIF and The T also have dollars which could be used to fund additional improvements.
- · Question: What are the priorities?
- Answer: Pedestrian lighting, street lighting, sidewalks, intersection crosswalks. The intersection at Berry and Riverside is a high priority.

 • Question: What locations are being considered for the bus transfer center?
- Answer: Riverside at Glen Garden (SE corner) or Riverside at Berry (any of the 4 corners) or on the west side of Riverside near the Sierra Vista housing development. Operational safety is a concern with a transfer center being located at an intersection
- Recommended transportation improvements

 Railwaybike trail.
- Sidewalks.
- Streetscaping. Defined crosswalks.
- Gateways,
 Intersection improvement.

Name	Organization	Name	Organization
Carl Pointer	United Neighborhood Assoc. of South FW	Cleveland Harris	Morningside N.A.
Deanna Boaz	Sierra Vista Development	Sarah Hernandez	City of Fort Worth
Tamela Thornton	Smith Cypress	Andre McEwing	Greater FW Metro Black Chamber
Terry Ottley	Southeast Fort Worth, Inc.	James Brooks	-
Erik With	Congressman Burgess' Office	Tammy Piene	The Political Advisor

*Based on the break-out session sign-in sheet

Page 3 of 10 Southeast Cluster Urban Villages, Public Meeting #2

Breakout Session: Berry/Stalcup Facilitators: Charles Wetzel, Buxton, and Mark Trance, Freese & Nichols

- General Questions/Comments

 Would like the traffic improvements to extend to Village Creek.
- . Would like to see a Dairy Queen or Starbucks in the area.
- Wildcat Branch Creek would be a beautiful place to have a riverwalk or park. Creek clean-up is needed.
- Question: What is the plan for the vacant lots? Will owners have tax incentives to get land up to par?

 Answer: There will be recommendations for development. The Stop Six NEZ includes incentives for redevelopment.
- . Question: Is there an opportunity to extend the village boundary to Village Creek? Answer: The primary area for the village is the land surrounding the Berry/ Stalcup intersection. Attendees discussed this issue at length.
- Question: Is it possible to get a park?
- Answer: It is proposed to be part of the plan.

 Future development should also consider any programs planned by the neighborhood association.

Development Opportunities

- The market analysis and trade area methodology was presented.
- . When thinking about a Starbucks, don't forget teachers and other business people who come into the area. We want to encourage them to spend money.
- Suggested themes: Wildcat Village, Historic Stop Six theme.
 List of desired retail: Residents would like more sit down restaurants, more food choices and less fast food restaurants. The following are some of the desired restaurants and retail: Chick-Fil-A, IHop, Luby's, Furr's, McDonald's, Wendy's, Cheddars, Golden Corral, Black Eyed Pea, Captain D's, southern cuisine, Cici's Pizza, Barbeque, coffee place, apparel store. Entertainment: movies, bowling, family-oriented, Blockbuster, Jazz place. Provide franchise opportunities for local small business owners.

Name	Organization	Name	Organization
Paula Washington		Charma Reyndt	
Christine Panagopoulos	City of Fort Worth	Linda Morrow	S. Edgewood NA
Fran Bowman	ATLC	Donald Cager	City of Fort Worth
Johnnie & Zella Jayer		Ms. Alma Allen	-
Mrs. Doris Johnson	1.	Rosie William	Stop Six Sunrise Edition NA
Regina J. Blair	Stop Six Sunrise Edition NA	Regina Duncan	Stop Six Sunrise Edition NA
Nell Cass	Eastland NA	Aaron & Amatullah Waaird	
Rebecca Thompson	1.	James Whitted	
Eric Fladager	City of Fort Worth	LaTreace Myles	Jim Austin Company
Jacq A. Duncan	Fort Worth Plan Commission	Joyce Simmons	Diamon Miller Place, Inc.
Based on the break-out s	ession sign-in sheet	100010000000000000000000000000000000000	

Page 4 of 10



Public Meeting Notes - July 19, 2007

Breakout Session: Near Fast Side

Facilitators: Chris Bosco, Freese & Nichols, and Alfred Vidaurri, Freese & Nichols

Current Conditions

- The urban village was rezoned to MU-2 a few years ago.
- Challenges: Parking on the streets, need crosswalks, traffic safety, proposed bike trails.
- Street and gateway improvements are needed.

- Transportation Issues

 Improvements to E. Lancaster
- Traffic control
- Better lighting.
- Use of median design to direct pedestrian traffic.
- Two-lane traffic. TxDOT approval needed for street changes
- Additional lighting, landscaping, sidewalk improvements.
- Additional lighting especially on side streets, sidewalk improvements

Recommended Improvements

- Streetscape priorities along E. Lancaster corridor.

 Alley spaces could be used for retail (long range possibilities).
- Gateways need to define the area.
- Question: What are the priorities for the Phase Two funds?
- Parking is important.
- Making the area appealing for people coming in from the outside.

Near East Side Breakout Session Attendance*

Organization	
Near East Side NA	
City of Fort Worth	
1.	
	Near East Side NA

Page 5 of 10 Southeast Cluster Urban Villages, Public Meeting #2

Breakout Session: Oakland Corners Facilitator: Scott Fisher, Freese & Nichols

General Questions/Comments

- Question: What is a mixed-use zone?

 Answer: A combination of residential, commercial, institutional, and light industrial that provides a range of goods and services near a neighborhood. People can get all their needs in their environment. Environmentally friendly, less traffic
- because everything is close-by, and jobs created for residents.

 The bus transfer station supports the area by bringing shoppers to E. Lancaster
- Question: Is it true that bike lanes are planned on Ayers, Sargent, and Rand?

 Answer: Freese & Nichols will check the City's bike master plan to verify. Comment: Oakland is too busy for a bike lane.
- Try to create safe sidewalks on E. Lancaster, Sargent, Oakland, and Rand.
- TxDOT discourages planting large shade trees on state highways for safety reasons.
- Some attendees expressed a desire for an overhead crosswalk at Oakland.
- Question: Is there a height restriction on landscaping in the median?
- Answer: Drip irrigation is the big factor for TxDOT.
- Question: Are there any written rules regarding structures on medians in other areas and districts? Answer: Freese & Nichols will verify with the City but based on previous discussions TxDOT does not want to build any structures in the median. They prefer landscaping.
- Residents feel that concrete medians do not look as good.
- There are still drainage improvements that need to be done.
 Adding bus shelters, pedestrian lighting and adding landscaping is preferred.
- Question: Where is the best location for a gateway that would announce entrance to the urban village? Would it be Rand
- Street and E. Lancaster or Sargent Street and Lancaster? Response: Ayers and Lancaster. Intersection improvements are needed at Oakland and E. Lancaster.
- Question: Where does the public art display corridor stand?
- Answer: Public art is proposed for Sargent Street. No new updated information is known at this time. Approximately \$55,000 exists for public art in that area.
- · Residents feel that area is not safe.
- A HUD Economic Development Initiative grant of \$198,000 has been allocated to redevelop a retail business.
- Question: Could a percentage of the zoning be residential? Answer: Mixed-use incorporates residential
- Residents feel there are too many business signs on E. Lancaster and Oakland, they would prefer a combined sign for all
- Question: When does the City plan to start implementing the recommended improvements?
 Answer: In September [schedule updated to December 4] the master plan(s) will be presented to the City Council for adoption. The City will work on implementing the recommendations in partnership with other organizations and based on availability of funds.

Transportation Issues

- Need sidewalk improvements, traffic signal and intersection improvement, address drainage problems, crosswalk improvements, ADA compliance.
- No brick in the streets like Camp Bowie.
- Create designed crosswalk.
- Residents would like the numerous curb cuts to be addressed.
- Implement crosswalks and landscaping to discourage crossing in the middle of the block.
- New development in the area should support the urban village.
- Residents would like a grocery store and Starbucks. A lot of positive feedback was received from attendees.

Name	Organization	Name	Organization
Randy & Mary Dellis	West Meadowbrook NA	Dan Haase	-
Tonya Ferguson	West Meadowbrook NA	Dolores Roberts	Central Meadowbrook NA
Harvey Robert	Central Meadowbrook NA	Don Boren	West Meadowbrook NA
Wanda Conlin	West Meadowbrook NA	Louis McBee	EHAA
David Edmonds	Tarrant County College	Hugh Brooks	Think Green Builders
Kay Brooks	Think Green Builders	Mike Phipps	WMNA/Eastside Sector Alliance
Lori Thompson	Firehouse Gallery/WMNA	Edward Sakeko	West Meadowbrook NA

*Based on the break-out session sign-in sheet

Page 6 of 10 Southeast Cluster Urban Villages, Public Meeting #2



Public Meeting Notes - July 19, 2007

Breakout Session: Polytechnic/Wesleyan Facilitators: Gordon Marchant, Komatsu, and Chris Briggs, Buxton

General Questions/Comments

- The village boundary was extended to the Nashville area.
- The initial Polytechnic/Wesleyan village was rezoned to MU-1; some parcels along the newly added area along Nashville are also zoned MU-1 and MU-1 is recommended for the entire expanded area.
- As gleaned from the first public meeting responses and discussions, residents and users want to see more retail
- Texas Wesleyan University (TWU) is perceived as an economic engine for the village.
- A mixed-use district is a combination of residential and commercial in order to create a desirable mix of uses in a more
 - MU-1 Low intensity
- MU-2 High intensity.
- Discussion of arterials:
- Rosedale primary arterial (vehicular); mostly perceived as the main roadway for ingress and egress. Vickery has role of secondary east/west route.
- Collard has role of secondary arterial.
- Introduce a gateway at both Rosedale and Vickery at Beach Street.
- Place signs (gateways) along U.S. Hwy. 287.

 Question: Will notification of these meetings be improved? Did not hear about the meeting (many others indicated that they had heard about it from several sources)

Answer: The City, Freese & Nichols, and Open Channels will continue to seek ways to improve the meeting notification.

- <u>Transportation Issues</u>

 Gordon Marchant stated the recommended transportation improvements center on pedestrian-oriented improvements that include
 - Landscaping
 - Signal upgrades with pedestrian usage. Parkway widening.
- ADA compliance with ramps, etc . There were questions about the status of TWU's development plans and when those plans would be presented to the neighborhood. The consultants are aware that TWU is developing their expansion plans but are not privy to any updated information to report.

Development Opportunities

- The historic structures are recommended to be preserved and reused for neighborhood serving retail and commercial uses.
- Question: Have you looked at streetscapes in terms of safety?
 Answer: Street safety has been examined and the recommended sidewalk width would improve pedestrian safety.

Market Analysis: Chris Briggs presented information on the market analysis.

- Buxton uses psychographic analysis to find the right retailer for an area. Psychographic analysis: sixty-six categories for every household are grouped together to build a profile to determine the trade area.

 Question: Is Buxton providing a market analysis for all urban villages? Answer: Buxton is providing market analysis for
- only the Berry/Stalcup and Polytechnic/Wesleyan villages.

 Question: How does the analysis overlap from one village to another and would this be detrimental for
- Polytechnic/Wesleyan?
- Answer: There will be some overlap with the Berry/Stalcup village Question: How does the analysis dovetail with the objectives for the Polytechnic/Wesleyan village?
- Answer: The analysis takes into account the type of village that the MU-1 and current urban village concept seeks to achieve. The goal is to analyze the overall demographics of the neighborhood, taking into account incomes and buying patterns. This information will be used to market to retailers that currently do not exist in the neighborhood and ones that a
- Buxton will identify retailers that have consistently made location decisions to areas similar to the Polytechnic/Wesleyan
- The analysis indicates there is an opportunity for grocers. The issue is finding retailers that are a right fit for the area.
- Question: Regarding retailers that are already in the area, will they be forced out? Answer: No Question: Explain the marketing of the village.
- Answer: Buxton in partnership with village stakeholders would educate prospective retailers about the attributes of this village and the potential market. Retailers look to this kind of marketing analysis to help them make location decisions.
- · Question: What happened to the retailers that were previously in the neighborhood?

Page 7 of 10 Southeast Cluster Urban Villages, Public Meeting #2

Answer: Some relocated and some discontinued their business due in part to past consumer trends that favored shopping at regional malls. However, current trends indicate consumers are shopping at neighborhood-scale retailers to find goods

- Question: Why not seek to get a mall in the area? There are parcels of land available that could support this. Answer The current trend is toward the neighborhood scale approach.
- Comments: TWU is a small school with less than 2,000 students most of whom commute. Less than 500 students live on campus. The students and faculty don't live in the area so they really don't care. Students and faculty may not need housing but they do need food and other services. More retailers are needed to serve the needs of both TWU and the neighborhood
- At the next meeting Buxton will provide a list of retailers determined to be a good fit for the neighborhood.
- Question: Have you made a survey of the people living in this area? Answer: Yes, we have this information.

Polytechnic/Weslevan Breakout Session Attendance* Name Peter Lyden Robert McKenzie-Smith Organization Organization Greg Fox Donna Croft Rosedale Land Holding Star-Telegram AC Tire company The Palladium Group Richard Colonel Leo Rios Kenneth D. Sanders Carolyn Tennison Katrina Keyes K Strategies Group Joyce Simmons Diamond Miller-Place Inc. Eugene Dominguez Don Simpson Komatsu Bernard Walker Tammy Guerrero Trinidad Jimenez Cindy O. PK Joppey Polytechnic C
*Based on the break-out session sign-in sheet Polytechnic CDC

Page 8 of 10 Southeast Cluster Urban Villages, Public Meeting #2



Public Meeting Notes - July 19, 2007

PUBLIC MEETING #2 CITY OFFICIALS AND CONSULTANT TEAM

City of Fort Worth Elected and Appointed Officials

Frank Moss Councilmember, District 5 Kathleen Hicks Councilmember, District 8 Planning Commissioner Jacq Duncan

City of Fort Worth Staff

Patrina Newton Senior Planner Planning Manager Planning and Development Dept. Planning and Development Dept. Eric Fladager Scott Bellen Senior Planner Planning and Development Dept. Otis Thornton Homeless Coordinator Housing Dept. Community Relations Dept. Code Compliance Dept. Angelica Cruz Kelvin Beene Spanish Translator Supervisor Bryan Sudan Police Dept.

Transportation Planning Consultant

Freese and Nichols Consultant Team

Freese and Nichols, Inc. Wendy Shabay Alfred Vidaurri Urban Design Consultant and Project Manager Principal-in-Charge Urban Design Consultant Mark Trance Consultant

Buxton Company

Chris Bosco

Market Analysis Consultant Market Analysis Consultant Charles Wetzel Chris Briggs Tim Keith Market Analysis Consultant Philip Davis Market Analysis Consultant

Komatsu Architecture, Inc.

Gordon Marchant Eugene Dominguez Architecture Consultant Architecture Consultant

<u>Open Chanels Group, LLC</u> Tonya Veasey Keishi High Public Involvement Consultant Public Involvement Assistant Joyia Simmons Nicole Ashford Public Involvement Assistant Public Involvement Assistant Mary Edward Public Involvement Assistant Krystal James Public Involvement Assistant

Page 9 of 10 Southeast Cluster Urban Villages, Public Meeting #2

PUBLIC MEETING #2 STAKEHOLDER PARTICIPANTS

Participants & Organization

- Kimberly Clark, THSTEP
- Bernard Walker, Quorum Commercial
- Don Boren, East Fort Worth Business Assoc.
- Wanda Conlin, East Fort Worth Business Assoc. Aaron & Amatullah Waajrd
- Camille (last name illegible), Fort Worth ISD Robert & Dolores Harvey, Central Meadowbrook, NA
- Louis McBee, Eastern Hills Home Owner Assoc.
- Regina Duncan, Stop Six Sunrise Edition, Inc., NA
- Flora Brewer, Near East Side NA
- Sandy Joyce, LaVida News
- Willette Hall, GCG Advertising
- Kenneth Sanders
- o Joyce Simmons, Diamond Miller Place
- o Les Ross
- Katrina Keyes, K Strategies
- LaTreace Myles, Jim Austin Company
- Randy Dellis, West Meadowbrook NA Mary Dellis, West Meadowbrook NA
- Peter Lyden, Main Street Land Polytechnic
- o Tonya Ferguson, West Meadowbrook NA
- James Brooks, Lockheed Martin
- David Edwards, Tarrant County College
- Theron Bowman, Greater Mt. Tabor Church
- Greg Fox, Star-Telegram
- Robert McKenzie-Smith, The Palladium Group
- Donald Cager, City of Fort Worth, Housing Dept.
- Charlotte (last name illegible)
- Rebecca Thompson
- Doris Johnson

Page 10 of 10

Participants & Organization O Sarah Hernandez, City of Fort Worth

- Fran Bonner, ATLC Corp.
- Ron & Jessica Cheek, Near East Side NA
- Alejandra Ttz, Iglesia San Miguel
- Donna Croft, Actire Co.
- Deanna Boaz, Sierra Vista Terry Ottley, Southeast Fort Worth, Inc.
- Jim Austin, Austin Co.
- Carl Pointer, United NA of South FW
- Paula Washington
- Don Simpson, Poly
- Carolyn Tennison, Police District 6 Neighborhood Group
- Melinda Hamilton
- Lori Thomson, Firehouse Gallery
- Tamela Thornton, Smith Cypress Zella & Johnson Taylor, Sunrise
- Kay Brooks. Think Green Homes
- Hugh Brooks, Think Green Homes Meadowbrook
- Edward Sakeko, West Meadowbrook NA
- Michael Phipps. Eastside Sector Association/WMNA
- Dan Haase
- Nell Cass, Eastland NA
- Christine Panagopoulos, City of Fort Worth
- Curvie Hawkins, The T Tammy Guerrero
- Trinidad Jimenz
- Andre McEwing, Greater Fort Worth Metropolitan Black Chamber
- PK Joppey, PCDC
- Linda Morrow, South Edgewood NA



SOUTHEAST CLUSTER URBAN VILLAGES



MEETING NOTES

Public Meeting #3
September 27, 2007
6:30 p.m.
Morningside Middle School
2751 Mississippi Avenue, Fort Worth

Prepared by: Open Channels Group, LLC and Freese and Nichols, Inc.

CONTACT INFORMATION

Patrina Newton Senior Planner City of Fort Worth 817-392-8068 patrina.newton@fortworthgov.org Wendy Shabay Project Manager Freese and Nichols 817-735-7259 wds@freese.com Tonya Veasey Public Involvement Open Channels Group 817-332-0404 openchannelsgroup@sbcglobal.net

04/08/2008

Opening Session

The September 27 public meeting was the third and final public meeting for the southeast cluster urban village planning process.

Following opening remarks by District 8 Councilmember Kathleen Hicks, Wendy Shabay of Freese and Nichols provided an overview of the CRy's Urban Village Development Program and explained the process the consultant team used to develop the final recommendations. That process included: 1) mobilization, 2) data gashering, 3) analysis, 4) review, and 5) recommendations. In addition, information on the market analysis for the Berry/Stalcup and Polytechnic/Wesleyan urban villages were presented.

Feedback received from stakeholders at the two previous public meetings was used to develop the final recommendations presented at the September 27 meeting.

The opening session closed with no questions from attendees. Attendees were directed to the five breakout sessions to discuss the recommendations for each urban village.

Page 2 of 13



Breakout Session: Berry/Riverside Facilitator: Wendy Shabay, Freese and Nichols

Existing Conditions
The current zoning, land use, and the primary and secondary transportation circulation patterns were presented.

The current zoning in the village permits heavy industrial uses which are not compatible with the desired neighborhood retail and commercial uses for the village. A couple of questions were asked about the zoning: 1) availability of the zoning district information and 2) whether the proposed rezoning to MU-1 would increase property values. Attendees were informed that the zoning ordinance is available to the public and can be viewed on the City's website and that rezoning does not necessarily increase the value of property.

The current land uses include vacant and dilapidated former retail uses.

The major circulation pattern is primarily along Berry Street and Riverside Drive. Secondary circulation is primarily along Glenn Garden and includes Yuma in the Sierra Vista housing development and a couple of streets south of

Recommended Street, Gateway, and Open Space Improvements

New sidewalks and streetscape improvements (predestina street lights, banner poles, and monument signs) are recommended along the primary and secondary streets that include Berry, Riverside, and Glen Garden. A new trail is recommended in the open space area along the eastern village boundary. These improvements will encourage pedestrian activity by increasing safety with wider sidewalks and installing streetscape improvements that would make the pedestrian experience more comfortable and appealing. District identity will be achieved with banner poles, monument signs, and other street signage.

Intersection improvements are recommended for the intersection at Berry and Riverside and gateway features recommended at the east and west terminus of the village along Berry at Sycamore Creek and the Union Pacific rail line. Access management was recommended for the Berry and Riverside intersection on the northwest corner lot with the gas station as a way to improve roadway and pedestrian safety, reduce traffic congestion, and free land that is now used for a driveway for landscaping and streetscaping.

For the Phase Two funds (\$740,571), stakeholders prioritized Berry Street from Yuma Street to Sycamore Creek as the location to spend the funds, and approved the following streetscape items

- New traffic signal.
- New 5" sidewalks New ADA ramps.
- Decorative crosswalks
- New bridge handrail.
- New roadway street lights. New pedestrian lights.
- New trees with an irrigation system

<u>Development Opportunities</u>

The real estate within the village was evaluated to determine which parcels were suited for redevelopment and to develop the urban village concept plan. Most of the parcels were determined to be redevelopable for neighborhood retail and commercial uses, along with open space on the eastern boundary of the village. Under the proposed concept plan, new buildings are recommended to be oriented to the street with minimal building setbacks. Parking is recommended to be located behind buildings and small open space areas are proposed in the larger parking lots in order to break-up large surface parking areas with landscaping, shade trees, and other features that enhance the

The recommended open space along the village's eastern boundary would include trails that would connect to Cobb Park and the Trinity Trails network.

Below are some of the questions and comments from attendees:

- . Question: Will all the hotels in the area have to close? Answer: No. if the rezoning is approved the existing businesses are grandfathered in but new businesses that are not permitted under mixed-use zoning would not be able to be built
- · Comment: The recent new developments are not using quality building material.

Page 3 of 13

Southeast Cluster Urban Villages, Public Meeting #3

- . Question: What are the plans for retail development? Answer: Deanna Boaz, a representative from the Mallick Company stated that there has been a lot interest from retailers to locate to the Berry/Riverside area; however, no deals have been finalized. Over the next few months, the old Montgomery Ward and Towne Plaza buildings are scheduled to be torn down.
- Question: Will tax abatements be available for this area? Answer: Yes.
- Comment: Ensure compatibility between new projects that will be part of Mallick's redevelopment and the Fort Worth Transportation Authority's proposed bus transfer center.

The breakout closed with stakeholders in agreement on the recommendations. The attendees appeared excited about the proposed plan.

Name	Organization	Name	Organization
Erma Johnson Hadley	International House of Stars	Cleveland Harris	Morningside
Martha (last name not legible)	A Prep Center	Bernard Walker	Quorum Commercial
Deanna Boaz	Mallick Company (Sierra Vista Dev.)	Johanna McCully-Bonner	Bonner Real Estate Agency
Unknown (name not legible)	Mt. Rose Baptist Church	Andre McEwing	Fort Worth Metropolitan Black Chamber of Commerce
Helen J. Clemmis		Erma Bonner-Platter	Realtor
Lenda Hicks		Ron Abram	Calvin Littlejohn Photo
Terry Ottley	Southeast Fort Worth, Inc.	Curvie Hawkins	The T
Larry Hemphill	Acura Properties, LLC	Glenn S. Forbes	Southeast Fort Worth, Inc. & JPM Chase
Larry Johnson	Hillside NA		

*Based on the break-out sign-in sheet.

Page 4 of 13



Breakout Session: Berry/Stalcup Facilitators: Shad Comeaux, Freese and Nichols and Charles Wetzel, Buxton

Existing Conditions

The current zoning and land use in the village was presented.

The current zoning includes a variety of zoning districts including duplex, single-family, neighborhood commercial, and industrial. This zoning would not allow for the desired mixed-use developments and is recommended to be changed to a low intensity mixed-use (MU-1) district for all properties except the freeway frontage properties which will be analyzed for high intensity mixed-use (MU-2). MU-1 would allow for a variety of residential and retail/commercial uses. The MU-2 would allow the same uses, with higher residential density, and include selected

The current land use includes vacant gas stations along the eastern area of the village, vacant land, strip shopping

<u>Urban Village Boundary</u>
The recommendation to extend the village boundary to include the northeast parcel (current commercial use) that is adjacent to Loop 820 was accepted by attendees. The issue of extending the village westward to Village Creek was discussed. Wetzel emphasized the importance of a focused effort on the area between Loop 820 and Stalcup in order to achieve a visual impact when improvements are made. Also, it was pointed out that property owners located outside the recommended village boundary could pursue mixed-use zoning without being located in the village. Mixed-use zoning would allow for higher density and mixed-use projects.

A representative from the Greater Mt. Tabor Church, which is located at Village Creek, appeared to understand the importance of a smaller village boundary and stated the church's proposed development would like to be thematically similar to what occurs in the urban village

Recommended Street, Gateway, and Open Space Improvements

New sidewalks and streetscape improvements are recommended along Berry Street and the streets that intersect Berry. New crosswalks, improved signal lights and other features are recommended for the Berry/Stalcup intersection. Gateways are recommended for the east and west terminus of the village. An open space area that includes a new trail is recommended along the northern boundary of the village at Wildcat Branch creek. In addition, a part/plaza is recommended along the creek. These improvements along with bus stop improvements (signage, shelter, pull-through drop-off/pick-up lanes) would increase safety for pedestrians. District identify would be achieved with monument signs, banner poles, public art and signage, history features in the creek park/plaza that highlight the history of the Stop Six area.

The following question and comment was made: Will sidewalk improvements be made west of the urban village? Currently, there are no sidewalks in front of houses that are located further west to Minyards at Miller Avenue. Answer/Response. The master plan recommends sidewalk improvements only within the village boundary. Sidewalks can be extended further west in the future. Once the village develops, improvements along with retail opportunities could be sought for properties that are located west of the village. The comments received now about opportunities could be sought for properties that are accused west or the village. In comments received now about other suitable locations will be helpful in determining appropriate locations for future developments outside the Berry/Stakup village. Attendees were encouraged to be involved in the upcoming 2008 bond program and to consult with their Councilmember on the infrastructure (sidewalks, etc.) that is needed in their community. Also, each bond project will include a small percentage of funds for public art which could be used to develop art about the historic

The real estate within the village was evaluated to determine which parcels were suited for redevelopment and to develop the village concept plan. Most of the parcels were recommended to be redeveloped to neighborhood serving retail and commercial uses, along with open space along Wildcat Branch creek.

The major features of the concept plan were presented and include a pedestrian and hike/bike trail along Wildcat Branch Creek, mixed-use and commercial development fronting Berry Street with minimal building setbacks, commercial uses located on the freeway-adjacent parcels, and the preservation of key institutional uses (e.g., churches). The proposed square footage for the retail and commercial uses were based in part on the market analysis results (see below).

Below are some of the questions and comments from attendees

Page 5 of 13

Southeast Cluster Urban Villages, Public Meeting #3

- Comment: The nearby duplexes are in bad shape and they are being used to sell drugs.

 Response: Councilmember Moss is aware of this situation. As the urban village develops the improvements will trickle outward and positively impact surrounding land uses which could result in undesirable land uses like the duplexes being squeezed out.
- Comment: The businesses that are located in the Berry Street strip shopping center are a problem (poor service, etc.). Please recommend changing the current owners.

 Response: An effective way to address this issue is to work with the property owners if the business owner is a tenant. The property owner can exert pressure on the business to correct problems. However, if the business owner is also the property owner, it is more difficult to resolve issues.

 Question: Would the recommended open space area (pedestrian, hike and bike trail) extend to I-820?
- Answer: Yes, to Radford Road. A buffer is recommended between the creek and future development.
- Question: If the recommended zoning designation is MU-1, could MU-2 also be designated?

 Answer: Yes. MU-2 includes all uses under MU-1 plus light industrial and is recommended for the freeway

The results of the market analysis study indicated the following retailers were the best matches for the Berry/Stalcup village and its surrounding neighborhood

Al's Formal Wear	Eye Masters	Movie Gallery
Applebee's Neighborhood Grill	Family Video	Mr. Gatti's Inc
Belk	Famous Footwear	Ponderosa
Big 5 Sporting Goods	Fox's Pizza Den	Shoe Show
Braum's Ice Cream/Dairy	Godfather's Pizza	Sizzler
Casa Ole Mexican Restaurant	Golden Fried Chicken	Southern Maid Donuts
Chick-fil-A	Goody's Family Clothing	Taco Johns
Chuck E Cheese Pizza	Grandy's Country Cookin	Taco Mayo
Cinemark Theaters	Hasting's Book Music Video	United Supermarkets
Conns Appliances	Hibbett Sporting Goods	Western Sizzlin Steakhouse
Country Kitchen Restaurant	Hungry Howie's Pizza & Subs	Wienerschnitzel
Dairy Queen	Krystal	Wingzone
Denny's Restaurant	Logan's Roadhouse	

Attendees had the following questions and comments about the market analysis.

- Question: What will happen on upper level buildings?
- Answer: This will be worked out in the future [during a development's feasibility analysis]. Comments: Consultant: Stakeholder input will be sought to help prioritize which retailers to target. The market analysis and retail match information will be available for public view on the City's website, www.fortworthgov.org. Drugstores and Gas stations did not surface as good matches for this community due to the lack of demand. Attendees: One attendee heard that a Starbucks is seeking to locate to the community. Another expressed the need for business diversity (not just restaurants) in order to achieve a mixed-use village.
- · Question: Who was the best retail match? Answer: All the retailers identified are considered good matches. There's a demand for sit-down restaurants, entertainment uses and fashion retailers.

Attendees were informed that the draft plans are scheduled to be presented to the City Council in November [schedule updated to December 4]. The session went well. Attendees seemed excited and ready to move forward on the village recommendations

Name	Organization	Name	Organization
Linda Morrow	South Edgewood NA	Nell Cass	Eastland NA
Theron Bowman	Greater Mt. Tabor Church	Barbara Asbruy	City's Housing Dept.
Chris Salone		Amparo Escamillo	South Polytechnic
Patrina Newton	City's Planning and Development Dept		

*Based on the break-out session sign-in sheet



Breakout Session: Near East Side

Facilitators: Chris Bosco and Alfred Vidaurri, Freese and Nichols

Existing Conditions
The current zoning and land use were presented.

The current zoning in the village is MU-2 and Planned Development (PD). The parcels zoned PD are associated with the homeless shelters operated by the Presbyterian Night Shelter and the Union Gospel Mission. The land use in the area is primarily social service organizations including homeless shelters, a warehouse loft apartment, and

Recommended Street Improvements and Gateways

New sidewalks and streetscape improvements (street and pedestrian lights, larger parkways, banner poles, etc.) are recommended along E. Lancaster and Presidio and the streets that intersect E. Lancaster from the south. These improvements would enhance pedestrian safety and improve the visual appearance of E. Lancaster. Also, additional crosswalks, signage, flashing lights, traffic calming devices along E. Lancaster are recommended. Gateway features are recommended at the west and east terminus of the village. Public art is recommended for the I-35W underpass. District identity will be achieved with public art, monument signs, banner poles, etc.

Attendees stated that traffic calming was very important along E. Lancaster.

<u>Transportation</u>
Traffic engineering options were presented. The transportation recommendations include increasing parking as new retail tenants move in, increase parkways, consider one-way streets south of E. Lancaster, and improve the intersection at Pine and E. Lancaster.

Attendees stated that coordination is needed between the master plan implementation and the Fort Worth Transportation Authority's proposed bus rapid transit service along E. Lancaster.

For the Phase Two funds (\$740,571), stakeholders prioritized streetscape improvements along E. Lancaster from the I-35W frontage road to Cedar Street, and intersection improvements at Pine Street and E. Lancaster. The following

- New traffic signal at Pine Street.
- Decorative crosswalks (10'). New 10' sidewalks
- ADA sidewalk ramps.
- New pedestrian lighting.
- New trees (100 gal.) with an irrigation system.
- Curb reconstruction and minor drainage

The attendees appeared to understand that the limited Phase Two budget may only allow for improvements on one

Development Opportunities

The real estate within the village was evaluated to determine which parcels were suited for redevelopment and to develop the concept plan. The parcels that are in use for the homeless shelters and services are recommended to remain. The remainder parcels are recommended for redevelopment or open space

The proposed concept plan recommends mixed-use buildings that are oriented to the street with minimal building setbacks. Parking would be located in the center of these buildings

The recommended open space area is east of Cedar and north of Presidio.

Name	Organization	Name	Organization
Erma Bonner-Platte	Historic Landmark	Esmeralda DeLaCruz	City's Transportation and Public Works Dept.
Phil Dupler	The T	Mike Zelanko	V.A.
Flora Brewer	Near East Side NA	Otis Thornton,	City's Planning and Development Dept.

*Based on the break-out session sign-in sheet

Page 7 of 13

Southeast Cluster Urban Villages, Public Meeting #3

Breakout Session: Oakland Corners Facilitator: Scott Fisher, Freese and Nichols

Existing Conditions
The current zoning, land use, and traffic circulation were presented.

The current zoning in the village is mostly commercial (E). The village is scheduled to be rezoned to MU-1 by the end of 2007. The current land use in the village is mostly neighborhood retail uses. A bus transfer center is also

Within the urban village, the major circulation pattern is along E. Lancaster and Oakland Blvd. The secondary circulation pattern is along Avers. Sargent, and Rand streets.

Recommended Street Improvements and Gateways
New sidewalks and streetscape improvements (street and pedestrian lighting, additional crosswalks, signage, flashing lights, traffic calming devices, improved and continuous sidewalks) are recommended along E. Lancaster throughout the village. Also, new sidewalks are recommended along Sargent, Oakland, and Rand within the village boundary. These improvements will encourage pedestrian activity by increasing safety with improved and continuous sidewalks. District identity will be achieved with monument signs, banner poles, signage, improved median landscaping. Public art is recommended along Sargent Street and Lancaster to improve the pedestrian experience

Gateway features are proposed at four locations along East Lancaster at Rand, mid-block before Oakland, Sargent,

<u>Transportation</u>
The following transportation improvements are recommended:

- Replace the signal at Oakland and Lancaster
- Install ADA compliant ramps at Oakland and Lancaster Signal and crosswalk improvements near the bus transfer center.
- Median treatment to discourage mid-block crossings.
- Corrections to the drainage problem
- Use access management to limit the number of driveways on a street like East Lancaster by promoting shared access with adjacent developments in order to improve roadway and pedestrian safety, reduce traffic congestion and air pollution, and increase the number of areas available for landscaping and streetscaping.

The real estate within the village was evaluated to determine which parcels were suited for redevelopment and to develop the concept plan. About fifty percent of the current land use is recommended for redevelopment to mixeduse neighborhood retail/commercial and residential use. The parcels identified for redevelopment are relatively small and provide an opportunity for smaller mixed-use projects. Since the current retail base is older and in some cases considered lower-end, it is recommended that higher quality retail firms be secured.

For new buildings, it is recommended to orient the buildings toward the street with minimal setbacks and to place the

An open space area is recommended in the eastern part of the village north of Lancaster.

The following questions and comments were made.

- Question: Why was there not a recommendation for an irrigation system? Coession: Anny was belief not a recommendation of an imagation system? The Texas Department of Answer: Sprinkle heads could potentially cause accidents or be run over. The Texas Department of Transportation (TXDOT) handle slavidscaping on acses-by-case basis. Regarding the issue of a solid structure in the median, that is not in flew with a pedestrian-oriented village and may not be allowable by TXDOT.
- . Question: Residents are concerned with the sale of alcohol and wonder if it is legal for some of the liquor stores to sell liquor within 1000 feet of schools. Response: The liquor stores along E. Lancaster are at the legal distance from schools. Currently, no FWISD public schools are adjacent to the Oakland Corners urban village. A private school academy is located in the
- village but is over a 1000 feet from the nearest liquor stores. . Question: Does The T plan to relocate the bus transfer center from E. Lancaster? Response: There has not been any mention by The T of relocating the bus transfer center



. Question/Comment: Will Freese and Nichols continue on this project after the master plan recommendations are pesented to the City Counti? Residents would like for the recommendations to be available missions.

Answer/Response: Freese and Nichols will be retained to work on the Phase Two projects for Berny/Resident and the Near East Side villages. For California Corners, City staff will work with stakeholders on implementing the master plan recommendations based on available resources. The final master plan report will be available on the City's website [www.fortworthgov.org].

 Question: Is the City enthusiastic about the plans? Response: Yes, an example is the recent City assistance to rehab a strip shopping store in the Oakland Corners

Name	Organization	Name	Organization
Devan Allen	City of Fort Worth	Richard & Linda Lewis	Visitor
Tonya Ferguson	West Meadowbrook NA	Michael Phipps	West Meadowbrook NA
Mary & Randy Dellis	West Meadowbrook NA	Don Boren & Wanda Colin	West Meadowbrook NA
Chris Salone	•	Eddie Sakorka	West Meadowbrook NA
Hugh Brooks	Think Green Builders	Lori Thomson	Firehouse Gallery, West Meadowbrook NA
Hansay & Doloros Doborto	Control Mandonhards ALA		

*Based on the break-out session sign-in sheet

Page 9 of 13

Southeast Cluster Urban Villages, Public Meeting #3

Breakout Session: Polytechnic/Wesleyan Facilitators: Gordon Marchant, Komatsu, and Chris Briggs, Buxton

Existing Conditions
The current zoning, land use, and traffic circulation were presented.

The current zoning in the original village is low intensity mixed-use (MU-1). For the recently expanded village area, the zoning is a combination of medium-density multifamily, two-family residential, commercial, and industrial districts. MU-1 zoning is recommended for the expanded area. Outside the Texas Wesleyan University (TWU) campus, the land use in the village consists of single-family residential homes, commercial, and institutional uses.

Within the urban village, the major circulation pattern is along Rosedale Street. The secondary circulation pattern is along Collard, Wesleyan, Nashville, Vickery, and Vaughn streets.

Recommended Street Improvements and Gateways
Streetscape improvements (parkway, ADA compliance, landscaped islands, signal upgrades, and lighting) are
recommended along Rosedale and Nashville streets. These improvements will encourage pedestrian activity by
increasing safety. District identity will be achieved with monument signs, banner poles, and public art.

Gateway features are proposed along Rosedale Street at Beach, Conner, and Bishop, and along Vickery Boulevard at Beach, Conner, and Collard.

The current street width of Rosedale is at the pedestrian scale and is recommended for the village. Attendees were informed that the TxDOT scheduled widening of Rosedale to the west and east would not occur around the TWU campus as that part of Rosedale is not on the state's highway system.

<u>Development Opportunities</u>

The real estate within the village was evaluated to determine which parcels were suited for redevelopment and to develop the concept plan. The parcels with institutional uses, i.e., TWU, FWISD middle school, Boys & Girls Club, churches, etc. are recommended to remain in their current state. The remaining parcels are recommended for

Under the proposed concept plan, preservation of historic structures is recommended. New infill buildings are recommended to be mixed-use with a focus on establishments to support both the neighborhood and college population and should be based on the results of the market analysis.

Attendees had questions about the Rosedale historic structures and were informed that there was renewed interest in renovating the storefronts for neighborhood retail and commercial use.

Attendees were informed of the new police station that is being built on Nashville street.

Market Analysis
Based on the market analysis, the following retailers were determined to be the best retail matches for the Polytechnic/Wesleyan village and surrounding area.

Ace Hardware	Dairy Queen	Golden Corral	Piccadilly Cafeteria
Advance Auto Parts	Daylight Donuts	Golden Fried Chicken	Rally's Hamburgers
Blimpie Subs	Deb Shop	Goody's Family Clothing	Shoe Department
Brookshire's Food Stores	Dollar Discount	Hungry Howie's Pizza	Shoney's Restaurant
Burger King	El Chico Mexican Restaurant	IHOP	Sirloin Stockade
Captain D's Seafood	Eye care Centers of America	Jimmy John's	Taco John's
Carl's JR Restaurant	Eye Masters	Kragen Auto Supply	Tacotime
Casa Ole	Eyemart Express	Mastercuts	True Value Hardware
Checker Auto Parts	Fallas Paredes	Mazzio's Pizza	Western Sizzlin Steakhouse
Checkers Drive In Restaurant	Family Video	Medicine Shoppe	Wienerschnitzel
Chick-Fil-A	Famsa	Movie Gallery	Wingzone
Cinemark Theaters	Fashion Bug	Mr. Gatti's Pizza	THE TANKS

Page 10 of 13



Godfather's Pizza

Attendees were informed that the market analysis results would be used to recruit some of the retailers listed.

Attendees agreed to maintain the current width of East Rosedale in order to have a pedestrian scale street. They favor the proposed early childhood development center that the YWCA and TWU plan to develop. They stressed the need for renewed retail/commercial growth and see it as the primary means to revitalize their community. They agreed on the concept of streetscape improvements with the emphasis on developing and/or renewing an identity for the Polytechnic/Wesleyan neighborhood by using emblems, street signage, etc.

Papa John's Pizza

Polytechnic/Wesleyan	Breakout	Session	Attendance*
lame	Or	ganizatio	in

Name	Organization	Name	Organization
Cynthia Garcia	City's Economic and Community Dev. Dept.	Eugene Dominguez	Komatsu Architecture, Inc.
Faye M Brown	Historic Polytechnic NA	Pansy Dawson	Engle Heights
Debbie Roark	TWU	Dr. Jeffcoat	TWU
Ramon Romero	Poly Pyramid NA and FW Planning Commissioner	Jimmy Crittendon	Faith Sanctuary Church
Afternood on the beauty of		•	

*Based on the break-out session sign-in sheet

Country Kitchen

Page 11 of 13

Southeast Cluster Urban Villages, Public Meeting #3

PUBLIC MEETING #3 CITY OFFICIALS AND CONSULTANT TEAM

City of Fort Worth Elected and Appointed Officials

Kathleen Hicks Council Member, District 8 Ramon Romero Jacq Duncan City Plan Commissioner City Plan Commissioner

City of Fort Worth Staff

Patrina Newton Senior Planner Planning and Development Dept. Homelessness Coordinator Planning and Development Dept. Economic & Community Dev. Dept. Otis Thornton Cynthia Garcia Manager Senior Planner Housing Dept.
Transportation and Public Works Dept.
Mayor and Council Office Barbara Ashbury Esmeralda DeLaCruz District 8 Aide Devan Allen

Freese and Nichols Consultant Team

Freese and Nichols, Inc.

Urban Design Consultant and Project Manager Principal-in-Charge Urban Design Consultant Urban Design Consultant Wendy Shabay Alfred Vidaurri

Shad Comeaux Scott Fisher Chris Bosco Transportation Planning Consultant

Buxton Company Chris Briggs Charles Wetzel Market Analysis Consultant Market Analysis Consultant

Komatsu Architecture, Inc. Gordon Marchant

Architecture Consultant Eugene Dominguez

Open Channels Group, LLC Tonya Veasey Nicole Ashford Public Involvement Consultant Public Involvement Assistant Kelsey de la Torre Mary Edward Public Involvement Assistant Public Involvement Assistant Keishi High Joyia Simmons Public Involvement Assistant Public Involvement Assistant

Page 12 of 13



Public Meeting Notes - September 27, 2007

PUBLIC MEETING #3 Participants & Organization Ron Abram, National Black MBA Assoc. Participants & Organization O Claude and Erma Latte Deanna Boaz, Mallick Co. (Sierra Vista Dev.) Opal Lee, CCHD/CRC Inc. Erma Bonner-Platte, Historic Landmark Richard and Linda Lewis o Don Boren and Wanda Conlin, West Meadowbrook NA Johanna McCully-Bonner, Conner Real Estate Patricia Bostic, Congressman Michael Burgess' Office Agency Andre McEwing, Fort Worth Metropolitan Black Theron Bowman, Greater Mt. Tabor Church Chamber of Commerce Flora Brewer, Near Eastside NA Linda Morrow, South Edgewood NA Della Brooks, Morningside NA Terry Ottley, Southeast Fort Worth, Inc. Hugh Brooks, Think Green Builders Mike Phipps, West Meadowbrook NA Monette Brooks Deborah Roark, TWU Faye Brown, Historic Polytechnic NA Harvey & Dolores Roberts, Oakland Corners o Phil Dupler, The T stakeholders Lillian Bush Ramon Romero, Poly Pyramid Nell Cass, Eastland NA Eddie Sakerka, West Meadowbrook NA Helen Clemmons Chris Salome o Rev. A.J. Collins, Mt. Rose Baptist Church Edward Skirts, West Meadowbrook NA Mary & Randy Dellis, West Meadowbrook NA Lori Thomson, Firehouse Gallery Amparo Escamillo, South Polytechnic Martha Toombs Tonya Ferguson, West Meadowbrook NA Bernard Walker, Quorum Commercial Glenn Forbes, Southeast Fort Worth Inc. and JPMorgan Chase Mike Zelanko, V.A. Larry Hemphill, Acura Properties LLC Erma Johnson Hadley, International House of Stars Lenda Hicks Wel Harris David Howard, Empower Me, Inc. o Curvie Hawkins, The T o Dr. Hal Jeffcoat, TWU o Larry Johnson, Hillside NA Page 13 of 13 Southeast Cluster Urban Villages, Public Meeting #3

