



STOP SIX NEIGHBORHOOD EMPOWERMENT ZONE PLAN

Adopted by Fort Worth City Council March 23, 2010.

Rebuilding the Stop Six neighborhood with compatible quality infill housing and appropriate mixed-use development in commercial areas.





Historic Stop Six Empowerment Coalition



The Stop Six Neighborhood Empowerment Zone (NEZ) Plan 2009 Update

Prepared by the City of Fort Worth Planning and Development Department Comprehensive Planning Section

In consultation with the Historic Stop Six Empowerment Coalition

For more information, please call the Planning and Development Department at 817-392-8000

ACKNOWLEDGEMENTS

City of Fort Worth Elected and Appointed Officials

♦ Councilmember Frank Moss, District 5

City Plan Commission

- ◊ Charles Edmonds, Jr., Chair, District 4
- ♦ Charles Rand, District 1
- ♦ Robert Rouse, District 2
- ♦ Jim Tidwell, District 3
- ♦ Jacq Duncan, District 5
- ◊ Namon Hollis, Jr., Vice Chair, District 6
- ♦ James Wietholter, District 7
- ♦ Don Boren, District 8
- ♦ Kim Martin, District 9
- ◊ Bob Kelly, Alternate

Historic Stop Six Empowerment Coalition

- ♦ Rubby Smith, Chair
- ◊ Sharon Armstrong
- ♦ Linda Morrow
- ♦ Lizzie Sims

City of Fort Worth and Supporting Agencies

Planning and Development Department

- ♦ Susan Alanis, Director
- ◊ Dana Burghdoff, Deputy Director, Planning Division
- ♦ Eric Fladager, Manager, Comprehensive Planning
- Patrina Newton, Senior Planner, Economic and Community Development
- ♦ Noah Heath, Planner, Research
- ◊ Havan Surat, Planner, Urban Design

Supporting City Departments

- ♦ Code Compliance
- ◊ Housing and Economic Development Department
- ◊ Transportation and Public Works
- ♦ Police

Supporting Agencies

- ♦ Downtown Fort Worth, Inc.
- ♦ Southeast Fort Worth, Inc.
- ♦ Fort Worth Transportation Authority

This page intentionally left blank.

TABLE OF CONTENTS

Executive Summary vi	Housing
	Census Data
	Permit Data
Neighborhood Empowerment Zones1	North Texas Real Estate Data
What is a Neighborhood Empowerment Zone (NEZ)?	Tarrant Appraisal District Data
City of Fort Worth's NEZ Program	Retail, Commercial, and Industrial
Stop Six NEZ Creation and Eligibility	SWOT Analysis
Neighborhood Empowerment Zone Plans	
Stop Six NEZ Location and Boundary	
Stop Six Neighborhood and Stakeholder Organizations	Improvement Strategies and Implementation
Stop Six NEZ Incentive Approvals and Private Investment	Vision Statement
	Guiding Principles
	Target Area Redevelopment Concepts
Existing Conditions10	East Rosedale and Amanda Avenue "Heritage Row"
Physical Conditions	Berry Stalcup Urban Village
Current Land Use	East Loop 820 Vacant Parcel and Ramey Avenue
Future Land Use	Infill Housing and Other Development Opportunities
Zoning	Stakeholder Preferred Project Types
Historic Districts	Stakeholder Unsupported Project Types
Tax-Foreclosed, Surplus, and Brownfield Properties	
Infrastructure	
Demographic Factors	Design Guidelines
Housing Units and Population	Single-Family Residential Development Design Guidelines
Race, Ethnicity, and Age	Multifamily Residential Development Design Guidelines
Education and Occupations	Commercial Development Design Guidelines
Household Incomes	Industrial Development Design Guidelines
Public Safety	
Crime	
Code Compliance	
Transportation and Access	
Long-term Transportation Alternatives and Issues	

Stop Six Neighborhood Empowerment Zone Plan

Appendices		 		 	 	 	60
A	A. C		חו				

- Appendix A: Sources and Resources
- Appendix B: Aggregate Appraisal District Data
- Appendix C: Vacant Property Inventory
- Appendix D: Underutilized Property Inventory
- Appendix E: NEZ Program Overview
- Appendix F: Zoning Ordinance Non-residential Use Table

Maps

Map 1: NEZ Boundary 5
Map 2: Neighborhood Associations
Map 3: NEZ Incentives (2001-2008)7
Map 4: Current Land Use 12
Map 5: Future Land Use
Map 6: Zoning 13
Map 7: Zoning Inconsistency 15
Map 8: Historic Districts
Map 9: Surplus, Tax-Foreclosed, and
Brownfields Properties17
Map 10: Street Maintenance Projects, 2005-2008 18
Map 11: Street Quality and Reconstruction Funding 19
Map 12: Water and Sewer Lines 19
Map 13: NEZ Code Violations
Map 14: Transportation Features
Map 15: UPRR Proposed Stations
Map 16: Residential Permits
Map 17: Selected Residential Projects
Map 18: Commercial Properties
Map 19: NEZ Target Areas, 2001 36
Map 20: Vacant Residential and Underutilized Properties 43

Stop Six Neighborhood Empowerment Zone Plan

Executive Summary

Chapter 378 of the Texas Local Government Code outlines Texas' Neighborhood Empowerment Zone (NEZ) program and authorizes municipalities to create NEZs. Under Texas law, the purpose of Neighborhood Empowerment Zones is to promote 1) the creation or rehabilitation of affordable housing in the zone, 2) an increase in economic development in the zone, and 3) an increase in the quality of social services, education or public safety provided to residents of the zone. Pursuant to the state's 1999 NEZ legislation, the Fort Worth City Council approved administrative procedures in 2000 that include criteria to determine eligible areas, basic incentives, and elements to include in NEZ plans. Fort Worth's NEZ program includes the following incentives: tax abatement, development and impact fee waivers, and lien releases.

In 2001, the City Council designated the Stop Six neighborhood in Southeast Fort Worth as a Neighborhood Empowerment Zone and later expanded the NEZ.

The City Council adopted the first Stop Six NEZ Plan in 2001. The City prepared the NEZ plan in consultation with the Historic Stop Six Empowerment Coalition (HSSEC). The HSSEC is a 501(c)(3) community-based development organization that represents neighborhood interests to public and private sector partners to promote the redevelopment of Stop Six as a diverse and vibrant neighborhood.

In 2009, City staff again worked with HSSEC to update and enhance the Stop Six NEZ Plan. The City Council adopted the updated plan on March 23, 2010 (Resolution No. 3869-03-2010). The 2010 Stop Six NEZ Plan includes the following updated and new information:

- ♦ Updated demographic and economic conditions;
- ♦ Updated and expanded commercial and residential real estate data;
- New designated target redevelopment areas and updated information on those originally identified;
- Inclusion of design guidelines for residential, commercial, and industrial land uses;
- Tables containing specific land uses desired by the community and those considered undesirable; and
- ♦ Highlights on the development progress made as a result of the NEZ designation in 2001.

The updated Stop Six NEZ plan is intended to serve as a guiding document that provides general direction to Stop Six stakeholders, developers, and investors. The plan will be updated periodically to evolve with the development of the Stop Six area.

Target redevelopment opportunities described in the plan include the follow-ing:

- □ East Rosedale and Amanda Avenue "Heritage Row" concept would replace currently underutilized properties with active uses that include "Mom and Pop" businesses, nonprofits, and an artist colony similar to Houston's "Project Row House" development. Streetscape improvements, a redeveloped Cavile Place, and a new public transit facility on East Rosedale is recommended.
- □ The Berry/Stalcup Urban Village is envisioned to be redeveloped into a mixed-use development with neighborhood commercial and retail uses. Streetscape elements such as pedestrian lights, trees, and prominent crosswalks are recommended to create an attractive, lively environment. In addition, a linear greenway park with walking and bike trails along Wildcat Branch Creek would complement the area.
- □ A vacant four-acre parcel of prime real estate with excellent visibility and access from East Loop 820 would be suitable for neighborhood-serving retail and office uses.
- □ Infill housing opportunities exist throughout Stop Six due to the large number of vacant parcels adjacent to existing single-family houses. In addition, over 140 underutilized properties could be redeveloped into appropriate neighborhood serving uses. The residential, commercial and industrial design guidelines in the NEZ plan (see pages 46–59) will help ensure quality new development and redevelopment.

The NEZ plan includes target opportunities implementation steps for each listed above. At the time of this report's preparation, no funding has been allocated to the above projects. As opportunities arise, the City will work

with community stakeholders to identify and secure funding and other resources to implement these projects.

A Resolution

NO. 3869-03-2010

ADOPTING THE 2009 UPDATE TO THE STOP SIX NEIGHBORHOOD EMPOWERMENT ZONE PLAN AND INCORPORATING THE PLAN BY REFERENCE IN THE COMPREHENSIVE PLAN

WHEREAS, on April 25, 2000 (M&C G-12897), the City Council approved a Policy Statement on the Creation of Local Neighborhood Empowerment Zones (NEZ) in accordance with Chapter 378 of the Texas Local Government Code; and

WHEREAS, on October 3, 2000 (M&C G-13030), the City Council approved Fort Worth's NEZ Administrative Procedures, which include criteria to determine eligible areas, the development of a basic incentives package, and elements to include in NEZ Plans; and

WHEREAS, on April 17, 2001 (Resolution No. 2721), the City Council designated the Stop Six neighborhood as an NEZ, and on February 24, 2004 expanded the Stop Six NEZ (Resolution No. 3048) in order to promote 1) the creation or rehabilitation of affordable housing in the zone, 2) an increase in economic development in the zone, and 3) an increase in the quality of social services, education or public safety provided to residents of the zone; and

WHEREAS, on June 5, 2001 (M&C G-13208R), the City Council approved basic incentives that include municipal property tax abatement, development fee waivers, impact fee waivers, and release of City liens for qualified properties or projects in designated NEZs; and

WHEREAS, on June 26, 2001, the City Council adopted a Stop Six NEZ Plan (Resolution No. 2742) that was prepared by City staff in consultation with Historic Stop Six Empowerment Coalition (HSSEC); and

WHEREAS, in accordance with the Texas Property and Redevelopment and Tax Abatement Act, Tax Code, Chapter 312, which enables Fort Worth NEZs to be eligible for residential, commercial, and industrial tax abatement agreements, on September 1, 2001, the City Council designated Stop Six NEZ as Fort Worth Neighborhood Empowerment Reinvestment Zone (FWNERZ) No. 1 (Ordinance No. 14767), and on February 24, 2004 designated Stop Six NEZ and its expanded areas as FWNERZ No. 17 (Ordinance No. 15886), and on February 17, 2009 renewed FWNERZ No. 17 at its five year expiration (Ordinance No. 18482); and

WHEREAS, City staff, in consultation with HSSEC, updated and enhanced the Stop Six NEZ Plan in 2009 by 1) providing current demographic and real estate data, 2) addressing changes in economic conditions, 3) including residential, commercial, and industrial design guidelines, 4) listing stakeholder–preferred and unsupported project types, 5) updating target redevelopment areas, and 6)



RESOLUTION NO. 3869-03-2010

including highlights on the redevelopment progress made as a result of the NEZ designation in 2001; and

WHEREAS, a public meeting was held on November 5, 2009 to receive feedback on the draft Stop Six NEZ plan; and

WHEREAS, the City Plan Commission held a public hearing on February 24, 2010 to receive feedback on the plan and recommended to City Council that the 2009 update to the Stop Six NEZ Plan be adopted and incorporated into the City's Comprehensive Plan;

NOW, THEREFORE, BE IT RESOLVED BY THE CITY COUNCIL OF THE CITY OF FORT WORTH, TEXAS:

 The 2009 update of the Stop Six Neighborhood Empowerment Zone Plan is adopted and incorporated into the Comprehensive Plan by reference.

Adopted this 23rd day of March 2010.

ATTEST:

APPROVED CITY COUNCIL

MAR 2 3 2010

City Secretary of the

Marty Hendrix, City Secretary



City Council passed Resolution No. 3869 adopting the 2009 Update to the Stop Six Neighborhood Empowerment Zone Plan and incorporating the plan by reference in the Comprehensive Plan.

NEIGHBORHOOD EMPOWERMENT ZONES

Neighborhood Empowerment Zones (NEZ)	2
What is a Neighborhood Empowerment Zone?	2
City of Fort Worth's Neighborhood Empowerment Zone Program	2
Stop Six NEZ Creation and Eligibility	4
NEZ Plans	4
Stop Six NEZ Location and Boundary	5
Stop Six Neighborhood and Stakeholder Organizations	6
Stop Six NEZ Incentive Approvals and Private Investment	7

Neighborhood Empowerment Zones

What is a Neighborhood Empowerment Zone?

A Neighborhood Empowerment Zone (NEZ) is a segment of a neighborhood that is designated by the City of Fort Worth to receive incentives to promote affordable housing and economic development, and to improve the quality of social services, education, or public safety provided to residents of the NEZ. NEZs are areas that include high unemployment, poverty, and other distress factors that warrant public intervention to improve the public health, safety, and welfare of residents of the NEZ.

A NEZ must promote:

- ♦ The creation of affordable housing in the zone;
- ♦ The rehabilitation of affordable housing in the zone;
- ♦ An increase in economic development in the zone;
- An increase in the quality of social services, education, or public safety provided to residents in the zone.

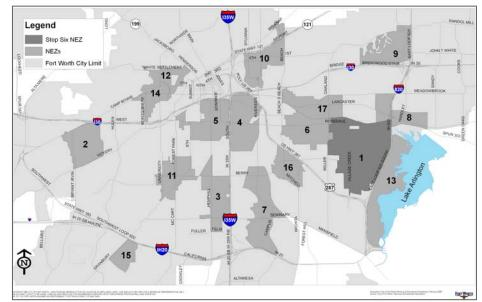
City of Fort Worth's Neighborhood Empowerment Zone Program

Chapter 378 of the Texas Local Government Code outlines Texas' NEZ program, which became effective in May 1999 and enables municipalities to create NEZs. Pursuant to the NEZ legislation, in 2000 the Fort Worth City Council approved *Policy Statement on the Creation of Local Neighborhood Empowerment Zones* and the *Neighborhood Empowerment Zone Administrative Procedures*.

Fort Worth's NEZ program includes the following incentives:

- ◊ Municipal tax abatement.
- ◊ Fee waivers.
 - ◊ Development fees.
 - ◊ Impact fees 100 percent of water and wastewater impact feesfor single-family and multifamily, and commercial development depending on size.
- ♦ Lien releases weed, demolition (up to \$30,000), paving and boardup liens.

City of Fort Worth Neighborhood Empowerment Zones



	NEZ Name (Designation)		NEZ Name (Designation)
1	Stop Six (4/17/2001)	10	Riverside (8/19/2003)
2	Ridglea/Como (4/02/2002)	11	Berry/University (1/06/2004)
3	Hemphill/Berry (11/26/2002)	12	Trinity Park (<i>1/27/2004</i>)
4	Evans & Rosedale (11/19/2002)	13	Lake Arlington (2/03/2004)
5	Magnolia (<i>11/26/2002</i>)	14	West 7th/University (2/10/2004)
6	Polytechnic/Wesleyan (11/26/2002)	15	Wedgwood Square (4/19/2005)
7	Rolling Hills (1/21/2003)	16	Berryhill/Mason Heights (3/27/2007)
8	Handley (<i>5</i> /27/2003)	17	Oakland Corners (1/06/2009)
9	Woodhaven (5/27/2003)		

Source: City of Fort Worth, Housing and Economic Development Department, 2009. Projects are eligible for the above incentives if they are located within a NEZ and have an investment level that represents 30 percent or more of the property's appraised value.

Projects that receive a municipal tax abatement allow a property owner to be exempt from paying the municipal ad valorem (real property tax) portion on the increased value of their tax bill for up to five years.

For a complete overview of Fort Worth's NEZ program, refer to Appendix E.

On April 17, 2001, the City Council approved the designation of the Stop Six neighborhood as a pilot NEZ. Following the Stop Six pilot designation, the City Council endorsed the designation of neighborhoods surrounding urban villages as NEZs.

The City's criteria for NEZ designation include:

- ◊ At least 75% of the NEZ is located in a U.S. Department of Housing and Urban Development (HUD) Community Development Block Grant (CDBG)-eligible area or 50% within the "central city".
- ◊ Maximum NEZ population of 6,000 at the time of designation. If more than 6,000 people reside within the boundaries, the geographic area cannot be larger than 1.5 square miles.
- ◊ Bounded by clearly defined geographic features (streets, railroads, creeks, or other logical boundaries).
- ◊ Meet the criteria for a reinvestment zone as described in Section 312.202 of the Texas Tax Code.
- $\diamond\,$ Promote housing and economic development opportunities.
- ◊ If a proposed NEZ boundary includes an urban village, the urban village must be zoned for mixed-use.
- $\diamond\,$ Council adoption of a NEZ Plan.

In addition, priority will be given to areas within or which include:

- ♦ Mixed-Use Growth Centers, as defined by the City's Comprehensive Plan;
- ◊ Existing Model Blocks or special target areas;
- ♦ A high priority commercial corridor;
- \diamond State or a federally designated enterprise zone; or
- ♦ U.S. Department of Housing and Urban Development (HUD) eligible areas.

NEZ Eligibility Criteria	Stop Six NEZ	Explanation
At least 75% of the NEZ is lo- cated in CDBG-eligible areas or 50% within the central city.	✓	100% of land area is within CDBG-eligible areas and the central city.
Bounded by clearly defined boundaries (streets, railroads, creeks or other logical bounda- ries).	✓	Bounded by major streets and a railroad line.
If more than 6,000 people, the geographic area cannot be lar- ger than 1.5 square miles.	✓	Population was 5,923 when the NEZ was designated.
Meet the criteria for a reinvest- ment zone as described in Sec- tion 312.202 of the Texas Tax Code.	✓	Meets the reinvestment zone criteria, including blighted conditions.
Promote housing and economic development opportunities.	\checkmark	Numerous available infill sites and other assets make it suited for reinvestment.
Council adoption of a NEZ Plan.	\checkmark	The first Stop Six NEZ Plan was adopted in 2001 (Resolution No. 2742). The updated NEZ Plan was adopted March 23, 2010 (Resolution No. 3869-03- 2010).

Stop Six NEZ Creation and Eligibility

The City Council created the Stop Six NEZ on April 17, 2001 as a pilot project. The Stop Six NEZ was also the first NEZ adopted in Texas. Since its creation, the NEZ boundaries have been expanded (refer to map on page 5) in order to offer NEZ incentives to the broader Stop Six neighborhood to promote its revitalization.

The Stop Six neighborhood was selected for NEZ designation based on its above average poverty rates and minimal private investment, as well as its location within a CDBG eligible area, the central city, and a state enterprise zone.

Neighborhood Empowerment Zone Plans

The primary purpose of NEZ plans is to provide guidance to neighborhoods and development project proponents seeking NEZ incentives. The plans describe neighborhood conditions and aspirations, and typically include design guidelines for residential and commercial projects.

In 2001, the Stop Six NEZ Plan was developed by the City of Fort Worth and the Historic Stop Six Empowerment Coalition (HSSEC). The City Council adopted the NEZ Plan on June 26, 2001 (Resolution No. 2742). Over the past 8 years, the 2001 plan served as a guiding document that provided general direction to stakeholders, developers, and investors.

In 2005, the Fort Worth City Council adopted amendments to the NEZ administrative procedures that required that a plan be created in partnership with stakeholder groups for all new and existing NEZs. The plans include goals, objectives, and strategies to improve housing conditions, spur economic development, and address other major needs of the NEZ.

The updated Stop Six NEZ Plan was developed in partnership with the HSSEC in 2009 and adopted by the City Council on March 23, 2010 (Resolution No. 3869-03-2010).



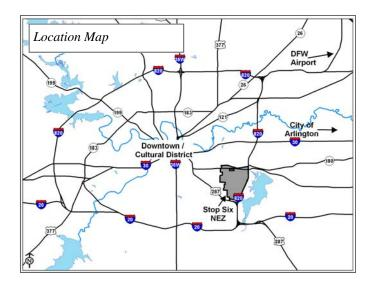
The original Stop Six NEZ plan was adopted in 2001.

Stop Six NEZ Location and Boundary

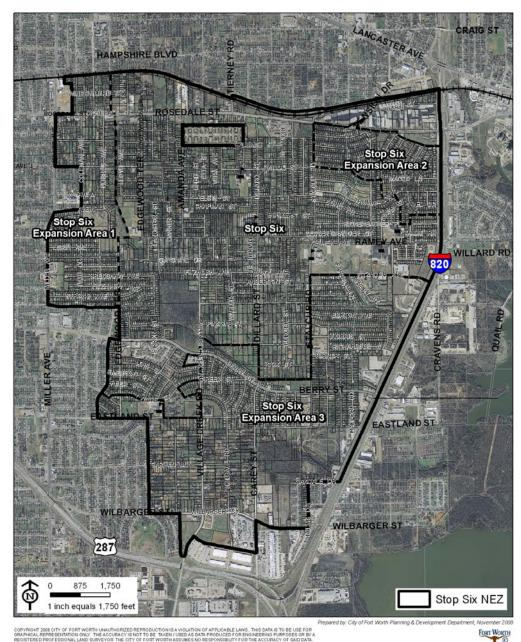
The Stop Six NEZ is located in southeast Fort Worth, west of East Loop 820. Its current boundaries are the Union Pacific railroad on the north, East Loop 820 on the east, Fitzhugh Avenue, Virgil Drive, and Eastland Street on the south, and roughly Bradley, Miller Avenue, Coleman, Edgewood Terrance, and Hughes streets on the west. The Stop Six NEZ is approximately 4.1 square miles.

Boundary	Designation (Council Action)	Square Miles	Population (2000 Census)
Original Stop Six NEZ	4/17/2001 (M&C 13370)	2.2	3,615
Stop Six Expansion Areas 1 - 3	2/10/2004 (M&C 14272)	1.9	2,308
Total		4.1	5,923

The Stop Six NEZ is located entirely in the Central City and CDBG-eligible areas.



Map 1: NEZ Boundary



Stop Six NEZ Neighborhood and Stakeholder Organizations

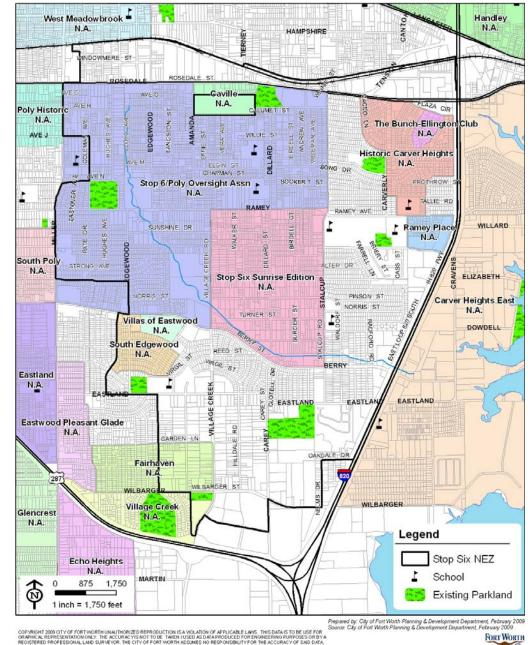
The Historic Stop Six Empowerment Coalition (HSSEC) is a volunteer organization that was formed in 2001 to promote redevelopment of the Stop Six area. The HSSEC, in partnership with the City of Fort Worth and Southeast Fort Worth, Inc., continues to work toward revitalization of the Stop Six area by promoting economic opportunities through housing, community, and economic development projects.

In addition to the HSSEC, the following ten neighborhood associations are located within the Stop Six NEZ. These neighborhood associations serve as a formal means for residents to work on improvement projects.

◊ Caville, N.A.

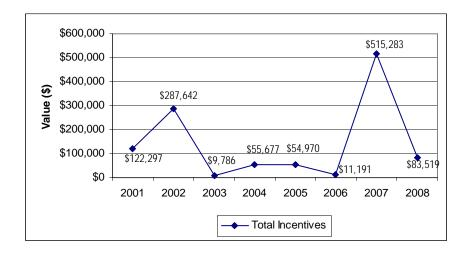
- ◊ Fairhaven, N.A.
- ♦ Historic Carver Heights, N.A.
- ◊ Ramey Place, N.A.
- ◊ South Edgewood, N.A.
- ♦ Stop 6/Poly Oversight, N.A.
- ◊ Stop Six Sunrise Edition, N.A.
- ♦ The Bunche/Ellington Club, N.A.
- ◊ Village Creek, N.A.
- ◊ Villas of Eastwood, N.A.

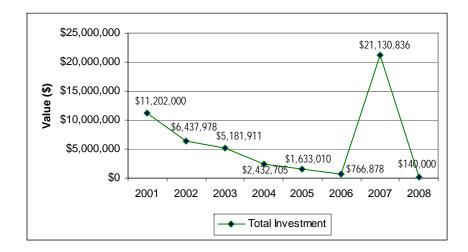




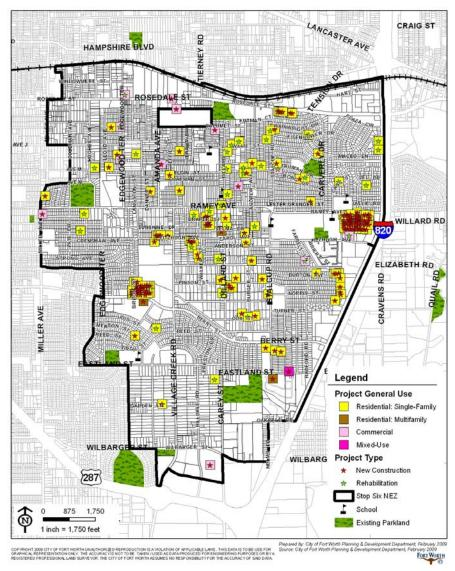
Stop Six NEZ Incentive Approvals and Private Investment

Between 2001 and 2008, the City approved \$1.1 million in incentives for projects in the Stop Six NEZ with an aggregate private investment of \$48.9 million. For every \$1 dollar in NEZ incentives approximately \$49 dollars from the private sector was leveraged.





Map 3: NEZ Incentives (2001 to 2008)



Neighborhood Empowerment Zones

Tax abatements comprised the majority of the incentives granted between 2001 and 2008, at over 70 percent. Lien releases were the least used incentive, accounting for just over 6 percent of the total. The typically higher value of a tax abatement makes it the most sought after incentive by developers, investors, and property owners.

Approved Incentive Types (2001 – 2008)	Amount	Percent
Tax abatements	\$801,956	70.3%
Development fees waived	\$154,894	13.6%
Impact fees waived	\$112,166	9.8%
Liens released	\$71,349	6.3%
Total incentives	\$1,140,365	100.0%

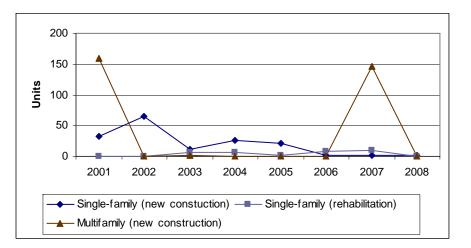
Between 2001 and 2008, NEZ incentives were used to construct and rehabilitate five hundred housing units, eleven commercial, and five institutional projects in the Stop Six NEZ. A breakdown of the project types is listed on the table to the right and described below.

Residential projects

The majority of the Stop Six projects receiving NEZ incentives were residential including new construction and rehabilitation projects. Between 2001 and 2008, a total of 192 single-family units were completed. The high point of single-family construction occurred in 2002 when 65 single-family units were added. Between 2006 and 2008 less than three single-family units were added per year to the NEZ, which may be the result of an overall nationwide housing market slowdown.

Three multifamily projects were undertaken between 2001 and 2008, adding a total of 308 affordable rental units to the Stop Six NEZ. Close to half of the new multifamily units are in the recently completed Residences at East-land apartment complex, which has 146 units.

Project Types (2001 – 2008)	Quantity
Residential	Units
Single-family (new construction)	161
Single-family (renovated or rehabilitated)	31
Duplex or Townhomes	0
Multifamily	308
Total	500
Commercial/Mixed-Use	Projects
Commercial (new construction)	6
Commercial (renovated or rehabilitated)	4
Mixed-Use	1
Total	11
Institutional	Projects
Institutional (new construction)	3
Institutional (renovated or rehabilitated)	2
Total	5



Commercial projects

A total of eleven commercial projects were completed between 2001 and 2008. Six projects were new construction and four were rehabilitation projects. One mixed-use project was undertaken.

Institutional projects

A total of five institutional projects were completed between 2001 and 2008. Three projects were new construction and two rehabilitation projects. Three of the five projects were churches. The new institutional construction projects were:

♦ Fort Worth Opportunity Center expansion

◊ Greater St. Mark Church

◊ Fort Worth Housing Authority



Residences at Eastland Multifamily complex.



NEZ incentives helped finance the expansion of Tarrant County College's Fort Worth Opportunity Center, a job training facility. The project added 28,129 square feet for new classrooms, laboratory space, and work stations.

EXISTING CONDITIONS

Physical Conditions	11
Current Land Use	
Future Land Use	
Zoning	
Historic Districts	
Tax-foreclosed, Surplus, and Brownfields	
Properties	
Infrastructure	
Demographic Factors	20
Housing Units and Population	
Race, Ethnicity, Age,	
Education and Occupations	
Household Incomes	
Public Safety	23
Crime	
Code Violations	
Transportation and Access	25
Long-term Transportation Alternatives and Issues	
Housing	27
Census Data	
Permit Data	
North Texas Real Estate Data	
Tarrant Appraisal District Data	
Retail, Commercial, and Institutional	31
SWOT Analysis	32

Existing Conditions

Physical Conditions

Current Land Use

The current land uses within the Stop Six NEZ are a mix of residential, commercial, institutional, industrial, parkland, and vacant land. The Stop Six NEZ has approximately 6,080 parcels that contain a total of 2,127 acres.

Single-family homes occupy over 940 acres, or 44 percent of the land area in the Stop Six NEZ. Vacant residential parcels account for an additional 410 acres, or over 19 percent of Stop Six land.

Commercial and retail uses are mostly located on small lots throughout the NEZ, constituting 13.5 percent of the land area and occupying 288 acres. Vacant commercial parcels account for an additional 166 acres.

Several public schools parks are located in the NEZ. Schools occupy almost 88 acres and parks use about 55 acres.

Industrial uses are mostly concentrated north of East Rosedale Street and adjacent to East Loop 820 and represent less than 1 percent of the land area at 8.4 acres.

Future Land Use

The City of Fort Worth's 2009 Comprehensive Plan future land use map indicates single-family residential as the predominant land use in the Stop Six NEZ.

Approximately 2.4 percent of the land area is planned for multifamily residential and one percent for low density residential (duplexes or townhomes).

CURRENT LAND USE	Parcels	Acreage	Percent of Land Area
Single-family	4,226	943.5	44.3%
Residential (vacant)	1,254	409.9	19.3%
Commercial	265	288.1	13.5%
Commercial (vacant)	198	166.1	7.8%
Undeveloped	17	94.6	4.4%
Schools	9	87.8	4.1%
Multifamily	5	57.2	2.7%
Open Space Parkland	14	54.6	2.6%
Duplex	86	17.6	0.8%
Industrial	6	8.4	0.4%
Total	6,080	2,127.8	100%

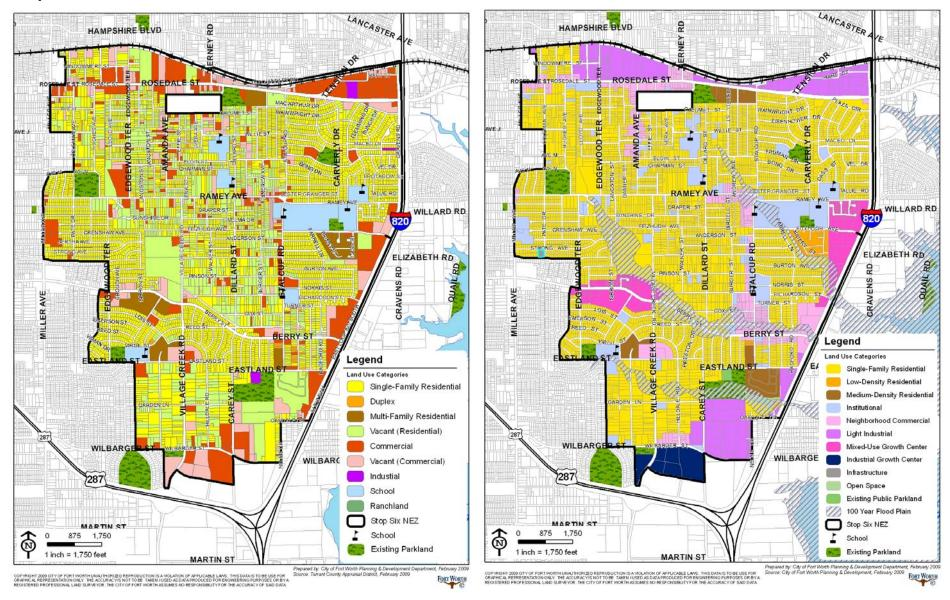
Source: Tarrant Appraisal District, 2009.

FUTURE LAND USE	Percent
Single-family Residential	63.7%
Light Industrial	9.0%
Institutional	7.7%
Neighborhood Commercial	6.8%
Mixed-Use Growth Center	4.6%
Public Parkland	2.8%
Multifamily Residential	2.4%
Industrial Growth Center	1.8%
Low Density Residential (Duplexes or townhomes)	1.0%
Private Open Space	.3%
Total	100.0%

Source: City of Fort Worth 2008 Comprehensive Plan, Planning and Development Department, 2009.

Map 4: Current Land Use

Map 5: Future Land Use



Neighborhood commercial is recommended along key corridors including East Rosedale Street, Stalcup Road, Amanda Avenue, and Eastland Street.

A mixed-use growth center is planned adjacent to East Loop 820 and along East Berry Street. An industrial growth center is designated south of Wilbarger Street.

Zoning

Single-family zoning districts (A-5, A-7.5, A-10, A-21) are the predominant zoning categories within the NEZ at just over 62 percent of the land area. Most of the single-family zoning districts are concentrated south of East Rosedale Street.

The two-family (or B) zoning district is the second largest residential zoning category at almost 8 percent of the land area. B zoning is located mainly in the northwest part of the NEZ.

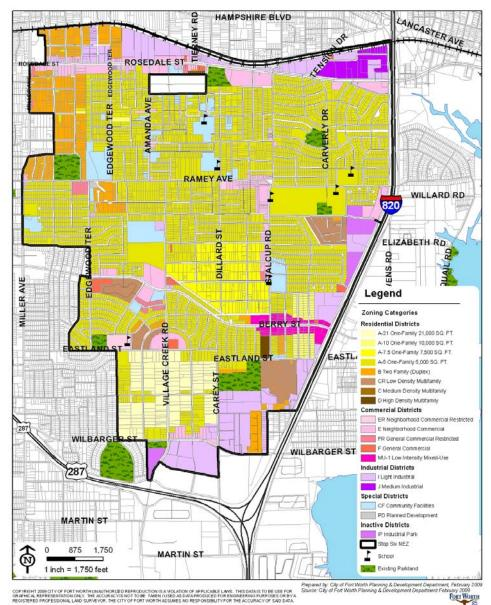
Medium and high density multifamily represents 4.4 percent of the zoning and is primarily located south of Ramey Avenue.

Commercial zoning districts are mostly neighborhood commercial, E and ER, at 6.6 percent; and general commercial, F and FR, at just over one percent. The Berry/Stalcup Urban Village, located along East Berry Street between East Loop 820 and Stalcup Road, is zoned MU-1 to encourage mixed-use developments.

Light and medium industrial zoning districts comprise approximately 10.8 percent of the total zoning. Most of the industrial zoning is located north of East Rosedale Street, adjacent to East Loop 820, and south of Wilbarger Street.

Based on the 2009 Comprehensive Plan future land use maps, 13.9 percent of the land area in the NEZ is zoned in classifications that do not conform to the current future land use. Over the past few years, Council initiated rezonings were undertaken to bring incompatible and undesired zoning in conformance with the Comprehensive Plan future land use maps. Most of the rezonings were of properties that had B or two-family zoning, which was rezoned to an appropriate single-family zoning district. Future Council initiated rezonings are planned to address some of

Map 6: Zoning



Stop Six Neighborhood Empowerment Zone Plan

the remaining inappropriately zoned properties.

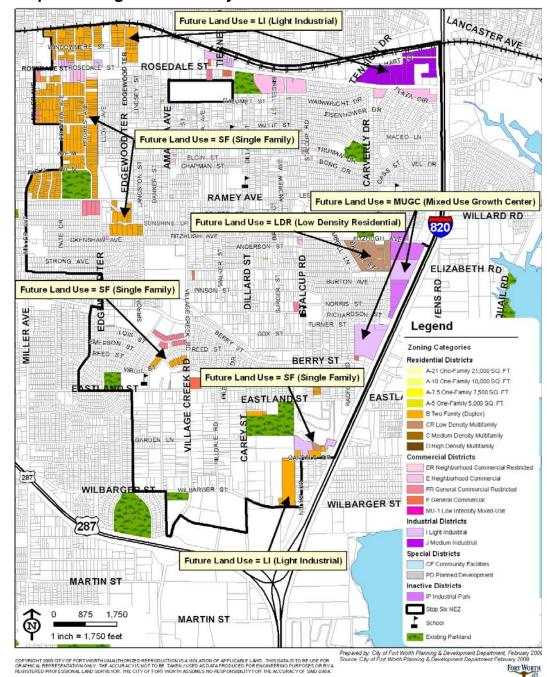
In some of the single-family residential areas the zoning is B, or two-family zoning. The B zoning allows duplex properties to be built in existing single-family residential areas, which can be perceived as leading to an erosion of the neighborhood fabric. To prevent additional low quality duplexes from being built in single-family areas, Stop Six stakeholders sought Council initiated rezonings that changed B zoning to an appropriate single-family zoning district.



Less than 1 percent of the land in the Stop Six NEZ is used for industrial purposes. The industrial park shown above is located north of East Rosedale Street.

ZONING	Land Use Type	Percent
Residential Districts		
A-5, A-7.5, A-10, and A-21	Single-family	62.17%
В	Two-family (Duplex)	7.87%
CR and C	Medium Density Multifamily	4.14%
D	High Density Multifamily	0.28%
Commercial Districts		
ER and E	Neighborhood Commercial	6.63%
FR, and F	General Commercial	1.16%
Mixed-Use Districts		
MU-1	Low Intensity Mixed-Use	1.15%
Industrial Districts		
I and J	Light and Medium Industrial	10.77%
Special Districts		
CF	Community Facilities	4.46%
PD	Planned Developments	0.09%
Total		100.0%

Source: City of Fort Worth, Planning and Development Department, 2009.



Map 7: Zoning Inconsistency

The zoning inconsistency map identifies properties that have a zoning designation that is not compatible with the City's adopted future land use plan. In recent years, many incompatibly zoned properties were rezoned to an appropriate zoning district in accordance with the City's future land use maps.

Historic Districts

The Historic Stop Six Sunrise Edition and Historic Carver Heights historic districts are located in the Stop Six NEZ. Below is a description of the two historic districts. Each district has applicable historic design guidelines that regulate construction.

Historic Stop Six Sunrise Edition Historic District

Historic Stop Six Sunrise Edition is a district of early 20th century vernacular structures, which celebrates the history and culture of the streetcar development of Fort Worth. Stop Six was a pastoral community located along the old interurban streetcar line. In the Sunrise Edition, as early as 1924, the landscape had a rural character that has historically been occupied, shaped and modified by African American families. The rural landscapes reflect the day-to-day occupational activities of families who engaged in various types of agriculture work such as farming.

There are two periods of significant development within the neighborhood: the era of the streetcar pre-World War II, approximately 1920-1940, and 1950-1970 suburbanization. However, for the purposes of the historic district, the most significant structures are those at least fifty years of age and considered to contribute to the history and development of the neighborhood.

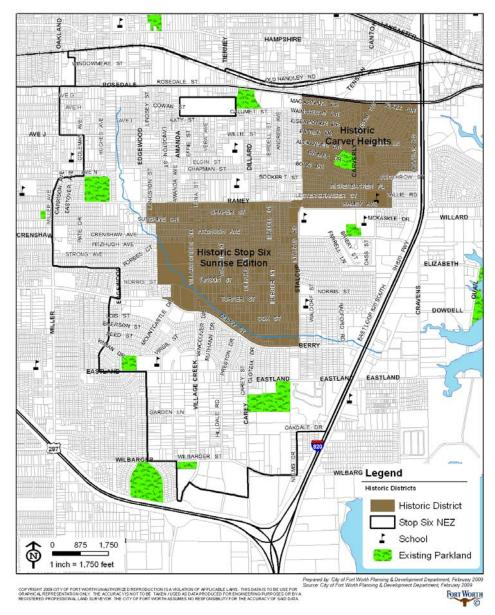
Historic Carver Heights Historic District

The Historic Carver Heights neighborhood was developed by African American professionals. The development pattern of the neighborhood is strongly tied to the cultural significance of the neighborhood as a professional middle-class neighborhood.

Historic Carver Heights is an auto-oriented development. The patterns of development are based on a street pattern favoring the automobile, not the pedestrian. Much of the neighborhood is characterized by curvilinear streets without sidewalks.

Construction in the neighborhood began around 1950. The oldest structure documented in the neighborhood is from 1947, but the era of significance of the district is between 1950 and 1965, when the majority of the houses were built.

Map 8: Historic Districts



Tax-Foreclosed, Surplus, and Brownfield Properties

Based on Tarrant Appraisal District (TAD) data, there are numerous taxforeclosed and surplus properties in the Stop Six NEZ.

Also, several brownfield sites are located within the Stop Six NEZ. The largest brownfield site is located just north of Berry Street at Village Creek Road. A brownfield is a real property with real or perceived environmental contamination that hinders redevelopment.

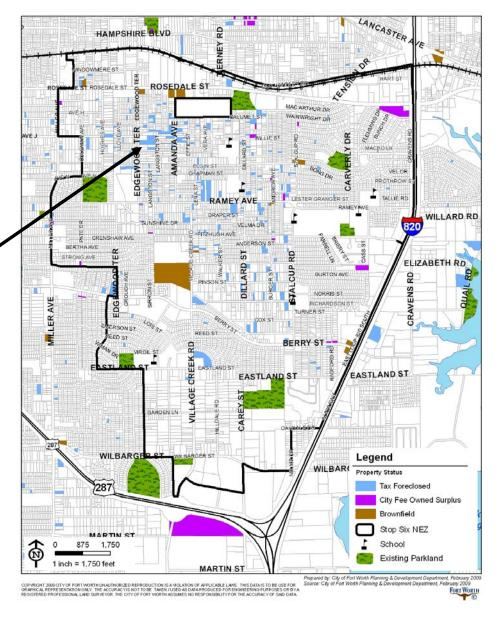
These sites as displayed on the map to the right represent redevelopment opportunities for new single-family housing or commercial developments.

The four surplus properties below total 3.3 acres. As seen the four properties are vacant parcels. The surrounding land use is mainly single-family residential.









Infrastructure

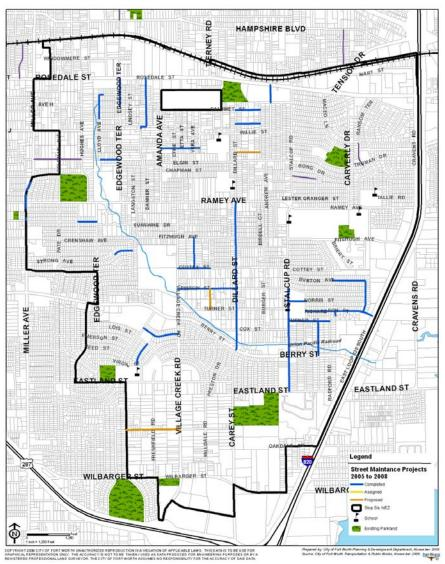
Based on the most recent street assessment from the City's Transportation & Public Works Department, many of the streets located in the Stop Six NEZ were determined to be in excellent or good condition. Some of the streets listed as being in fair or poor condition are scheduled for reconstruction.

Based on observation, some of the sidewalks are in need of repair or new installation.

Many of the existing infrastructure deficiencies can be addressed with future bond programs or other City programs.

The Stop Six NEZ is served by an extensive City water and sewer system as depicted on Map 12. The current system is sufficient to accommodate new residential and commercial development.

Map 10: Street Maintenance Projects, 2005–2008



CRAIG

WILLARD

ELIZABETH

DOWDELL

Map 11: Street Quality and Reconstruction Funding

Map 12: Water and Sewer Lines

TON DR

NORRI

LANCASTER

HARTS

LUE RI

ENS

EASTLAND

Legend

---- Water Lines

School

Sewer Lines

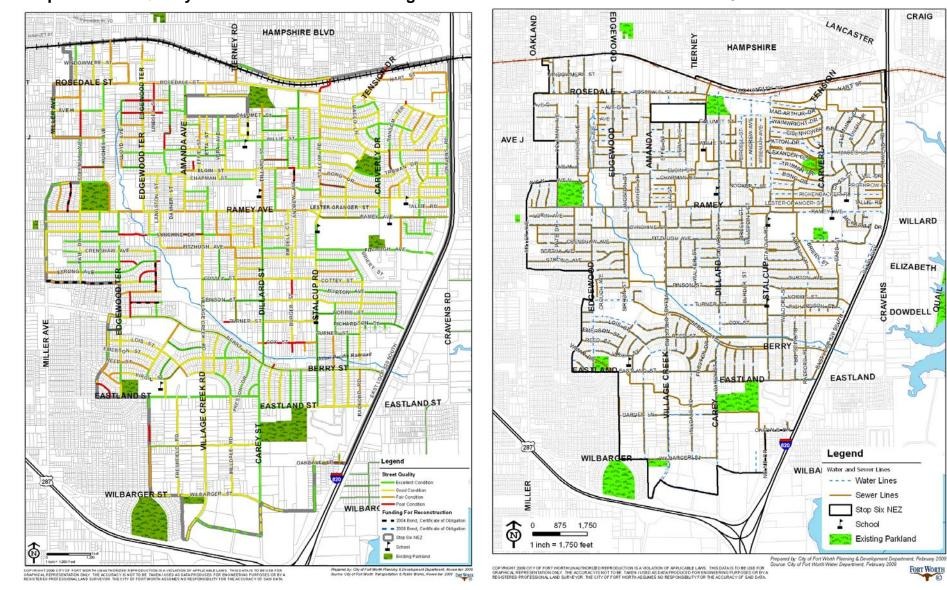
Stop Six NEZ

Existing Parkland

FORT WORTH

WILBA| Water and Sewer Lines

1



Demographic Factors

Housing Units and Population

Most of the houses in Stop Six were built between 1940 and 1959. The housing development pattern in Stop Six parallels the era of racial housing segregation. During the post-segregation years, the Stop Six area saw a decline in home building as African American households had a wider choice of options of where to live. This trend of African American families choosing to live in other parts of Fort Worth and the Metroplex may have played a significant role in the changing demographic profile of the Stop Six neighborhood.

Based on the 2000 Census (census tract level), the population in the Stop Six NEZ area decreased by 2.5 percent to 13,886 persons between 1990 and 2000. This population decline occurred while the citywide population grew 19.6 percent.

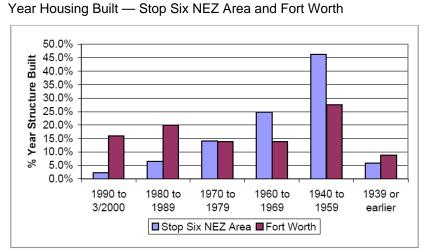
In that same time period, the Stop Six NEZ owner-occupied units decreased by 3.5 percent to 3,001 units which is in contrast to the citywide increase of 19.0 percent. Renter-occupied units increased by 14.9 percent to 1,674 units and outpaced the citywide figure of 12.4 percent. Vacant units in the Stop Six NEZ area decreased by 40.1 percent, which was slightly higher than the citywide figure of 38.8 percent.

Household size decreased within the Stop Six NEZ by .07 percent to 2.89 persons per household between 1990 and 2000. During this time period, average household size actually increased by 3.5 percent to 2.67 percent citywide.

Race, Ethnicity, and Age

At the time of the 2000 Census, the racial and ethnic composition of the Stop Six neighborhood was 81.8 percent African Americans; 8.5 percent Hispanic or Latino; 5.9 percent White; 3.7 percent other races; and less than 1 percent Asian. These percentages reflect the history of the Stop Six neighborhood as a primarily African American community.

When compared to the city overall in 2000, the Stop Six neighborhood was somewhat under-represented in working age adults, while being overrepresented in both children and the elderly population. The 2000 Census



Source: U.S. Census Bureau, 2000.

1990	2000	Percent +/-
14,246	13,886	-2.5%
3,110	3,001	-3.5%
1,457	1,674	14.9%
978	586	-40.1%
3.11	2.89	-0.07%
1990	2000	Percent +/-
447,619	535,420	19.6%
91,755	109,152	19.0%
76,519	85,994	12.4%
26,155	16,019	-38.8%
2.58	2.67	3.5%
	14,246 3,110 1,457 978 3.11 1990 447,619 91,755 76,519 26,155	14,24613,8863,1103,0011,4571,6749785863.112.8919902000447,619535,42091,755109,15276,51985,99426,15516,019

Source: U.S. Census Bureau, 1990 and 2000.

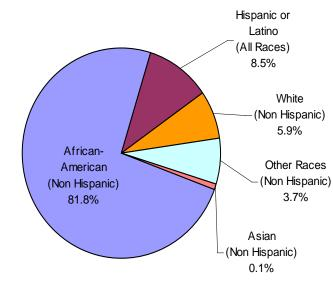
data may suggest that a larger proportion of working age residents choose to leave Stop Six than is true of the city as a whole. The data may reflect a lack of job opportunities near Stop Six, a higher rate of adult incarceration, and/or other factors that affect Stop Six more than the city as a whole.

Children 19 and younger account for 27.8 percent of the population compared to 22.8 percent at the citywide level. Adults age 20 to 64 account for the majority of the population in the Stop Six NEZ area and the citywide level at 50 percent and 59.2 percent, respectively. The Stop Six NEZ area population over 65 years of age accounted for 13.2 percent of the total, compared to 9.5 percent for the city as a whole.

Population Age — Stop Six NEZ Area and Fort Worth

AGE	Stop Six NEZ Area	Fort Worth
Under 5	9.0%	8.4%
5-19	27.8%	22.8%
20-64	50.0%	59.2%
Over 65	13.2%	9.5%

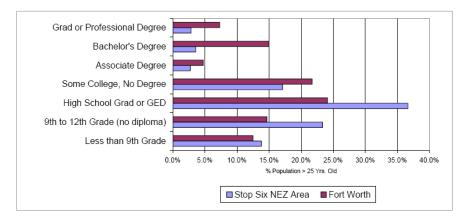
Source: U.S. Census Bureau, 2000.



Racial and Ethnic Composition - Stop Six NEZ Area

Source: U.S. Census Bureau, 2000.

Educational Attainment — Stop Six NEZ Area and Fort Worth (Population 25 Years and Over)



Source: U.S. Census Bureau, 2000.

Education and Occupations

Based on the 2000 Census, 36.6 percent of Stop Six residents have a high school diploma or GED. Approximately 17 percent have some college education but no degree, and 9 percent have either an associate, bachelor's, graduate, or professional degree. Approximately 37 percent of Stop Six residents do not have a high school diploma. The Stop Six figures stand in sharp contrast to the citywide figures for educational attainment. At the citywide level, more persons have a college degree or above and fewer persons have no high school diploma. For Stop Six, the percentage of persons with a high school or GED diploma only is 12.5 percentage points above the citywide figure.

Based on the 2000 Census, a higher percentage of persons residing in the Stop Six NEZ held jobs in production, transportation, and material moving (24.4 percent), and service (18.6 percent) occupations. These percentages were slightly higher than the citywide figures and indicates a primarily working class neighborhood.

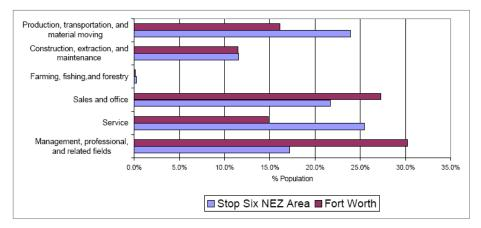
Approximately 18 percent of Stop Six residents worked in management, professional, and related occupations compared to 30.2 percent citywide.

Household Incomes

Based on the 2000 Census, 81 percent of the households in the Stop Six NEZ area have incomes below \$50,000, compared to 65 percent at the citywide level. Approximately 70 percent of Stop Six households have incomes below \$35,000, compared to 48 percent at the citywide level. Approximately 8 percent of the Stop Six households have incomes above \$75,000, compared to 18 percent at the citywide level.

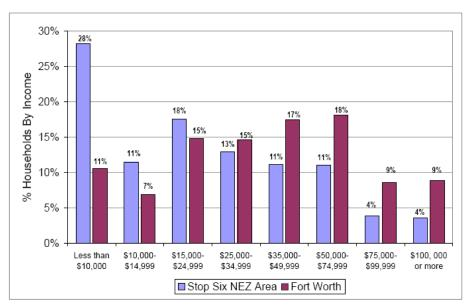
The lower household incomes in the Stop Six area are, in part, related to lower educational attainment of its residents.

Occupations — Stop Six NEZ Area and Fort Worth



Source: U.S. Census Bureau, 2000.

Household Incomes - Stop Six NEZ Area and Fort Worth



Source: U.S. Census Bureau, 2000.

Public Safety

Crime

The crime rate overall in the Stop Six area has remained rather consistent over the past five years. The incidence of Part I crimes in Stop Six slightly decreased between 2004 and 2008. Part I crimes include murder, rape, robbery, aggravated assault, burglary, larceny theft, and auto theft. Part II crimes in the Stop Six area increased by 4.4 percent between 2004 and 2008. Part II crimes are considered less serious than Part I crimes and include ticketed crimes such as simple assault, vandalism, and DWI.

Code Compliance

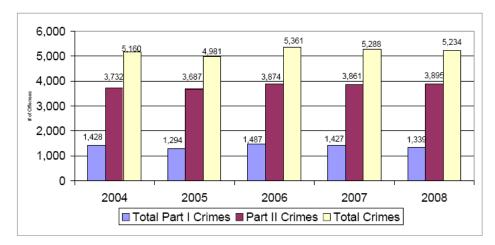
In 2008, a variety of code violations were noted in the Stop Six NEZ, including high grass/weeds, property maintenance, substandard structure, and vehicle violations.

Property maintenance violations include but are not limited to trash and debris. Vehicle violations include junk vehicles, front or side yard parking, and oversize commercial vehicles.

Substandard building violations include vacant and open structures, unlawful occupancies, or owning or controlling a substandard residential or commercial structure. Sheds, carports, and swimming pool barriers are part of this category.

Map 13 displays the locations of code violations in the Stop Six NEZ. Educational programs provided to Stop Six residents about code violations and increased participation in the City's Code Rangers program could help reduce the number code violations in Stop Six.

Crime Trends — Stop Six NEZ Area



Source: Fort Worth Police Department, 2009.

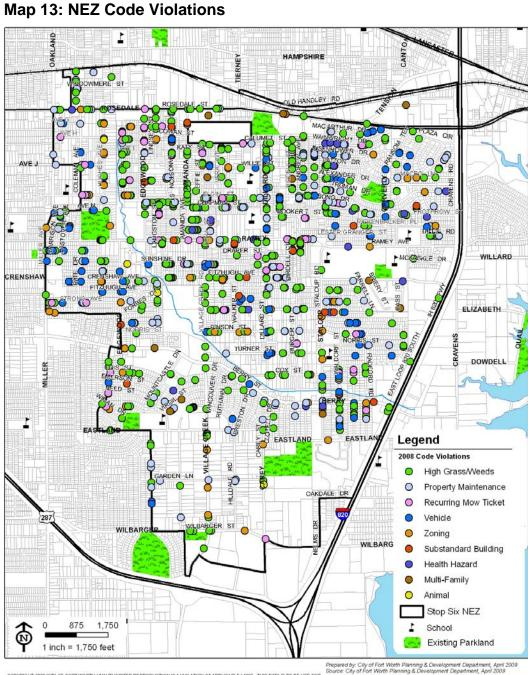
FORT WORTH



Trash strewn along the side of the road is a code violation due to its potential health hazard and unsightly appearance.



The substandard structure and litter make this location a code violation.



COPYRIGHT 2008 CITY OF FORT WORTH UNAUTHORIZED REPRODUCTION IS A VIOLATION OF APPLICABLE LAWS. THIS DATA IS TO BE USE FOR GRAPHICAL, REPRESENTATION ONLY. THE ACCURACY IS NOT TO BE "TAKEN / USED AS DATA PRODUCED OR ENDINEERING PARTICIPACIES OR PAR-REGISTERED FOR DESIGNAL LAWS DUREVISOR. THE CAUGHACY OF FORM YORTH ASSUMES NO REPORTIBILITY FOR THE ACCURACY OF ADD DATA.

Transportation and Access

The Stop Six NEZ area has good access to other parts of Fort Worth and the metropolitan area due to its extensive street network and close proximity to East Loop 820.

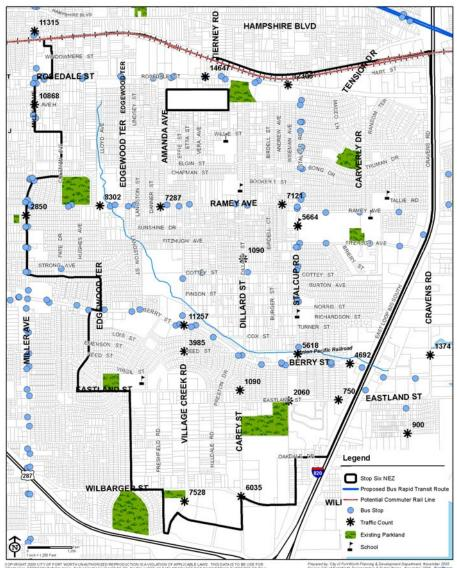
East Rosedale Street is the major east-west street that transverses the NEZ on the north. East Rosedale provides a direct route to downtown Fort Worth and the medical district to the west and the city of Arlington to the east. East Rosedale is a four-lane principal arterial. Street reconstruction is planned for East Rosedale from U.S. Hwy. 287 to Tension. The street reconstruction project is divided into phases, with the Miller Avenue to Stalcup Road segment having an estimated construction start in 2013 and project completion in 2015. As a separate Texas Department of Transportation (TxDOT) project, East Rosedale Street will be reconstructed from Tension to East Loop 820.

Other major east/west streets in the NEZ include Ramey Avenue, East Berry Street, and Wilbarger Street. The major north/south streets are Miller Avenue, Edgewood Terrace, Village Creek Road, and Stalcup Road.

The Stop Six NEZ area is served by the Fort Worth Transportation Authority (The T) with numerous bus stops located throughout the NEZ. The bus route on East Rosedale has an average of 243 daily riders between Miller and East Loop 820.

The Stop Six NEZ area includes proposed bike lanes, as outlined in the City's bicycle transportation plan, "Bike Fort Worth", along Miller, Ramey, and a part of Village Creek. On-street signed bike routes are noted in the plan along Stalcup, Eastland, and a part of Village Creek. The bike plan includes an off-street bike route parallel to Wildcat Branch Creek between Village Creek and East Loop 820.

Map 14: Transportation Features

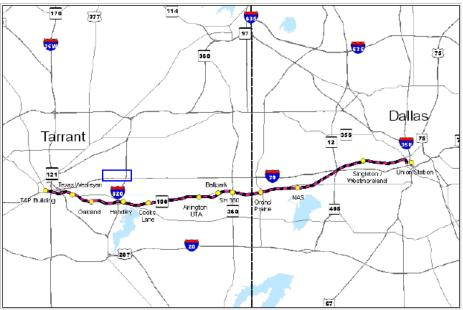


Long-term Transportation Alternatives and Issues

The Union Pacific railroad (UPRR) line, which forms the northern boundary of the Stop Six NEZ, has been identified as a potential future regional commuter rail line by NCTCOG. Commuter rail along or parallel to the UPRR line would increase transportation options for Stop Six residents, provide access to and from the Stop Six NEZ area, and provide a direct route to downtown Fort Worth and the cities to the east—Arlington, Grand Prairie, and Dallas. In addition, the rail line could serve two professional sports facilities in Arlington, the Rangers baseball field (The Ballpark) and the Dallas Cowboys football stadium. For planning purposes, NCTCOG has identified several proposed station locations along the UPRR line including one in or near the Historic Handley Urban Village, which is less than 2 miles from the Stop Six NEZ.

In 2000, the Fort Worth District of the Texas Department of Transportation (TxDOT) initiated an Alternatives Analysis study and National Environmental Policy Act (NEPA) process that included six-miles along the East Loop 820 corridor from Meadowbrook Drive to Interstate Highway 20 (IH 20). The TxDOT study area includes the eastern portion of the Stop Six NEZ. Traffic congestion and safety were major issues to be addressed under the study. During peak hours, traffic congestion occurs on East Loop 820 causing significant delays. Demographic forecasts indicate an increase in population and businesses along East Loop 820, which will exacerbate the problem if no intervention occurs. TxDOT plans to resume the Alternatives Analysis project in order to reanalyze the corridor based on the Mobility 2035 Metropolitan Transportation Plan, the regional transportation plan that is updated every five years.

Map 15: Potential Stations on Proposed UPRR Commuter Rail Line



NCTCOG identified proposed stations along the UPRR line for planning purposes only. The proposed Handley station is not far from the Stop Six NEZ area and will provide another transportation option for Stop Six residents. Source: NCTCOG, 2009.



TxDOT initiated an Alternatives Analysis study on East Loop 820 from Meadowbrook Drive to IH 20. The study addresses congestion and safety on the corridor.

Housing

A diverse housing stock exists in the Stop Six NEZ, with many small wood frame homes and some large brick houses. The majority of the housing is single-family detached including both owner-occupied and rental property. Duplex and multifamily properties also exist in the NEZ.

Census Data

For a historical perspective, the 1990 and 2000 Census housing data for the Stop Six area was examined.

Between 1990 and 2000, the total number of housing units declined by 5.1 percent in the Stop Six area, representing a loss of 284 homes in ten years. Owner-occupied units decreased by 3.5 percent between 1990 and 2000, whereas renter-occupied units increased by 14.9 percent to 217. Vacant units decreased by 40.1 percent, which is partly explained by the loss of the 284 structures noted above.

The majority of housing units in the Stop Six area in 1990 and 2000 were single-family detached (one house not attached to another unit). Between 1990 and 2000, single-family detached housing slightly decreased by less than 1 percent. Single-family attached (one house attached to another unit) housing also decreased at 11.8 percent between 1990 and 2000. Duplexes (2 to 4 units) and multifamily units increased by 65.3 percent and 12.9 percent, respectively.

According to the 2000 Census, close to 76 percent of the single-family detached housing units was owner-occupied and 24 percent was renteroccupied. For single-family attached homes, 55.2 percent were owneroccupied and 44.8 percent renter-occupied.



1950s house with a quality exterior appearance.

	1990		2	000	1990-2000 Change	
Tenure	Number	Percentage	Number	Percentage	Number	Percentage
Owner-occupied	3,110	56.1%	3,001	57.0%	-109	-3.5%
Renter-occupied	1,457	26.3%	1,674	31.8%	217	14.9%
Total occupied (owner + renter)	4,567	82.4%	4,675	88.9%	108	2.4%
Vacant	978	17.6%	586	11.1%	-392	-40.1%
Total housing units	5,545	100.0%	5,261	100.0%	-284	-5.1%

Source: U.S. Census Bureau, 1990 and 2000.

	1990		2	000	1990-2000 Change	
Housing Type	Number	Percentage	Number	Percentage	Number	Percentage
Single-family detached	3,842	84.1%	3,837	82.1%	-5	-0.1%
Single-family attached	76	1.7%	67	1.4%	-9	-11.8%
2-4 units	170	3.7%	281	6.0%	111	65.3%
Multifamily	402	8.8%	454	9.7%	52	12.9%
Mobile home and other	77	1.7%	36	0.8%	-41	-53.2%
Total	4,567	100.0%	4,675	100.0%	108	2.4%

Source: U.S. Census Bureau, 1990 and 2000.

	Owner-	Owner-occupied		Renter-occupied		
Housing Type By Tenure (2000)	Number	Percentage	Number	Percentage	Number	
Single-family detached	2,905	75.7%	932	24.3%	3,837	
Single-family attached	37	55.2%	30	44.8%	67	
2 to 4 units	33	11.7%	248	88.3%	281	
Multifamily	0	0.0%	454	100.0%	454	
Mobile home and other	26	72.2%	10	27.8%	36	

Source: U.S. Census Bureau, 2000.

Permit Data

Between 2002 and 2008, 333 new residential final permits were issued in the Stop Six NEZ according to City records. The majority (230) of these permits, or 69.1 percent, were for single-family detached housing. Sixty-two permits (18.6 percent) were for duplex or townhome projects, and 41 permits (12.3 percent) were for a multifamily senior housing project.

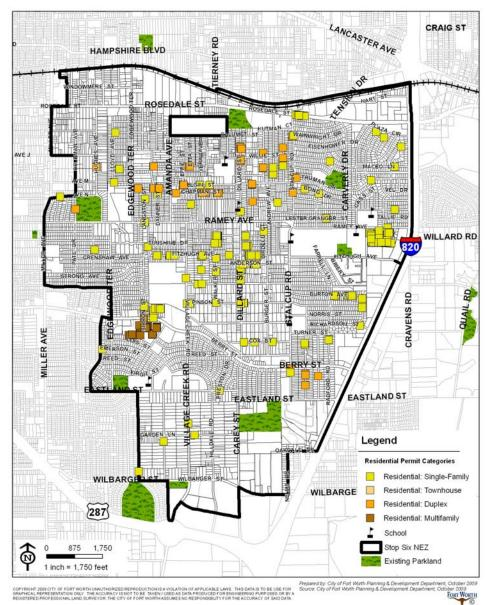
Residential Type	2002/ 2003	2004/ 2005	2006/ 2007	2008	Total	Percent
Single-family	52	84	86	8	230	69.1%
Duplex and Townhomes	0	6	55	1	62	18.6%
Multifamily	41	0	0	0	41	12.3%
Total	93	90	141	9	333	100%

Source: City of Fort Worth, Planning and Development Department, 2009.



The Ramey Place Addition subdivision, built between 2003 and 2006, is one of the newer subdivisions in the Stop Six NEZ.

Map 16: Residential Permits



North Texas Real Estate Data

The single-family housing market data from North Texas Real Estate Information Systems, Inc. (NTREIS) indicates 86 houses were sold in 2008. The average number of days on the market was 100, with a median sales price of \$26,054. Housing sales prices ranged from \$5,500 to \$110,000.

On average, Stop Six NEZ homes sold at 91 percent of the in list price on average, which was lower than the citywide ratio of 96.7 percent.

NTREIS data for May 2009 lists 42 properties on the market. The average list price is \$56,304, which represents an average sales price per square foot of \$47.96. The average size of the 42 properties is 1,174 square feet.

Tarrant Appraisal District Data

In 2009, the Tarrant Appraisal District (TAD) listed approximately 4,226 parcels as single-family. The median age of the single-family housing stock is 49 years and the median year built is 1959.

Eighty-six parcels are listed as duplex properties and are mostly located north of Ramey Avenue. In recent years duplex properties have increased. Five parcels are listed as multifamily. The median year built of the duplex and apartment properties is 1982 and 1979, respectively.

Approximately 1,254 parcels covering 409.9 acres are listed as residential vacant according to TAD data. These vacant parcels provide opportunities for quality infill development.

Some of the new single-family infill housing has met with dissatisfaction from area stakeholders due to their small size and architectural character that is not compatible with existing neighborhood houses. An example is the single-family houses that were built between 2004 and 2008 on Anderson and Carol streets. Based on TAD data, the houses are rental properties with market values in the \$68,000 range. Many stakeholders expressed concerns about the small size and architectural features of these properties.

2008 Housing Market Data	Stop Six NEZ Area	Fort Worth
Average Sales Price	\$36,354	\$151,580
Median Sales Price	\$26,054	\$116,000
Average Square Footage	1,211	3,191
Average Sales Price Per Sq. Ft.	\$30.02	\$47.00
Ratio of Sales Price to List Price	91.0%	96.7%
Average Days on the Market	100 days	84 days

Source: North Texas Real Estate Information Systems, Inc. and Downtown Fort Worth, Inc., 2009.



The controversial small houses were built on Carol and Anderson streets. The identical houses are approximately 1,233 square feet.

Map 17 displays the larger residential projects constructed since designation of the NEZ in 2001. Below is a description of each project.

The *Ramey Place Addition* is located on Ramey Avenue west of East Loop 820. The subdivision includes 61 lots for single-family houses. The initial builder was KB Homes. Based on TAD data, the average house size is approximately 2,009 square feet with market values ranging between \$70,000 and \$147,600.

Edgewood Terrace is a small single-family infill development located on East Berry Street in the Eastcrest Addition subdivision. Twelve houses were built between 2002 and 2006. A few vacant lots remain. Based on TAD data, the average house size is approximately 1,252 square feet with market values ranging between \$83,500 and \$95,200.

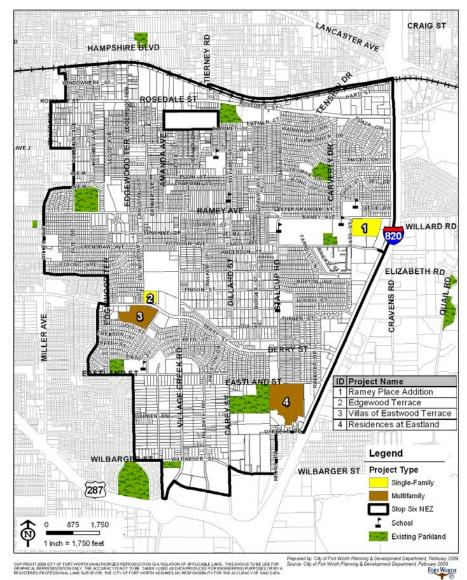
Villas of Eastwood Terrace is a senior housing complex located on East Berry Street. Built in 2002, the housing complex has forty buildings that house 4 units per building, for a total of 160 units. The housing complex is open to senior citizens aged 55 years or older.

The *Residences at Eastland* is a multifamily project located on Eastland Street just west of East Loop 820. The project was completed in the summer of 2009 and has 146 units at low and moderate-income and market rates.



Ramey Place Addition.





Retail, Commercial, and Industrial

Few retail and neighborhood commercial businesses exist in the Stop Six NEZ. Most of the retail and commercial properties consist of small strip shopping centers located at key intersections.

Warehouse and industrial properties are located mostly north of East Rosedale and adjacent to the East Loop 820 service road from roughly Ramey Avenue on the north to Wilbarger Street on the south.

According to TAD data, the majority (67.3 percent) of the commercial properties were built before 1979; 12.2 percent between 1980 to 1989; 6.8 percent between 1990 to 1999; and 4.7 percent between 2000 and 2007.

Between 2002 and 2008, only seven final permits were issued in the Stop Six NEZ for retail and commercial projects (see table below).

Commercial Permits Issued From 2002—2008 (#)	Year Built	Square Feet
Fast Food and Other Restaurant (1)	2006	800
Medical Facility & Office (1)	2005	4,150
Office (2)	2002 & 2006	350
Warehouse (2)	2006 & 2007	5,444 & 9,876
Washateria (1)	2003	Unknown
Total Projects (7)		20,620

Source: City of Fort Worth, Planning and Development Department, 2009.





The above strip shopping center, located at East Berry Street and Stalcup Road, is typical of the shopping centers in Stop Six.

SWOT Analysis

The following SWOT (Strengths, Weaknesses, Opportunities, Threats) analysis is an update of the 2001 analysis. Many of the issues from 2001 still exist in 2009.

Categories	Strengths	Weaknesses	Opportunities	Threats
Business/ Entrepreneurship & Redevelopment Potential	 Resilient entrepreneurs and businesses. Affordable vacant land. 	 Lack of business loans. Residents' spend dollars outside neighborhood. Too many mobile home industries. Low incomes compared to city as a whole. 	 City incentives to attract businesses. Marketing efforts of South- east Fort Worth, Inc. Low cost business training from the City's Business Assistance Center (BAC). 	 Local and national economic slow- down. Redlining from in- surance, bank, and fast food delivery businesses.
Workforce & Education	 Abundant workforce. Nearby schools & Tarrant County College's Fort Worth Opportunity Center (FWOC) job training facility. 	 The FWOC is not well publicized. Low-skilled workforce. Lower percentage of college graduates. 	 Increased capacity of the FWOC. 	 Statewide school funding level.
Quality of Life & Housing	 Quality schools. Many churches. Rich history that many take pride in. Diverse population (age and income). Access to medical care from the JPS Clinic on Stalcup. Boys and Girls Club & YMCA. 	 Lack of community involvement by newer residents. Insufficient Police visibility and protection. Absentee residential and commercial owners. Slumlords. Run down apartments and houses. Lack of youth activities. 	 Close proximity to summer youth programs at Texas Wesleyan University (TWU). Affordable housing poten- tial. 	 Arbitrary demolition of older historic houses. Predatory lending establishments. Drug dealers. Negative image of Stop Six.
Infrastructure & Transportation	 Good connectivity with several arterial and many neighborhood streets. Served by The T. Excellent access to major freeways. 	 Aged and deteriorated neighborhood streets. 	 East Rosedale improvements and East Loop 820 Alternatives Analysis projects. Commuter rail potential on or adjacent to the UPRR. 	 Federal and local budget constraints limit timely repairs and rebuilding of infrastructure.

IMPROVEMENT STRATEGIES AND IMPLEMENTATION

Vision Statement	34
Guiding Principles	34
Target Area Redevelopment Concepts East Rosedale and Amanda Avenue "Heritage Row" Berry Stalcup Urban Village East Loop 820 Vacant Parcel and Ramey Avenue Infill Housing and Other Development Opportunities	36
Stakeholder Preferred Projects Types	44
Stakeholder Unsupported Project Types	45

Vision Statement

By the year 2020, Historic Stop Six Empowerment Coalition (HSSEC) envisions the rebirth of the Stop Six area by building partnerships that effectively promote mixed-use development in appropriate locations, a diverse and well-maintained housing stock, and business development with a focus on quality neighborhood retail and commercial services.

Guiding Principles

The Stop Six NEZ Plan update is based on the following guiding principles:

Principle 1: Use the City's Comprehensive Plan for guidance on future redevelopment.

The Comprehensive Plan is the City's official guide for making decisions about growth and development. The plan is updated annually to ensure its information, policies, and programs are relevant and up to date, including updates to the City's future land use maps. Building strong neighborhoods is part of the mission of the Comprehensive Plan.

HSSEC is encouraged to work with their Council representative to update the Comprehensive Plan's future land use map for Stop Six, as needed.

Principle 2: Rehabilitate older single-family houses that are in disrepair but salvageable, and promote quality new infill housing projects.

Within the Stop Six NEZ area, there is a diverse mix of housing types by age, size, style, and other factors. While some of the older houses appear to be well maintained, others are in disrepair. The houses in disrepair should be considered for rehabilitation if salvageable.

Due to a large supply of vacant land in Stop Six, infill housing projects currently occur on a sporadic and random basis. Some of the infill housing projects have met with dissatisfaction by stakeholders due to their small home size and monotonous architectural style.

New infill housing projects that seek NEZ incentives will be required to adhere to design standards intended to achieve housing that is more sus-



Dilapidated structures and a large inventory of vacant land are opportunities to construct quality infill housing in the Stop Six NEZ.



The Residences at Eastland, a 146 unit apartment complex, is a good example of a quality housing project constructed on vacant land in the Stop Six NEZ. NEZ incentives were part of the project's financing.

tainable and architecturally compatible with the existing housing stock. For projects that are not seeking NEZ incentives, the base zoning standards will apply, but—while not a requirement—consistency with the design guide-lines starting on page 47 is strongly encouraged.

Principle 3: Promote high density mixed-use development in appropriate locations like Mixed-Use Growth Centers.

Two Mixed-Use Growth Center designations are located within the Stop Six NEZ. One is located adjacent to East Loop 820 from Ramey Avenue (north) to Fitzhugh (south), and the other is along East Berry Street from Village Creek (east) to Edgewood Terrace (west).

The Mixed-Use Growth Center designations are intended to guide and facilitate redevelopment by encouraging high density mixed-use development with a pedestrian orientation.


Principle 4: Promote diversity.

Residents in the Stop Six NEZ want to become a diverse neighborhood with a mix of quality neighborhood serving commercial and retail businesses, a mix of household incomes, and racial and ethnic diversity.

Principle 5: Retain awareness of, and links to, the rich cultural heritage of Stop Six.

Dating back to the late 1800s and early 1900s Stop Six is one of the earliest African American settlements in Fort Worth. The first known African American settler, Amanda Davis, arrived in 1896 and purchased a 1-acre tract of land on what is currently Amanda Avenue. The neighborhood was originally known as Cowanville after Alonzo and Sarah Cowan, who purchased three acres in the area in 1902. The name Stop Six came from the old Interurban rail line that ran between Fort Worth and Dallas. Cowanville residents got off the interurban train at the sixth stop, hence the name Stop Six.

As the community developed, its African American heritage was celebrated in the names of Stop Six neighborhoods, streets, and public facilities. Examples include the Carver Heights neighborhood, which was named after George Washington Carver, a former slave and scientist; Dunbar Street and Dunbar High and Middle schools, named for poet Paul Laurence Dunbar;



High density mixed-use development is recommended for the two Mixed-Use Growth Centers in the Stop Six NEZ.



The Stop Six name originated from the neighborhood being the sixth stop on the old Interurban Train line that ran between Fort Worth and Dallas.

Duke Ellington Drive, after the jazz great; Bunche Park, after Dr. Ralph Bunche, the first African American winner of the Nobel Peace Prize; and Cavile Place public housing, which was named after James A. Cavile, a local African American who helped establish the first public schools in Tarrant County for African American children during the 1800s.

As the Stop Six NEZ is redeveloped, effort should be made to retain and promote the neighborhood's heritage.

Target Area Redevelopment Concepts

In many instances, central city redevelopment projects can take a number of years to complete. Progress usually occurs incrementally. That is the case for the Stop Six NEZ. Some redevelopment has occurred since the NEZ designation in 2001. However, much improvement to the area is still needed.

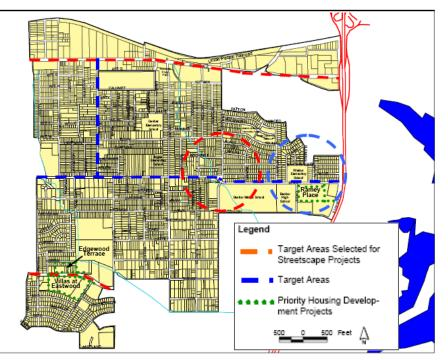
Map 19 highlights the target areas from the 2001 Stop Six NEZ plan. The housing projects listed on the map are complete or close to build-out, but the recommended improvements along the targeted streets have not yet oc-curred.

In order to maintain continuity with the 2001 plan, many of the target areas from the 2001 plan are carried forward in the updated NEZ plan. The updated NEZ plan will build on the ideas generated in 2001 and expand on those redevelopment concepts where needed.

For the updated plan, the following target areas are recommended. On the following pages, each target area redevelopment concept is presented with a list of initial implementation steps.

- ◊ East Rosedale and Amanda Avenue Area ("Heritage Row")
- ◊ East Berry Street
- ◊ East Loop 820 Area (Future Planned Shopping Center) and Ramey Avenue
- \diamond Infill Housing

Map 19: NEZ Target Areas, 2001



The map above identifies the target areas from the 2001 Stop Six NEZ Plan.

East Rosedale and Amanda Avenue ("Heritage Row")

The property along East Rosedale Street between Andrew Avenue and Amanda Avenue has redevelopment potential due to several vacant lots and older dilapidated structures located on the south and north sides of East Rosedale. Also, the Fort Worth Housing Authority (FWHA) has tentative plans to redevelop Cavile Place, a public housing complex that was built in 1954 and occupies 26.58 acres on the south side of East Rosedale. On the north side of East Rosedale is the Union Pacific rail line, which has been identified by NCTCOG as having commuter rail potential. Older auto related businesses adjacent to the Union Pacific railroad on the north side of East Rosedale Street could be redeveloped. In addition, the City of Fort Worth plans to reconstruct East Rosedale Street in the future. The above factors make the area a good candidate for a redevelopment initiative.

A unique redevelopment opportunity exists along Amanda Avenue, which terminates at East Rosedale Street on the north and Ramey Avenue on the south. The recommendation for Amanda Avenue is to transform it to a heri-tage row between East Rosedale to Katy Street. These two street names— Amanda and Cowan—are from two early African American families that settled in the area in the late 1800s and early 1900s. The history of the area could be told within sidewalk placards, heritage markers, and/or other elements of the built environment similar to the streetscape improvements in the Evans & Rosedale Urban Village.

Land uses could include renovated existing and relocated small "shotgun houses" that could be used by local non-profit organizations, small "Mom & Pop" establishments like a restaurant, and an artist venue similar to the city of Houston's "Project Row Houses" project. Project Row Houses was created in 1993 as a means to help revitalize Houston's depressed Third Ward neighborhood. The project uses old wood frame shotgun houses as rental space for artists to showcase their art. The shotgun houses are leased on a short-term basis which creates a rotating artists venue. Festivals and others events are held which brings visitors and revenue to the Third Ward neighborhood. Similarly, Magazine Street in New Orleans includes renovated shotgun houses being used as art shops.

The proposed Amanda Avenue Heritage Row would be supported by Stop Six residents and visitors alike, similar to Houston's Third Ward, the project has the potential to transform what is now a blighted area to one with active, productive land uses. A community garden is recommended for one of the vacant lots along Amanda Avenue. The produce could be purchased by nearby restaurants and residents. Along East Rosedale, a new covered bus stop facility with seating is recommended to replace the uncovered locations that currently exist. Pedestrian walkways are envisioned that connect Amanda Avenue Heritage Row to a redeveloped Cavile Place and other nearby uses, as well as to a new transit facility on East Rosedale Street is recommended. In keeping with the unique heritage of the proposed Amanda Avenue Heritage Row site, The T could consider developing a unique and colorful transit plaza at this location.

Initial Implementation Steps — Amanda Avenue

Activity	Project Partners
Purchase vacant lots along Amanda Avenue between East Rosedale and Cowan Street.	SEFW, Inc. and HSSEC
Work with the FWHA to maximize connec- tivity between a redeveloped Cavile Place and the Heritage Row site.	FWHA, the City, SEFW, Inc., and HSSEC
Work with The-T to develop a new enhanced bus facility on the south side of East Rose- dale that includes pedestrian connections to nearby land uses and the Heritage Row site.	The City, The T, HSSEC, and Stop Six residents
Include streetscape elements as part of the East Rosedale reconstruction.	The City, the County, NCTCOG, and HSSEC
Research the City of Houston's "Project Row House" project, and perhaps New Orleans's Magazine Street.	HSSEC and the City
Develop a redevelopment plan for Amanda Avenue Heritage Row and consider creating a TIF district to raise revenue to pay for needed infrastructure improvements.	The City and HSSEC

City of Fort Worth (The City), Fort Worth Housing Authority (FWHA), Fort Worth Transportation Authority (The T). Historic Stop Six Empowerment Coalition (HSSEC), North Central Texas Council of Governments (NCTCOG), Southeast Fort Worth, Inc. (SEFW, Inc.), Tarrant County (The County).

Amanda Avenue "Heritage Row" Concept









The Amanda Avenue "Heritage Row" concept would replace current underutilized properties as shown in the pictures to the far left with active uses that include small "Mom and Pop" businesses, nonprofits, and an artists colony similar to Houston's "Project Row House" development. Streetscape improvements would include pedestrian lights with banners on both the west and east side of the street with prominent and decorative crosswalks that connect to a redeveloped Cavile Place housing complex. New redevelopment projects that front East Rosedale and a new public transit facility is recommended.



Houston's Project Row House utilized old shotgun houses to create an artist colony in its Third Ward neighborhood. Source: Project Row House website http://projectrowhouses.org/.



Older homes in Louisville, KY have been renovated for neighborhood serving businesses. Source: City of Fort Worth, Planning and Development Department.

Berry/Stalcup Urban Village

The eastern segment of East Berry Street between East Loop 820 and Stalcup Road has been designated an urban village by the Fort Worth City Council. The Berry/Stalcup Urban Village is envisioned as a neighborhood-scale community of higher density mixed-use developments with a strong pedestrian focus. To facilitate mixed-use development, the urban village was rezoned to a Low Intensity Mixed-Use (MU-1) district. MU-1 zoning allows residential, commercial, and institutional uses to occupy the same building, lot, or development. Building setbacks are minimal in order to promote pedestrian access and better business visibility. Buildings are allowed to be up to 3 stories in height, but can be 5 stories if certain residential and open space requirements are met. The City's Urban Village Development Program recommends pedestrian-oriented streetscape improvements for the Berry/Stalcup Urban Village.

Currently, the Berry/Stalcup Urban Village has few active uses, making its overall appearance one of desolation. Two vacant gas stations occupy the eastern edge of the urban village, and several vacant tracts of land add to the dramatically underdeveloped look of the area. The current active land uses include a church, a car wash, a few small businesses, and an older strip shopping center located on the western edge of the village that houses small fledgling businesses.

In December 2007, the Fort Worth City Council adopted the Berry/Stalcup Urban Village Master Plan. The master plan recommended higher density mixed-use projects with a pedestrian orientation and a linear park located along Wildcat Branch Creek that forms the northern border of the village. Strategies suggested in the master plan include removing the existing vacant and blighted structures, improving the appearance of the vacant parcels, ensuring quality and well-designed redevelopment projects, effectively marketing the village, and ensuring an appropriate tenant mix.

Regarding the vacant parcels, the City of Philadelphia "Reclaiming Vacant Lots" program is a model for effective strategies to stabilize and improve the appearance of urban vacant lots that often become locations for debris and criminal or other detrimental activities. The program aims to reclaim vacant parcels by cleaning the lots and greening them with plants and trees. The vacant lot is then secured with an attractive fence or left open for seating areas, or other public uses, such as community gardens. The vacant parcels in the Berry/Stalcup Urban Village could benefit from the strategies outlined in the Philadelphia program.

Another redevelopment project on East Berry Street is the proposed Greater Mt. Tabor Christian Center church "Hope Springs Village" project. Hope Springs Village is proposed as a mixed-use village that would include single-family houses, a linear park, a special events center with office and retail uses. The Hope Springs project is currently on hold due to the slowdown in the economy. Greater Mt. Tabor plans to resume the project at some point in the future.

Initial Implementation Steps — Berry/Stalcup

Activity	Project Partners
Market the urban village to prospective developers.	SEFW, Inc., The City. and HSSEC
Work with the City's Parks and Commu- nity Services Department to develop plans for a linear trail along Wildcat Branch Creek in the urban village area, with a pedestrian and bicycle connection ultimately to the shoreline of Lake Arling- ton.	The City, HSSEC, and Greater Mt. Tabor Church
Seek funding sources to develop a linear trail along Wildcat Branch creek.	The City's PACS and Planning and Devel- opment departments.
Research the City of Philadelphia's "Reclaiming Vacant Lots" program for strategies to improve the vacant lots lo- cated in the urban village.	The City, HSSEC, and urban village property owners
Identify funding for streetscape improve- ments in the urban village, ideally in con- junction with a private mixed-use devel- opment.	The City

City of Fort Worth (The City), Fort Worth Housing Authority (FWHA), Fort Worth Transportation Authority (The T). Historic Stop Six Empowerment Coalition (HSSEC), Southeast Fort Worth, Inc. (SEFW, Inc.).

Berry/Stalcup Urban Village

The urban village conceptual redevelopment plan recommends most of the property be redeveloped into mixed-use and commercial/retail uses. The plan calls for streetscape elements such as pedestrian lights, street trees, and prominent crosswalks (see example rendering below.) A linear walking and bike trail is proposed along Wildcat Branch Creek which forms the northern border of the village.

For a complete list of recommendations, refer to the Berry/Stalcup Urban Village Master Plan, at the City's website: www.fortworthtexas.gov/ planninganddevelopment.







East Loop 820 Vacant Parcel (Potential Neighborhood Shopping Center) and Ramey Avenue

A vacant 4-acre tract of land that is located south of Ramey Avenue adjacent to East Loop 820 is prime real estate that is accessible from Fitzhugh Avenue and visible from East Loop 820. The site is south of the Chase Bank and adjacent to another vacant tract of land. The property's taxable appraised value was \$300,000 at the time this plan was written.

Based on input from SEFW, Inc., the site is being marketed to national chain retailers for neighborhood commercial and retail uses. Sought-after service businesses include medical office (dentists and doctors), attorneys, and financial services. A fully developed site will serve residents of the Stop Six neighborhood but would have the potential to attract patrons from outside the neighborhood, especially those traveling on East Loop 820.

The Ramey Place subdivision and other housing is in close proximity to the site. To promote pedestrian access to the development, the design of the shopping center should include pedestrian walkways linking the site to the adjacent neighborhood, as well as other Smart Growth features.

Currently, Ramey Avenue serves as a gateway to the Stop Six neighborhood. Visual improvements at Ramey and East Loop 820, as well as westward along Ramey Avenue are desired by the neighborhood. Visual enhancements could include:

- ♦ A gateway feature at Ramey Avenue and East Loop 820.
- More street light banners along Ramey Avenue with an education focus to highlight Dunbar High School and the elementary school located on the north side of Ramey Avenue.
- ♦ Install pedestrian lights as funding becomes available.
- Develop a plan and cost estimates to place the overhead utility lines underground as funding becomes available.



Ramey Avenue serves as a gateway to the Stop Six Neighborhood. Improvements desired by the neighborhood to visually enhance the corridor include relocating overhead utility lines underground, installation of pedestrian lights, and public art features.

Initial Implementation Steps — Loop 820 Parcel

Activity	Project Partners
Continue marketing the 4-acre vacant tract of land to quality neighborhood-serving retail and commercial uses.	SEFW, Inc.
Include pedestrian walkways and other Smart Growth features in the design of the future shopping center.	The City and HSSEC
Determine the cost and process to bury overhead utility lines.	The City, SEFW, Inc., and HSSEC
Develop a citizen beautification commit- tee to identify and implement beautifica- tion projects for the Ramey/East Loop 820 gateway and Ramey Avenue.	HSSEC, SEFW, Inc.

City of Fort Worth (The City), Fort Worth Housing Authority (FWHA), Fort Worth Transportation Authority (The T), Historic Stop Six Empowerment Coalition (HSSEC), Southeast Fort Worth, Inc. (SEFW, Inc.).



4-Acre Parcel – Potential Neighborhood Shopping Center Site

The above vacant tract of land is approximately 4.08-acres in size. The site could accommodate several smaller reputable neighborhood-serving retail and commercial uses.



The conceptual site plan above is an illustration of the type of structures (commercial and retail) that could be placed on the 4-acres vacant tract of land.

Infill Housing and Other Development Opportunities

Based on current City and Tarrant Appraisal District data, approximately 658 acres of land in the Stop Six NEZ are vacant. Approximately 410 of those vacant acres are residential, with acreage divided among 1,254 parcels. Many of the vacant parcels are located adjacent to existing single-family houses, making the Stop Six NEZ well suited for quality infill housing projects.

In addition to vacant properties, Map 20 displays 146 underutilized properties that may have redevelopment potential based on the ratio of the property's improvement value to its land value. A ratio value of 1 and below indicates the value of the structure is lower than the land value. A low value structure makes the site or parcel less costly to redevelop. The table below lists the improvement to land value ratios and the number of parcels in each redevelopment potential category in the Stop Six NEZ. A complete list of these properties (high to moderate to low) is located in Appendix D.

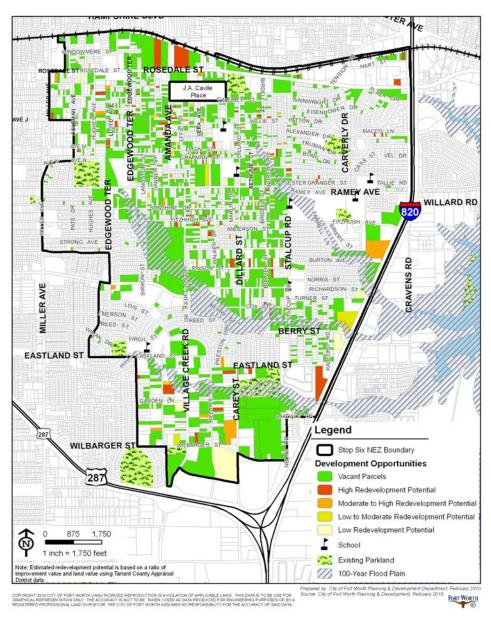
Redevelop	ment Potential	Ratio	Parcels
	High	.01 to .25	73
	Moderate to High	.251 to .50	21
	Low to Moderate	.51 to .75	18
	Low	.751 to 1	34

Initial Implementation Steps—Infill Housing

Activity	Responsible Party
Work with City's HED Dept. to effectively market	The City (Housing
infill sites to prospective developers. Example	and Economic De-
activities could include attendance at developer	velopment Depart-
trade association meetings and convening periodic	ment (HED)),
(e.g., annual) information meetings with develop-	SEFW, Inc., and
ers.	HSSEC

City of Fort Worth (The City), Historic Stop Six Empowerment Coalition (HSSEC), Southeast Fort Worth, Inc. (SEFW, Inc.).

Map 20: Vacant and Underutilized Properties





The pictures on this page represent some of the stakeholders' preferred project types. The mixed-use development above and the Publix grocery store (lower right picture) with upper level nonretail uses are appropriate development types for the Berry/Stalcup Urban Village. A neighborhood grocery store similar to the ALDI store below would be appropriate for the vacant tract of land (4.08 acres) adjacent to East Loop 820.



Stakeholder Preferred Project Types		
Grocery Store	Movie Theater	
Office Supply	Gymnasium/Recreation/ Community Center	
Deli Shop	Artist Studio/Gallery	
Coffee House	Book Store	
Donut/Bakery Shop	Gift/Collectibles/Card Shop	
Ice Cream Parlor		
Restaurants with Outdoor Dining		
Cleaners		
Florist		
Hair/Nail Salon		
Music/Movie Store		



Stop Six Neighborhood Empowerment Zone Plan



Example check cashing business.

The pictures on this page are examples of projects that would not be supported by Stop Six stakeholders. The table to the right is a list of stakeholder unsupported project types.

Although stakeholders would not support these projects, all projects presented for NEZ incentives will be evaluated on a case by case basis and assessed based on the City's Comprehensive Plan and zoning regulations.

Stakeholder Unsupported Project Types		
Residential Uses		
Section 8 Apartment complexes (maximum 20% units as Section 8 eligible)	Duplexes	
Public and Civic/Health Care Facilities		
Blood Bank		
Commercial Uses		
Automotive related uses (detail, tire shops, car washes)	Liquor or package stores	
Mobile or industrial home sales offices	Pawn shops	
Gun stores	Sexually oriented businesses	
Vehicle sales (automobiles)	Check cashing stores	
Industrial or Other Uses		
Chemical-oriented businesses	Taxi stands	



Example auto related business.



Example duplex property.

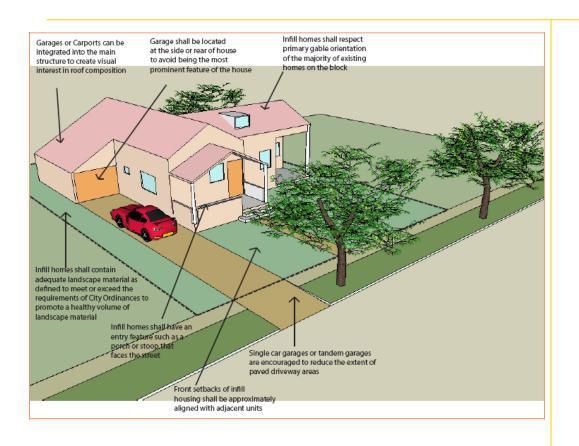
DESIGN GUIDELINES

Single-Family Residential Development Design Guidelines	47
Multifamily Residential Development Design Guidelines	51
Commercial Development Design Guidelines	54
Industrial Development Design Guidelines	57

Intent of Single-family Residential Development Design Guidelines

These residential design guidelines promote sustainable development by encouraging energy efficient features in the design of homes, while ensuring compatibility with the neighborhood and an overall positive impact on the Stop Six area. The guidelines have responded to climate by suggesting climate control options, while also making use of climatic features in the design. The guidelines will encourage infill development projects that respect the scale and massing of adjacent homes, while allowing variations in house types that will add to the visual character of the neighborhoods of Stop Six. These guidelines are not intended to create strict restrictions or economic hardships on Neighborhood Empowerment Zone applicants. Rather, the intent is to ensure that projects receiving NEZ incentives reflect the most positive attributes of existing homes in the area.

The sample house graphic shown below depicts some of the key characteristics that are recommended in the design guidelines and how they might be applied to residential infill projects. The sample home is intended as an example only, since the guidelines are sufficiently flexible to allow for many design options.





Infill homes should contribute positively to the character of residential neighborhoods in Stop Six.

SITE PLANNING



Building location on the lot should be carefully located with respect to adjacent units in the block to allow sunlight and fresh air into the unit.



The main entry should be visible from the front to provide an active relationship with the street and to ensure improved visibility of street activity.



Infill homes should align with front setbacks of adjacent properties to strengthen the existing rhythm of the street.



Wall planes of infill homes should be parallel to the lot lines. Infill homes should not be placed at odd angles to the street and adjacent structures.



Planting strips on the front side should be wide enough to sustain healthy tree growth.



Variety of landscape plants and materials in front yard is highly encouraged. Trees should be planted in the front yard to help cool the property in summer.



Main entries should be directly linked to the public sidewalk via a paved walkway (where possible).



The building form should be compatible with the scale and mass of adjacent homes on the block.

BUILDING DESIGN



Infill buildings should make good use of natural light. Building design should bring daylight into the house to increase energy efficiency, instead of depending on artificial lighting in day time.



The larger windows should be mostly located on the north and south sides of the structure. Glazing on the west side should be minimized when not serving as the primary façade and/or low UV windows should be used.



Windows should be located to take advantage of prevailing wind direction to sustain cross ventilation. Windows should be protected from direct sunlight by eaves or other features.



Windows should be carefully placed on the sides of a home to create visual interest and protect privacy of adjacent and subject unit.



Carports should be integrated into the architecture of a structure, such as a porte cochere. The garage or carport roof is encouraged to integrate with overall roof form of the house.



The garage should be placed at the side or rear of the home. Placement of a garage along the front façade is highly discouraged.



For a house on a corner lot, the garage should be located on minor street and the main entry on major street. Placement of the garage and main entry on the same side of a corner lot is discouraged.



Infill building design should blend with the architectural styles of adjacent units and existing historic districts.

ARCHITECTURAL FEATURES



Architectural features such as dormers, porch columns, and railings should be proportionate to the building structure.



The size and position of dormers and chimney should match with scale and façade elevation of the home.



The color of window frames and sashes should compliment the texture and color of the wall.



Fencing must allow unobstructed visibility of the front entrance to promote visual surveillance and aid in crime prevention.



Entry porches and porticoes in twostory homes should be one story to relate to the scale of overall structure.



Reflective or tinted glass and opaque sheets for windows are discouraged.



Lighter colors and solar reflective

coatings on roofs is highly encour-

aged to improve energy efficiency

on roofs is discouraged.

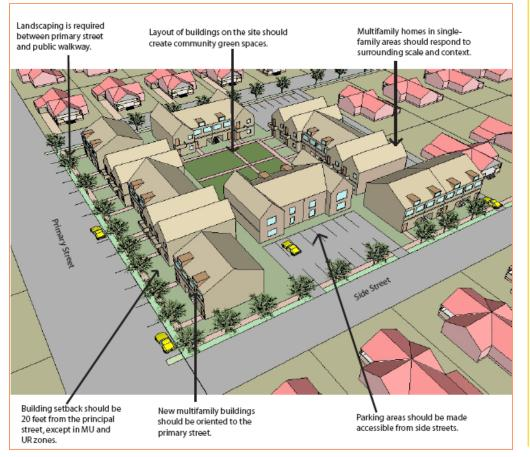


Roofs of infill housing units should be of simple form and have wide eaves to protect windows and and reduce utility costs. Dark colors walls from the elements.

Intent of Multifamily Residential Development Design Guidelines

These multifamily design guidelines promote safe, high quality multifamily projects in the Stop Six area. The guidelines will encourage multifamily development projects to be attractive, durable, easily maintained structures and grounds that contribute to the long-term success and sustainability of the Stop Six area. These guidelines are not intended to create strict restrictions or economic hardships on Neighborhood Empowerment Zone applicants. Rather, the intent is to ensure that projects receiving NEZ incentives adhere to good multifamily design principles.

The multifamily layout shown below displays some of the key characteristics that are recommended in the design guidelines and how they might be applied to multifamily projects in the appropriate locations in the Stop Six area. The illustrations on the following pages are intended as examples only, since the guidelines are sufficiently flexible to allow for many design options.





Multifamily housing can be an attractive, durable and safe addition to a neighborhood when the correct design principles are applied.

SITE PLANNING



Infill buildings should follow consistent setback regulations of the neighborhood.



New development should seek to clearly define the block edge (i.e., building along the block perimeter).



Gates can be provided to secure common parking areas but "fortress" fencing around the entire housing development is strongly discouraged.



Parking areas should be internal to the development or located in the rear (i.e., away from public view).



Access to internal streets and parking areas should be off of side streets rather than primary streets.



Semi-private open spaces / recreational uses should be provided within the development.



Buildings should use natural masonry materials, such as brick, stone, tile, and terra cotta. Building colors that complement natural materials are encouraged as a primary building color.



When possible, multifamily homes in single family areas should have context-sensitive scale, massing and design (i.e. buildings designed to look like large homes).

BUILDING DESIGN



Primary entrance of the unit should be prominent and visible from the street.



Landscaping should be designed to create and define public and private spaces.



The buildings should be visually and architecturally pleasing by providing projections in wall planes and variations of color, materials, texture, and openings.



Each unit is encouraged to have some form of useful private open space, such as patio, porch, deck, balcony, or yard.



Buildings and landscaping should be designed to maximize sunlight, ventilation, and views for each unit.



Entrances addressing a primary street should be raised above the grade of the curb to enhance the privacy of ground floor units.



Architectural features such as chimneys, cornices, and railings should be in relation to the overall building mass and scale.

Intent of Commercial Development Design Guidelines

These commercial design guidelines promote safe, high quality neighborhood commercial projects in the Stop Six area. The guidelines will encourage sustainable development of infill neighborhood commercial projects to be attractive, durable, easily maintained structures that contribute to the long-term success of the Stop Six area. These guidelines are not intended to create strict restrictions or economic hardships on Neighborhood Empowerment Zone applicants. Rather, the intent is to ensure that projects receiving NEZ incentives adhere to good neighborhood commercial design principles.

The commercial buildings shown below display some of the key characteristics that are recommended in the design guidelines and how they might be applied to commercial projects in appropriate locations in Stop Six. The sample building is intended as an example only, since the guidelines are sufficiently flexible to allow for many design options.





Commercial areas should be interesting places for the public to visit while safely accommodate pedestrians and automobiles.

BUILDING DESIGN



Building facades facing streets should be lined with windows, entries, and openings that provide indoor and outdoor views to the public sidewalks.




Buildings on corner lots provide an opportunity for structures that exceed the average height on the block and can serve as anchor points.



Building form offsets at regular intervals in design is encouraged to create an interesting pedestrian experience and provide additional store frontage.



Two story buildings are encouraged to provide office space above first floor retail.



Building facades should be designed to create a recognizable "base" and "top." Building bases and tops can be created with variations in building wall thickness; use of special materials; changes in colors and materials on window trim; cornice treatments; roof overhangs with brackets; and use of ornamental building lines.



Buildings should use natural masonry materials, such as brick, stone, tile, and terra cotta. Building colors that complement natural materials are encouraged as a primary building color.



Window and door openings should be well protected from direct sunlight to improve energy efficiency and to reduce utility costs.

ARCHITECTURAL FEATURES



Canopies, awnings, arcades, and overhangs are encouraged over window displays and entries along public sidewalks.



Contrasting accent colors are encouraged for architectural details, awnings, and entrances.



Patio areas adjacent to sidewalks should be utilized to accommodate outdoor dining spaces.



Landscaping should be located in pedestrian areas to provide relief from surrounding impervious cover.



Parking lots, driveways, and walkways should be connected with those of neighboring sites to consolidate traffic and minimize conflicts with pedestrian and automobile circulation.



Large surface parking lots should be avoided in favor of several smaller parking lots. Shared parking and access drives are strong encouraged for such uses as retail, office, entertainment, and housing.



Wide sidewalks, shade trees, awnings, and street furniture are strongly encouraged to sustain pedestrian activity and increase neighborhood vitality.



Covered sidewalks improve pedestrian activity and protect store front windows and doors. When appropriate, enclosed pedestrian spaces should be integrated with the main building.

Intent of Industrial Development Design Guidelines

The industrial design guidelines promote sensitive development of new industrial structures by providing visual and acoustic buffers from surrounding land uses in the neighborhood. Building designs are encouraged that bring daylight and fresh air into work areas to promote a high quality work environment. The guidelines will encourage industrial development projects that respect the scale and massing of adjacent homes while having a positive effect on the visual character of the neighborhoods of Stop Six. These guidelines are not intended to create strict restrictions or economic hardships on Neighborhood Empowerment Zone applicants but they are intended to guide development of compatible industrial uses that help support the success of the Stop Six area.





New Industrial buildings should maintain diversity and individuality in style while improving the aesthetic character of their surrounding area.



SITE PLANNING



Loading and equipment areas, trash enclosures, and outside storage should be located so as to minimize impacts to adjacent homes.



Visual and acoustic buffers should be planned within the industrial site when locating adjacent to residential structures in the neighborhood.



Placement of temporary trailer structures visible from public streets is strongly discouraged. Fencing should completely block views towards trailer structures from the street.



Significant landscape areas should be used as a buffer between industrial sites and adjoining residential uses.



Location of storage areas in the site should be visually screened from adjacent residential uses in the neighborhood.



Service vehicle driveways on an industrial site should be sited to minimize traffic impacts on the neighborhood.



Fencing should be visually pleasing to create an attractive separation from adjacent residential uses. It should be strongly built with high quality material.



Natural features such as existing mature trees and drainage ways within the site should be utilized in creating attractive buffers and physically separating industrial activity from adjoining uses.

BUILDING DESIGN



Large service openings in the façade should be well composed to create an aesthetic façade elevation.



Windows in new industrial buildings above first floor level should be located to minimize the privacy concerns of adjacent residential structures.



Deeper setbacks for industrial buildings should be provided when facing a public street. Green planting strips with trees should be provided between new buildings and the principal street.




Metal skins used in building facades should blend well with other building materials in terms of color and fenestration.



Various functions in the building should be incorporated to create interesting visual massing and pleasing composition.



Adequate amounts of daylight and ventilation should be incorporated into the work area to improve the quality of the work environment.



New buildings should have three components; base, middle, and top. Façade articulation is strongly encouraged in terms of wall and window openings and projections, material, and color variations.



Use of different materials in building levels is encouraged to segregate various uses within the structure.

APPENDICES

Appendix A:	Sources and Resources	61
Appendix B:	Aggregate Appraisal District Data	62
Appendix C:	Vacant Property Inventory	63
Appendix D:	Underutilized Property Inventory	102
Appendix E:	NEZ Program Overview	106
Appendix F:	Zoning Ordinance—Non-residential Use Table	107

Sources

- ◊ Stop Six NEZ Plan, 2001
- ♦ Stop Six Urban Village Master Plan, 2007.
- ◊ Council Resolutions and Ordinances
 - ♦ M&C G-19551
 - ♦ M&C G-14947, October 4, 2005
- Neighborhood Empowerment Zone Program, Local Government Code, Chapter 378.
- ◊ Reinvestment Zones, Texas Tax Code, Section 312.202

Resources

City of Fort Worth Programs, visit: www.fortworthgov.org (navigate to the webpage for the departments listed below)

- ♦ Brownfield Program (Environmental Management)
- ◊ Code Rangers Program (Code Enforcement)
- ◊ Code Blue, Citizens on Patrol Program (Police)
- Economic Incentives and Housing Programs (Housing and Economic Development)
- Small Business Assistance Programs
 (Fort Worth Business Assistance Center)
- ♦ Urban Village Program (Planning and Development)



The Berry/Stalcup Urban Village Master Plan, adopted in December 2007 by the City Council, outlines strategies to redevelop the urban village. The master plan report can be viewed at http:// www.fortworthgov.org/planninganddevelopment/urbanvillages/.

			Percent of			
Current Land Use	Parcels	Acreage	Land Area	Total Market Value	Average Value	Median Age
Single-Family	4,226	943.5	44.3%	\$200,025,137	\$47,332	1955
Industrial	6	8.4	0.4%	\$1,057,313	\$176,219	1974
Duplex	86	17.6	0.8%	\$7,940,820	\$92,335	2004
Residential (vacant)	1,253	381.7	17.9%	\$12,425,524	\$9,917	
Commercial	265	288.1	13.5%	\$61,201,625	\$230,950	1963
Commercial (vacant)	198	166.1	7.8%	\$4,210,669	\$21,266	
Undeveloped	17	94.6	4.4%	\$876,921	\$51,584	
Schools	9	87.8	4.1%	\$22,844,287	\$2,538,254	1967
Multifamily	7	85.4	4.0%	\$18,083,649	\$2,583,378	1970
Open Space Parkland	14	54.6	2.6%	\$2,166,136	\$154,724	
Total	6,081	2127.6	100.0%	\$330,832,081	\$54,404	

Stop Six NEZ — Aggregate Appraisal District Data

Source: Tarrant Appraisal District, 2010.

Va	cant Parcel			
Pro	operty Tax ID	Site Address	Square Feet	Acreage
1 A	7-9G	002800 VILLAGE CREEK RD	803,269	18.441
2 A	7-9	002850 VILLAGE CREEK RD	688,078	15.796
3849	90-A	005429 WILBARGER ST	442,200	10.152
4 A 🕄	33-2	004725 E ROSEDALE ST	402,871	9.249
5 A 3	95-12G02	005351 WILBARGER ST	393,803	9.040
6 A 3	95-12C	004201 CAREY ST	378,206	8.682
7 A 3	395-12D	004201 CAREY ST	364,239	8.362
8 446	685-5R-1	004550 VILLAGE CREEK RD	308,989	7.093
9 A 2	291-38	004601 RAMEY AVE	293,128	6.729
10 106	653-1	004949 E BERRY ST	267,608	6.143
11 A16	693-3A	005900 FITZHUGH AVE	226,579	5.202
12 352	210-1R	005400 E ROSEDALE ST	225,070	5.167
13 336	615-1R-A1A	005900 E ROSEDALE ST	224,783	5.160
14 446	685-3R-2	004510 HILLDALE RD	224,449	5.153
15 446	685-3R-4	005053 BRUSH CREEK RD	221,491	5.085
16 107	790-14-1	003812 VILLAGE CREEK RD	211,576	4.857
17 A 3	395-13A	005500 EASTLAND ST	205,829	4.725
18 A16	693-3D	003200 E LOOP 820 S	202,364	4.646
19 395	598-1-2B	005713 E BERRY ST	194,544	4.466
20 A 🕄	33-4	004819 E ROSEDALE ST	189,397	4.348
21 334	416-5	005900 RAMEY AVE	177,605	4.077
22 310	0605RA-C	005001 E ROSEDALE ST	159,925	3.671
23 A 3	95-12F02	005301 WILBARGER ST	153,273	3.519
24 446	685-3R-3R	004535 VILLAGE CREEK RD	152,356	3.498
25 107	770-8A-8A1	003815 VILLAGE CREEK RD	149,061	3.422
26 107	770-17-21R1-A	005401 E BERRY ST	147,055	3.376
27 106	653-1-A	004901 E BERRY ST	143,518	3.295
28 103	315-2-1	002504 STALCUP RD	140,472	3.225
29777	70-1R-1A	004301 CAREY ST	128,767	2.956
30 A 3	95-12A02	005300 EASTLAND ST	118,194	2.713
31 975	506A	001019 S EDGEWOOD TERR	116,055	2.664
32 190	070-5-13	004016 HILLDALE RD	105,494	2.422
33 352		005311 E ROSEDALE ST	105,213	2.415
34 334	416-6	006000 RAMEY AVE	104,824	2.406

A total of 1,450 vacant properties are located in the Stop Six NEZ. These properties total 658 acres. Most are less than one acre and many are located in existing residential neighborhoods, which make them suitable for quality infill housing.

Most of the largest parcels are located north of East Rosedale Street, adjacent to East Loop 820, or south of Eastland Street.

The vacant properties table begins here and continues through page 101. Properties are listed in descending order, based on lot size.

35 1907	'0-6-6A	004309 VILLAGE CREEK RD	101,044	2.320
36 2707	'0-15-K	001000 S HUGHES AVE	99,481	2.284
37 2524	05-30	005011 RAMEY AVE	96,792	2.222
38 A 39	5-12D02	004225 CAREY ST	94,500	2.169
39 4699	0-1-1	005604 COTTEY ST	93,872	2.155
40 2524	1012R	005107 RAMEY AVE	90,385	2.075
41 7770)-1R-1D	005201 WILBARGER ST	87,263	2.003
42 A 39	5-12C01A	004201 CAREY ST	84,983	1.951
43 4060	03	001733 S EDGEWOOD TERR	83,003	1.905
44 1065	53-2-1R	002700 VILLAGE CREEK RD	82,836	1.902
45 1907	70-8-15	004108 CAREY ST	80,626	1.851
46 6630)-Z-13R	005720 E ROSEDALE ST	80,528	1.849
47 A 41	1-1	004908 E ROSEDALE ST	79,189	1.818
48 2707	0-19-3-30	004627 E ROSEDALE ST	78,029	1.791
49 A 41	1-2	004912 E ROSEDALE ST	77,734	1.785
50 4228	8012	004700 SUNSHINE DR	73,510	1.688
51 4013	30-2-3R	001721 LIBERTY ST	73,500	1.687
52 1907	′0-7-5B	004313 HILLDALE RD	72,020	1.653
53 7660)-3-11	004301 AVE H	71,607	1.644
54 1907	70-3-3	004217 FRESHFIELD RD	70,966	1.629
55 4082	20-19-11	005001 TURNER ST	70,360	1.615
56 1103	30-9-9	004663 E BERRY ST	69,211	1.589
57 1907	0-6-26	004208 HILLDALE RD	69,183	1.588
58 1907	70-5-3	005008 EASTLAND ST	68,951	1.583
59 1907	70-8-19	004113 HILLDALE RD	68,405	1.570
60 2524	Ю1A	005001 RAMEY AVE	67,679	1.554
61 1907	'0-5-26A	003923 VILLAGE CREEK RD	66,993	1.538
62 1079	00-1-AR6	003301 S EDGEWOOD TERR	66,087	1.517
63 A169	93-2B02D1	005608 COTTEY ST	64,254	1.475
64 2707	0-10-1	000901 GRIGGS AVE	63,019	1.447
65 4082	20-19-8	003301 VILLAGE CREEK RD	60,405	1.387
66 2707	0-20-1A	001012 S EDGEWOOD TERR	60,255	1.383
67 4082	20-20	005101 COX ST	58,614	1.346
68 1907	0-7-9	004401 HILLDALE RD	58,531	1.344
69 4082		005000 COX ST	57,926	1.330
70 8565	5-1-AR	002229 BETHUNE ST	56,062	1.287
71 2707		000901 BRADLEY ST	55,729	1.279

Vacant properties table, (continued).

72 10790-1-AR7A	004650 E BERRY ST	55,473 1.27
73 7660-16-F2	001832 LLOYD AVE	55,132 1.26
74 10770-1-1	003501 VILLAGE CREEK RD	54,595 1.25
75 A 291-38A	002000 S EDGEWOOD TERR	54,311 1.24
76 19070-3-23A	004224 VILLAGE CREEK RD	54,255 1.24
77 7660-5-11A	004229 AVE J	54,042 1.24
78 40820-19-7-30	003001 VILLAGE CREEK RD	52,920 1.21
79 2524010-31	005105 RAMEY AVE	52,785 1.21
80 3210-2-4	001920 AMANDA AVE	52,650 1.20
81 10760-33-A-A	004424 RAMEY AVE	50,404 1.15
82 A1693-2E01	003600 E LOOP 820 S	49,569 1.13
83 10760-33-D	004400 RAMEY AVE	49,335 1.13
84 10760-33-C-A	004408 RAMEY AVE	49,335 1.13
85 38950-1-7A	001741 VINCENNES ST	49,052 1.12
86 19070-5-19A	004117 VILLAGE CREEK RD	49,040 1.12
87 2524018B	005141 RAMEY AVE	48,958 1.12
88 A1914-1A	005200 RAMEY AVE	48,873 1.12
89 A1914-1J	005404 RAMEY AVE	48,219 1.10
90 4228021	004628 SUNSHINE DR	46,431 1.06
91 252409	005033 RAMEY AVE	44,798 1.02
92 10760-33-B	004416 RAMEY AVE	44,545 1.02
93 19070-4-2A	004912 EASTLAND ST	44,135 1.01
94 A 291-38B	001954 N EDGEWOOD TERR	44,133 1.01
95 469074	005408 BOOKER T ST	44,053 1.01
96 97501-10	004701 E ROSEDALE ST	43,387 0.99
97 4228022	004624 SUNSHINE DR	43,076 0.98
98 406007-11	001811 N EDGEWOOD TERR	42,913 0.98
99 46910-14-6	005249 DUNBAR ST	42,819 0.98
100 9450-10-7	002124 ANDREW AVE	42,621 0.97
101 A1224-2C01	001908 LUCAS DR	42,326 0.97
102 97503	001029 S EDGEWOOD TERR	42,306 0.97
103 19070-6-15	005029 WILBARGER ST	41,542 0.95
104 A 395-12F	005301 WILBARGER ST	41,463 0.95
105 92605	004824 RAMEY AVE	41,028 0.94
106 16110-1-7	005009 ELGIN ST	40,975 0.94
107 7660-9-12	001825 COLEMAN AVE	40,910 0.93
108 4228011	004700 SUNSHINE DR	40,848 0.93

109 7660-9-4	004316 AVE J	40,790 0	.936
110 A 411-24	001700 LIZZIE DAVIS ST	40,686 0	.934
111 40820-15-9	005008 COX ST	40,677 0	.934
112 19070-8-8	003912 CAREY ST	40,530 0	.930
113 40820-13-4	005224 COX ST	40,458 0	.929
114 A1914-1K	005408 RAMEY AVE	40,103 0	.921
115 19070-2-7	004309 S EDGEWOOD TERR	39,644 0	.910
116 252403	005005 RAMEY AVE	39,528 0	.907
117 19070-1-11B1	004815 GARDEN LN	39,385 0	.904
118 40820-17-6	005101 PINSON ST	39,351 0	.903
119 A1914-1G	005300 RAMEY AVE	39,187 0	.900
120 19070-4-1B	003913 FRESHFIELD RD	39,038 0	.896
121 7660-9-8	004319 AVE M	39,018 0	.896
122 19070-8-18	004125 HILLDALE RD	38,978 0	.895
123 40820-15-10	005100 COX ST	38,860 0	.892
124 7660-9-5	004318 AVE J	38,822 0	.891
125 4228020	004700 SUNSHINE DR	38,726 0	.889
126 19070-2-18	004408 FRESHFIELD RD	38,537 0	.885
127 A1914-1L	005412 RAMEY AVE	38,499 0	.884
128 19070-1-23	003912 FRESHFIELD RD	38,304 0	.879
129 406002-11	001725 S EDGEWOOD TERR	38,262 0	.878
130 40820-19-4	005024 PINSON ST	38,061 0	.874
131 19070-3-2	004209 FRESHFIELD RD	38,014 0	.873
132 40820-12-5	005408 COX ST	37,949 0	.871
133 A 411-32K	005301 ELGIN ST	37,885 0	.870
134 40820-9-4	005220 PINSON ST	37,690 0	.865
135 188902	002510 MARLIN ST	37,516 0	.861
136 19070-6-14	005025 WILBARGER ST	37,051 0	.851
137 19070-7-13	005113 WILBARGER ST	36,862 0	.846
138 40820-10-8	005409 TURNER ST	36,860 0	.846
139 40820-9-3	005300 PINSON ST	36,689 0	.842
140 40820-9-1	005322 PINSON ST	36,348 0	.834
141 40820-11-3	005416 TURNER ST	36,261 0	.832
142 19070-2-21	004308 FRESHFIELD RD	36,260 0	.832
143 40820-6-11	005301 PINSON ST	36,205 0	.831
144 40820-18-5	005016 COTTEY ST		.831
145 19070-4-10A	003928 VILLAGE CREEK RD	36,031 0	.827

146 40820-14-7	005201 COX ST	36,002	0.826
147 40820-14-3	005224 TURNER ST	35,951	0.825
148 40820-5-4	005412 COTTEY ST	35,904	0.824
149 19070-3-8	004313 FRESHFIELD RD	35,865	0.823
150 19070-1-25	004816 EASTLAND ST	35,854	0.823
151 35190-25-A	002001 STALCUP RD	35,818	0.822
152 188901	002500 MARLIN ST	35,740	0.820
153 40820-14-6	005200 TURNER ST	35,627	0.818
154 40820-19-2	005036 PINSON ST	35,567	0.816
155 19070-1-24	004808 EASTLAND ST	35,502	0.815
156 40820-10-5	005400 PINSON ST	35,453	0.814
157 19070-7-14	005117 WILBARGER ST	35,405	0.813
158 40820-9-9	005217 TURNER ST	35,403	0.813
159 46910-12-7	005320 CALUMET ST	35,389	0.812
160 4228010	004700 SUNSHINE DR	35,334	0.811
161 40820-3-2	005304 ANDERSON ST	35,172	0.807
162 40820-10-9	005413 TURNER ST	35,132	0.807
163 40820-11-2	005410 TURNER ST	34,983	0.803
164 19070-6-24	004224 HILLDALE RD	34,949	0.802
165 40820-19-5	005021 PINSON ST	34,892	0.801
166 19070-2-14	004825 WILBARGER ST	34,891	0.801
167 19070-1-20	004004 FRESHFIELD RD	34,875	0.801
168 19070-1-18	004010 FRESHFIELD RD	34,830	0.800
169 40820-18-13	005037 PINSON ST	34,787	0.799
170 19070-4-11	004000 VILLAGE CREEK RD	34,773	0.798
171 19070-8-21	004109 HILLDALE RD	34,770	0.798
172 926015A	004817 SUNSHINE DR	34,739	0.798
173 19070-5-10	003924 HILLDALE RD	34,723	0.797
174 40820-9-2	005304 PINSON ST	34,451	0.791
175 40820-10-7	005405 TURNER ST	34,234	0.786
176 19070-4-4	004924 EASTLAND ST	34,217	0.786
177 19070-4-12	004008 VILLAGE CREEK RD	34,168	0.784
178 A 7-9A01	004711 E BERRY ST	34,125	0.783
179 19070-6-25	004216 HILLDALE RD	34,104	0.783
180 40820-19-3	005029 PINSON ST	34,052	0.782
181 40820-6-2	005328 COTTEY ST	34,001	0.781
182 19070-7-1	004201 HILLDALE RD	33,835	0.777

183 40820-10-6	005401 TURNER ST	33,832 0.777
184 7660-3-6-10	004338 E ROSEDALE ST	33,795 0.776
185 19070-2-15	004833 WILBARGER ST	33,548 0.770
186 406002-10	001616 LANGSTON ST	33,454 0.768
187 19070-5-16	004116 HILLDALE RD	33,425 0.767
188 19070-2-16A	004841 WILBARGER ST	33,407 0.767
189 19070-8-23	004013 HILLDALE RD	33,121 0.760
190 19070-5-18A	004125 VILLAGE CREEK RD	33,016 0.758
191 19070-4-13	004016 VILLAGE CREEK RD	32,995 0.757
192 1210-1-7	003745 WALDORF ST	32,819 0.753
193 19070-1-22	003920 FRESHFIELD RD	32,736 0.752
194 19070-8-24	004009 HILLDALE RD	32,606 0.749
195 40820-17-4-11	005108 COTTEY ST	32,588 0.748
196 7660-16-16	001819 S HUGHES AVE	32,499 0.746
197 40820-1-4	005405 ANDERSON ST	32,451 0.745
198 40820-19-9B	005015 TURNER ST	32,409 0.744
199 19070-8-25	004005 HILLDALE RD	31,847 0.731
200 97501-30	004709 E ROSEDALE ST	31,732 0.728
201 46910-14-7A	005224 WILLIE ST	31,732 0.728
202 19070-8-14B	004104 CAREY ST	31,679 0.727
203 260406	005309 RAMEY AVE	31,628 0.726
204 406006-11	001909 S EDGEWOOD TERR	31,465 0.722
205 19070-1-6B	004017 S EDGEWOOD TERR	31,310 0.719
206 7660-16-17-10	001823 S HUGHES AVE	30,923 0.710
207 7660-4-9-11	address not listed	30,748 0.706
208 40820-1-2	005417 ANDERSON ST	30,699 0.705
209 469075-11	005320 BOOKER T ST	30,584 0.702
210 7660-16-2	001317 S HUGHES AVE	30,559 0.702
211 35210-4	005311 E ROSEDALE ST	30,522 0.701
212 19070-6-17C	004420 HILLDALE RD	30,418 0.698
213 7660-16-14A-B	001723 S HUGHES AVE	29,806 0.684
214 7660-5-5-10	004228 AVE H	29,647 0.681
215 32204	001900 AMANDA AVE	29,530 0.678
216 46910-12-5A-B	005307 RUDD ST	29,362 0.674
217 46910-12-8-10	005305 RUDD ST	28,971 0.665
218 46910-12-6	005324 CALUMET ST	28,953 0.665
2197660-3-5-10	004326 E ROSEDALE ST	28,327 0.650

220 10760-15-1	003301 S HUGHES AVE	28,190 0.647
221 260403	005311 RAMEY AVE	27,920 0.641
222 7660-5-13A	004205 AVE J	27,780 0.638
223 27070-15-S	001016 LLOYD AVE	27,740 0.637
224 10605-5-6	004704 E ROSEDALE ST	27,728 0.637
225 A1914-1A01A	005204 RAMEY AVE	27,482 0.631
226 6630-Z-2R	005713 EISENHOWER DR	27,444 0.630
227 40820-13-7B	003704 DILLARD ST	27,404 0.629
228 4228018-11	004712 SUNSHINE DR	27,386 0.629
229 406001B2	001606 LANGSTON ST	27,357 0.628
230 27070-20-2B	001020 S EDGEWOOD TERR	27,200 0.624
231 40820-16-3C	005120 PINSON ST	27,147 0.623
232 40130-1-1	001605 HILL ST	26,539 0.609
233 40820-9-10-30	005301 TURNER ST	26,143 0.600
234 7660-16-9A-B	001605 S HUGHES AVE	25,977 0.596
235 19070-6-B	005005 WILBARGER ST	25,471 0.585
236 92609-10	002432 VILLAGE CREEK RD	25,120 0.577
237 7660-2-3A-B	004234 E ROSEDALE ST	25,029 0.575
238 4770513	002400 STALCUP RD	24,914 0.572
239 40820-16-7-10	005105 TURNER ST	24,883 0.571
240 406001A	001717 S EDGEWOOD TERR	24,611 0.565
241 46910-12-1	001708 BIRDELL ST	24,289 0.558
242 40820-9-12-10	003412 BURGER ST	24,149 0.554
243 A 395-12N	003901 CAREY ST	24,091 0.553
244 40820-11-8-10	005419 COX ST	23,909 0.549
245 16615-1-4	005941 HART ST	23,842 0.547
246 11030-9-11	004651 E BERRY ST	23,694 0.544
247 44700-7-2	005609 OAKDALE DR	23,679 0.544
248 35210-4	005311 E ROSEDALE ST	23,673 0.543
249 40820-6-1-10	003004 BURGER ST	23,016 0.528
250 338601-30	001115 TIERNEY RD	22,973 0.527
251 A 291-11A	001512 AMANDA AVE	22,544 0.518
252 449207	005110 E ROSEDALE ST	22,291 0.512
253 19070-4-6B	003908 VILLAGE CREEK RD	22,256 0.511
254 3210-1-21	001720 LANGSTON ST	22,173 0.509
255 406004-10	001724 LANGSTON ST	22,154 0.509
256 3210-1-22	001739 S EDGEWOOD TERR	21,874 0.502

257 926011-10	004909 SUNSHINE DR	21,839 0.501
258 926012-11	004833 SUNSHINE DR	21,839 0.501
259 926011-11	004905 SUNSHINE DR	21,839 0.501
260 926013-10	004837 SUNSHINE DR	21,839 0.501
261 926014-10	004829 SUNSHINE DR	21,839 0.501
262 40820-17-7-11	005115 PINSON ST	21,670 0.497
263 A 291-26A	001620 AMANDA AVE	21,588 0.496
264 40820-13-3A	005230 COX ST	21,489 0.493
265 40820-15-2-11	005124 TURNER ST	21,206 0.487
266 40820-13-2-10	005240 COX ST	20,922 0.480
267 27070-20-1B	001016 S EDGEWOOD TERR	20,875 0.479
268 27070-4-2	004301 E ROSEDALE ST	20,836 0.478
269 A 291-23	001612 AMANDA AVE	20,787 0.477
270 35190-6-4	001713 CARVERLY DR	20,766 0.477
271 92602-11	004760 RAMEY AVE	20,660 0.474
272 92603-11	004804 RAMEY AVE	20,622 0.473
273 92604-10	004814 RAMEY AVE	20,591 0.473
274 406004-11	001825 S EDGEWOOD TERR	20,550 0.472
275 1210-2-32	003725 STALCUP RD	20,499 0.471
276 40820-6-3-10	005300 COTTEY ST	20,411 0.469
277 40820-17-2B	005120 COTTEY ST	20,405 0.468
278 92607-10	004924 RAMEY AVE	20,375 0.468
279 40820-15-3-10	005120 TURNER ST	20,369 0.468
280 1210-2-34	003729 STALCUP RD	20,278 0.466
281 16110-1-4A	004917 ELGIN ST	20,195 0.464
282 40820-13-3B	005238 COX ST	20,022 0.460
283 11030-9-10	004659 E BERRY ST	19,881 0.456
284 A 411-32J	005204 WILLIE ST	19,870 0.456
285 7660-5-13B	004201 AVE J	19,798 0.455
286 A 411-32F	005221 DUNBAR ST	19,732 0.453
287 40820-3-11A	005333 COTTEY ST	19,694 0.452
288 44700-3-1	005437 WILBARGER ST	19,644 0.451
289 A 411-25	001717 VINCENNES ST	19,621 0.450
290 40820-16-8-11	005119 TURNER ST	19,575 0.449
291 10120-2-9	004824 FITZHUGH AVE	19,569 0.449
292 40820-16-1-10	003012 DILLARD ST	19,479 0.447
293 40820-15-8-11	005002 COX ST	19,438 0.446

294 152003-30	001504 LANGSTON ST	19,398 0.445
295 4470004	address not listed	19,391 0.445
296 7660-9-3-10	004312 AVE J	19,388 0.445
297 25290-2-5	004924 CHAPMAN ST	19,374 0.445
298 A 411-7A	005032 E ROSEDALE ST	19,334 0.444
299 40820-12-3-11	005424 COX ST	19,094 0.438
300 406006-14	001913 S EDGEWOOD TERR	19,048 0.437
301 188908A	002601 MARLIN ST	19,036 0.437
302 A 291-26	001609 LANGSTON ST	18,947 0.435
303 40820-15-8-10	005120 TURNER ST	18,941 0.435
304 16110-1-4B	004915 ELGIN ST	18,939 0.435
305 40820-5-9-11	005429 PINSON ST	18,928 0.435
306 1889010C	005144 RAMEY AVE	18,912 0.434
307 40820-15-4-11	005106 TURNER ST	18,893 0.434
308 A 291-17	001602 AMANDA AVE	18,771 0.431
309 40820-16-8-10	005117 TURNER ST	18,749 0.430
310 40820-8-14	002807 VILLAGE CREEK RD	18,745 0.430
311 35190-25-C-10	005529 BONG DR	18,737 0.430
312 40820-16-1-11	005132 PINSON ST	18,728 0.430
313 A 411-30B	001919 VINCENNES ST	18,579 0.427
314 40820-13-2-11	005320 COX ST	18,548 0.426
315 40820-17-8-12	005119 PINSON ST	18,486 0.424
316 40820-12-4-11	005416 COX ST	18,470 0.424
317 40820-14-9B	005217 COX ST	18,461 0.424
318 40820-14-1-11	005310 TURNER ST	18,424 0.423
319 19070-6-21A	004312 HILLDALE RD	18,386 0.422
320 40820-19-6-10	005012 PINSON ST	18,336 0.421
321 7660-9-3-11	004310 AVE J	18,314 0.420
322 40820-3-3-10	005300 ANDERSON ST	18,313 0.420
323 A 291-27	001617 LANGSTON ST	18,264 0.419
324 245002-10	004904 ELGIN ST	18,024 0.414
325 40820-8-19	002701 VILLAGE CREEK RD	17,986 0.413
326 40820-14-4-12	005212 TURNER ST	17,986 0.413
327 40820-3-4-10	005220 ANDERSON ST	17,985 0.413
328 19070-7-5A	004229 HILLDALE RD	17,953 0.412
329 40820-18-6-11	005008 COTTEY ST	17,938 0.412
330 40820-8-4	002614 LENA ST	17,829 0.409

Vacant properties table, (continued).

331 24500-2-3	004904 ELGIN ST	17,776 0.408
332 40820-3-3-11	005222 ANDERSON ST	17,773 0.408
333 19240-7-6	002128 LANGSTON ST	17,732 0.407
334 40820-9-11-11	005305 TURNER ST	17,714 0.407
335 16615-1-1A	005901 HART ST	17,685 0.406
336 7660-4-4B	004328 AVE H	17,630 0.405
337 40820-12-4-10	005416 COX ST	17,622 0.405
338 19240-6-12	002029 S EDGEWOOD TERR	17,577 0.404
339 40820-18-3B	005034 COTTEY ST	17,548 0.403
340 10605-6-3	004726 E ROSEDALE ST	17,438 0.400
341 40820-5-10B	003138 STALCUP RD	17,290 0.397
342 40820-6-6B	002951 DILLARD ST	17,276 0.397
343 10790-1-AR8	004664 E BERRY ST	17,263 0.396
344 10120-1-42	004803 FITZHUGH AVE	17,258 0.396
345 19070-2-27A	004200 FRESHFIELD RD	17,239 0.396
346 7660-16-22B	001921 S HUGHES AVE	17,236 0.396
347 451001	001404 AMANDA AVE	17,146 0.394
348 19240-6-16	002017 S EDGEWOOD TERR	17,119 0.393
349 19070-6-21B	004308 HILLDALE RD	17,074 0.392
350 40120-2-10	001723 ETTA ST	16,970 0.390
351 31755-4-10	005018 SUNSHINE DR	16,893 0.388
352 40820-3-9A	005225 COTTEY ST	16,848 0.387
353 40820-18-6-10	005012 COTTEY ST	16,816 0.386
354 A 291-3B	004809 AVE H	16,683 0.383
355 7660-4-10A	004317 AVE J # A	16,678 0.383
356 A 291-3C	001515 LINDSEY ST	16,609 0.381
357 19070-8-27A	003913 HILLDALE RD	16,568 0.380
358 10605-4-6	004808 AVE H	16,547 0.380
359 10120-1-13	004900 SUNSHINE DR	16,540 0.380
360 40820-8-17	002713 VILLAGE CREEK RD	16,495 0.379
361 7660-2-9-11	004229 AVE H	16,488 0.379
362 19070-2-26A	004208 FRESHFIELD RD	16,440 0.377
363 A 395-12G	005351 WILBARGER ST	16,438 0.377
364 40820-3-5-10	005206 ANDERSON ST	16,412 0.377
365 40150-13-4	005424 BOOKER T ST	16,357 0.376
366 40820-3-8A	005209 COTTEY ST	16,230 0.373
367 38340-5-5	002513 S EDGEWOOD TERR	16,174 0.371

368 35190-6-2	001705 CARVERLY DR	16,136 0.370
369 40820-8-18	002705 VILLAGE CREEK RD	16,119 0.370
370 46910-11-4C	005221 CALUMET ST	16,073 0.369
371 19070-3-23B	004238 VILLAGE CREEK RD	16,056 0.369
372 19070-7-4A	004221 HILLDALE RD	16,056 0.369
373 40820-7-9	002801 LENA ST	16,004 0.367
374 40150-11-4	005420 ELGIN ST	15,967 0.367
375 10770-16-1A	005400 E BERRY ST	15,927 0.366
376 10120-1-7	004824 SUNSHINE DR	15,907 0.365
377 A1228-3B	000900 BRADLEY ST	15,905 0.365
378 19070-3-19B	004404 VILLAGE CREEK RD	15,867 0.364
379 9450-12-4	005431 BOOKER T ST	15,819 0.363
380 31755-1-15-30	005003 SUNSHINE DR	15,805 0.363
381 19070-8-27B	003915 HILLDALE RD	15,755 0.362
382 3240G-A	004313 E ROSEDALE ST	15,663 0.360
383 40820-18-3A-B	005032 COTTEY ST	15,658 0.359
384 46910-11-4B	005217 CALUMET ST	15,633 0.359
385 19070-6-22A	004304 HILLDALE RD	15,593 0.358
386 40820-8-21	002609 VILLAGE CREEK RD	15,534 0.357
387 40150-13-3	005420 BOOKER T ST	15,490 0.356
388 9450-12-3	005421 BOOKER T ST	15,489 0.356
389 A1693-1B18	002632 STALCUP RD	15,466 0.355
390 10605-4-1	001601 LINDSEY ST	15,435 0.354
391 40820-6-3-11	005220 COTTEY ST	15,399 0.354
392 40140-1-6	002124 BETHUNE ST	15,350 0.352
393 37288D-1-1	004820 E ROSEDALE ST	15,341 0.352
394 40820-8-6	002618 LENA ST	15,335 0.352
395 10790-11-16	004909 FRESHFIELD RD	15,316 0.352
396 39370-1-23	004617 AVE M	15,268 0.351
397 A 411-6	005029 AVE G	15,261 0.350
398 7660-16-22A	001917 S HUGHES AVE	15,242 0.350
399 19070-3-21A	004308 VILLAGE CREEK RD	15,219 0.349
400 16480-1-8	002904 WALKER ST	15,219 0.349
401 245704	006005 HART ST	15,191 0.349
402 40150-13-5	005430 BOOKER T ST	15,135 0.347
403 7660-5-Q2	004232 AVE H	15,128 0.347
404 40820-7-3	002609 LENA ST	15,105 0.347

405 40820-6-7-10	002919 DILLARD ST	15,069 0.346
406 40820-11-4B-B	005414 TURNER ST	15,029 0.345
407 40150-13-1	005412 BOOKER T ST	15,000 0.344
408 477056	005437 RAMEY AVE	14,984 0.344
409 40820-8-15	002805 VILLAGE CREEK RD	14,950 0.343
410 40120-1-6	001720 VINCENNES ST	14,919 0.342
411 35190-15A-B-B	005501 E ROSEDALE ST	14,879 0.342
412 19240-1-1	001926 AMANDA AVE	14,772 0.339
413 A 395-14A01A	005524 EASTLAND ST	14,720 0.338
414 46840B	004939 WILBARGER ST	14,708 0.338
415 A 411-15	001607 AMANDA AVE	14,665 0.337
416 245703A	006013 HART ST	14,657 0.336
417 19070-2-2AR	004205 S EDGEWOOD TERR	14,621 0.336
418 467601	004728 E ROSEDALE ST	14,526 0.333
419 40150-11-3	005416 ELGIN ST	14,468 0.332
420 310603D	001116 TIERNEY RD	14,442 0.332
421 9450-12-2	005417 BOOKER T ST	14,381 0.330
422 46910-15-2	002000 BIRDELL ST	14,369 0.330
423 3240F-A	004309 E ROSEDALE ST	14,360 0.330
424 19070-1-9A1	004129 S EDGEWOOD TERR	14,349 0.329
425 31755-3-1	005100 RAMEY AVE	14,334 0.329
426 40820-11-4A-10	005412 TURNER ST	14,331 0.329
427 16110-1-5A	004925 ELGIN ST	14,296 0.328
428 39370-6-2	001404 S EDGEWOOD TERR	14,285 0.328
429 44920-1-1	005028 E ROSEDALE ST	14,273 0.328
430 A 117-22F	005117 E ROSEDALE ST	14,254 0.327
431 31755-1-2	004944 RAMEY AVE	14,178 0.325
432 40150-13-2	005416 BOOKER T ST	14,072 0.323
433 35190-2-1	005600 E ROSEDALE ST	14,040 0.322
434 40820-4-2D	005420 ANDERSON ST	14,032 0.322
435 39370-C-3	001508 LLOYD AVE	13,866 0.318
436 46910-11-2	001612 BIRDELL ST	13,815 0.317
437 40120-1-4	001712 VINCENNES ST	13,796 0.317
438 19070-2-1E	004816 GARDEN LN	13,763 0.316
439 19070-2-1C	004201 S EDGEWOOD TERR	13,706 0.315
440 16615-1-1B-B	005905 HART ST	13,659 0.314
441 A 117-22E	005115 E ROSEDALE ST	13,656 0.313

442 40820-6-1-11	005336 COTTEY ST	13,644 0.313
443 245701	006021 HART ST	13,596 0.312
444 40820-6-12-10	005323 PINSON ST	13,586 0.312
445 7660-9-1-11	004300 AVE J	13,579 0.312
446 40820-3-12-12	002916 BURGER ST	13,557 0.311
447 40820-9-7-11	005206 FILMORE ST	13,525 0.310
448 4228016-11	002420 LANGSTON ST	13,500 0.310
449 46840A1	004945 WILBARGER ST	13,469 0.309
450 21405-1-1	002708 STALCUP RD	13,421 0.308
451 11030-9-8A	004700 E BERRY ST	13,385 0.307
452 40140-2-10	002141 BETHUNE ST	13,363 0.307
453 7660-2-5C	004236 E ROSEDALE ST	13,345 0.306
454 19070-8-17A	005113 GARDEN LN	13,312 0.306
455 35190-15A-E-B	005519 E ROSEDALE ST	13,205 0.303
456 A 291-20C	001516 LANGSTON ST	13,184 0.303
457 40820-17-8-10	005119 PINSON ST	13,011 0.299
458 44260-1-7	005175 CHARLENE ST	13,009 0.299
459 9450-12-1	005413 BOOKER T ST	12,964 0.298
460 10790-11-18	004901 FRESHFIELD RD	12,913 0.296
461 1210-1-6	003749 WALDORF ST	12,776 0.293
462 A 411-10	004907 KATY ST	12,775 0.293
463 40820-19-1C	003006 WALKER ST	12,773 0.293
464 19030-1-1-30	002009 BIRDELL ST	12,755 0.293
465 19070-2-1D	004201 S EDGEWOOD TERR	12,739 0.292
466 3190C	001637 LINDSEY ST	12,732 0.292
467 6630-V-NR1-C	001708 BUNCH DR	12,710 0.292
468 35190-4-16	005501 WAINWRIGHT DR	12,661 0.291
469 40820-13-7A	005200 COX ST	12,644 0.290
470 38340-3-6-10	004612 RAMEY AVE	12,592 0.289
471 44260-2-8	005175 VELMA DR	12,579 0.289
472 40820-19-10B	004925 TURNER ST	12,562 0.288
473 19070-8-17B	005115 GARDEN LN	12,535 0.288
474 46915-2-1	002413 DILLARD ST	12,519 0.287
475 37310-4-16B	address not listed	12,468 0.286
476 7660-2-G	004204 AVE G	12,450 0.286
477 40820-9-8-30	005215 TURNER ST	12,431 0.285
478 1210-2-16	003712 WALDORF ST	12,348 0.283

479 A1693-1B19A	002628 STALCUP RD	12,343 0.283
480 40820-6-10-11	005229 PINSON ST	12,276 0.282
481 A 411-18	001627 AMANDA AVE	12,198 0.280
482 1210-2-1A	003768 WALDORF ST	12,195 0.280
483 40820-11-8-11	005417 COX ST	12,179 0.280
484 31745-2-39R	005501 PINSON ST	12,177 0.280
485 330204	005062 WILLIE ST	12,172 0.279
486 10120-1-22	002500 VILLAGE CREEK RD	12,147 0.279
487 1210-4-18	003804 WALDORF ST	12,094 0.278
488 7660-2-14-10	000000 AVE H	12,000 0.275
489 22550U-B	001106 GRIGGS AVE	11,969 0.275
490 44700-8-3	004124 NELMS DR	11,957 0.274
491 10790-11-17	004905 FRESHFIELD RD	11,948 0.274
492 1210-1-3	003765 WALDORF ST	11,926 0.274
493 37310-1-11	003741 RADFORD RD	11,910 0.273
494 40150-13-11	002206 STALCUP RD	11,883 0.273
495 1210-1-14	003717 WALDORF ST	11,850 0.272
496 40820-8-9A	002802 LENA ST	11,820 0.271
497 1210-2-37	003767 STALCUP RD	11,783 0.270
498 10653-2-6	003101 EASTCREST CT	11,780 0.270
499 19070-6-19A	004408 HILLDALE RD	11,730 0.269
500 16480-2B-16-B	002804 DILLARD ST	11,669 0.268
501 A1228-3A	000904 BRADLEY ST	11,639 0.267
502 37310-1-4	address not listed	11,631 0.267
503 46915-2-6	002313 DILLARD ST	11,627 0.267
504 37310-4-6	003720 RADFORD RD	11,568 0.266
505 10790-11-14	004917 FRESHFIELD RD	11,526 0.265
506 40130-4-6R	005111 WILLIE ST	11,509 0.264
507 40130-4-3R	005151 WILLIE ST	11,500 0.264
508 19070-5-12B	004008 HILLDALE RD	11,484 0.264
509 1210-4-37	003869 STALCUP RD	11,453 0.263
510 4280-D-16	005605 COTTEY ST	11,405 0.262
511 46910-14-7D	005220 WILLIE ST	11,386 0.261
512 37310-2-4	003813 RADFORD RD	11,377 0.261
513 1210-3-8	003845 WALDORF ST	11,366 0.261
514 37310-3-18	003833 BURNICE DR	11,362 0.261
515 19070-6-D1	004425 VILLAGE CREEK RD	11,310 0.260

516 40820-12-2-13	005426 COX ST	11,307 0.260
517 1520010-10	001526 LANGSTON ST	11,225 0.258
518 37310-1-8	003729 RADFORD RD	11,222 0.258
51937310-3-22	003817 BURNICE DR	11,221 0.258
520 46910-11-4A	005213 CALUMET ST	11,194 0.257
521 1210-1-12	003725 WALDORF ST	11,189 0.257
522 1210-4-30	003849 STALCUP RD	11,177 0.257
523 37310-3-10	003836 RADFORD RD	11,174 0.257
524 1210-2-7	003748 WALDORF ST	11,162 0.256
525 37310-4-24	003709 BURNICE DR	11,157 0.256
526 40820-8-11-11	005019 COTTEY ST	11,153 0.256
527 25210-3-15	004917 RAMEY AVE	11,149 0.256
528 25210-3-12	004901 RAMEY AVE	11,138 0.256
529 1210-4-33	003853 STALCUP RD	11,129 0.255
530 37310-3-20	003825 BURNICE DR	11,084 0.254
531 27070-1-9	001132 BRADLEY ST	11,081 0.254
532 469075-10	005319 RAMEY AVE	11,055 0.254
533 40820-9-8-10	005213 TURNER ST	11,052 0.254
534 31755-1-1	004940 RAMEY AVE	11,046 0.254
535 37310-4-11	003740 RADFORD RD	11,045 0.254
536 31755-5-9	005125 FITZHUGH AVE	11,042 0.253
537 1210-1-10	003733 WALDORF ST	11,027 0.253
538 40820-16-5-13	005108 PINSON ST	11,001 0.253
539 37310-3-24	003809 BURNICE DR	10,982 0.252
540 37310-4-15	003745 BURNICE DR	10,962 0.252
541 1210-3-19	003801 WALDORF ST	10,946 0.251
542 37310-6-6	003820 BURNICE DR	10,927 0.251
543 32202	001725 LANGSTON ST	10,909 0.250
544 7660-10-3-10	004320 AVE M	10,902 0.250
545 40820-1-1B	002732 STALCUP RD	10,887 0.250
546 16615-1-3	006001 HART ST	10,885 0.250
547 152009	001524 LANGSTON ST	10,870 0.250
548 10790-10-9	004829 VIRGIL ST	10,798 0.248
549 92608-10	004930 RAMEY AVE	10,794 0.248
550 3210-1-5	004817 WILLIE ST	10,785 0.248
551 35190-2-8-30	005640 E ROSEDALE ST	10,777 0.247
552 2524010-30	005105 RAMEY AVE	10,758 0.247

553 37310-3-5	003816 RADFORD RD	10,757 0.247
554 46910-13-2	001734 BIRDELL ST	10,752 0.247
555 39370-7-1	001950 N EDGEWOOD TERR	10,733 0.246
556 40120-1-9A	001732 VINCENNES ST	10,710 0.246
557 10120-2-1	004800 FITZHUGH AVE	10,697 0.246
558 37310-6-13	003848 BURNICE DR	10,658 0.245
559 37310-4-21	003721 BURNICE DR	10,655 0.245
560 10760-25-12	004500 WIMAN DR	10,652 0.245
561 37310-3-3	003808 RADFORD RD	10,615 0.244
562 37310-2-7	003825 RADFORD RD	10,573 0.243
563 A 411-20	001812 EFFIE ST	10,571 0.243
564 37310-6-1	003800 BURNICE DR	10,565 0.243
565 1210-3-13	003825 WALDORF ST	10,545 0.242
566 10790-10-12	004817 VIRGIL ST	10,533 0.242
567 37310-3-12	003844 RADFORD RD	10,526 0.242
568 1210-2-31	003717 STALCUP RD	10,512 0.241
569 19070-2-1B	004201 S EDGEWOOD TERR	10,511 0.241
570 9450-12-11	002212 STALCUP RD	10,507 0.241
571 40130-2-9-30	001733 LIBERTY ST	10,472 0.240
572 37310-1-3	003709 RADFORD RD	10,464 0.240
573 40820-6-12-12	003008 BURGER ST	10,462 0.240
574 46915-2-14	002201 DILLARD ST	10,460 0.240
575 16480-1-G	002820 WALKER ST	10,430 0.239
576 1210-2-15	003716 WALDORF ST	10,428 0.239
577 1520012-10	001530 LANGSTON ST	10,426 0.239
578 40130-2-2	address not listed	10,400 0.239
579 422806	004700 SUNSHINE DR	10,390 0.239
580 25210-3-1	004904 HARLEM ST	10,380 0.238
581 37310-4-22	003717 BURNICE DR	10,363 0.238
582 38950-1-6	001725 VINCENNES ST	10,350 0.238
583 A 411-28C	005059 WILLIE ST	10,348 0.238
584 44700-3-4	004320 NELMS DR	10,346 0.238
585 44700-3-5	004316 NELMS DR	10,338 0.237
586 44700-3-6	004312 NELMS DR	10,331 0.237
587 44700-3-8	004303 NELMS DR	10,324 0.237
588 16480-1-D	002808 WALKER ST	10,312 0.237
589 44700-3-2	address not listed	10,312 0.237

590 1210-3-16	003809 WALDORF ST	10,310 0.237
591 37310-1-12	003745 RADFORD RD	10,310 0.237
592 39370-5-14	004601 AVE H	10,309 0.237
593 1210-2-4	003760 WALDORF ST	10,303 0.237
594 37310-3-7	003824 RADFORD RD	10,277 0.236
595 188903E	002604 MARLIN ST	10,262 0.236
596 40820-16-5-11	003027 WALKER ST	10,255 0.235
597 37310-3-6	003820 RADFORD RD	10,240 0.235
598 35190-11-5-30	005600 EISENHOWER DR	10,218 0.235
599 1210-1-11	003729 WALDORF ST	10,213 0.234
600 46915-2-9	002301 DILLARD ST	10,207 0.234
601 3240A-A	001005 BRADLEY ST	10,206 0.234
602 19240-1-9C	004775 CHAPMAN ST	10,205 0.234
603 46915-2-7	002309 DILLARD ST	10,176 0.234
604 37310-2-11	003841 RADFORD RD	10,152 0.233
605 19030-2-17	001600 ANDREW AVE	10,139 0.233
606 10790-4-9	004808 RICHARDSON ST	10,109 0.232
607 38340-3-5-10	004604 RAMEY AVE	10,106 0.232
608 25210-3-4	004920 HARLEM ST	10,100 0.232
609 19240-4-18	002113 LANGSTON ST	10,100 0.232
610 45100B	001408 AMANDA AVE	10,078 0.231
611 260401	005316 BOOKER T ST	10,072 0.231
612 39370-4-14	004601 AVE I	10,071 0.231
613 A 411-19	001629 AMANDA AVE	10,069 0.231
614 1210-3-14	003821 WALDORF ST	10,055 0.231
615 37310-4-12	003744 RADFORD RD	10,055 0.231
616 1520011	001528 LANGSTON ST	10,049 0.231
617 19240-4-4	002112 DANNER ST	10,041 0.231
618 1210-2-9	003740 WALDORF ST	10,038 0.230
619 1210-4-36	003865 STALCUP RD	10,035 0.230
620 40820-16-5-10	005100 PINSON ST	10,028 0.230
621 40820-17-10A	002956 DILLARD ST	10,021 0.230
622 3240D-A	001203 BRADLEY ST	10,017 0.230
623 44700-7-1	005611 OAKDALE DR	9,989 0.229
624 10120-2-5	004812 FITZHUGH AVE	9,952 0.228
625 25290-1-24	004936 CHAPMAN ST	9,945 0.228
626 40820-8-1-10	005012 FITZHUGH AVE	9,944 0.228

627 1210-2-14	003720 WALDORF ST	9,908 0.227
628 39370-3-13	004600 AVE I	9,906 0.227
629 7660-2-H	004208 AVE G	9,900 0.227
630 44700-4-3	004224 NELMS DR	9,875 0.227
631 40130-3-2A	001704 LIBERTY ST	9,867 0.227
632 1210-2-30	003721 STALCUP RD	9,862 0.226
633 1210-1-4	003761 WALDORF ST	9,848 0.226
634 449203	005118 E ROSEDALE ST	9,838 0.226
635 A 291-11	001508 AMANDA AVE	9,833 0.226
636 19240-3-15	002121 DANNER ST	9,825 0.226
637 35190-25-C30R	005557 BONG DR	9,808 0.225
638 40150-11-9	002108 STALCUP RD	9,805 0.225
639 11030-4-10	004709 FORBES CT	9,797 0.225
640 39370-1-11	004628 AVE L	9,797 0.225
641 1210-3-6	003853 WALDORF ST	9,782 0.225
642 35190-20-1	005600 BONG DR	9,780 0.225
643 25290-2-2	004930 CHAPMAN ST	9,742 0.224
644 10120-2-2	004804 FITZHUGH AVE	9,737 0.224
645 19070-6-A1	005001 WILBARGER ST	9,735 0.223
646 1210-2-18	003704 WALDORF ST	9,732 0.223
647 46830-17-2	004124 IOLA ST	9,730 0.223
648 1210-1-13	003715 WALDORF ST	9,722 0.223
649 40820-11-6C	005401 COX ST	9,715 0.223
650 46910-11-1A	001600 BIRDELL ST	9,710 0.223
651 260405	005308 BOOKER T ST	9,687 0.222
652 10790-11-15	004913 FRESHFIELD RD	9,669 0.222
653 46730-A-12	002443 WILLSPOINT CT	9,659 0.222
654 1210-4-27	003829 STALCUP RD	9,655 0.222
655 35190-24-B1A	005501 TRUMAN DR	9,651 0.222
656 39370-1-8	004629 AVE M	9,625 0.221
657 31755-2-23	002413 JOHNSON ST	9,609 0.221
658 38340-1-10	002519 SHERATON DR	9,609 0.221
659 19070-2-26D	004824 GARDEN LN	9,605 0.221
660 37735-2-3	002009 EDMONIA CT	9,597 0.220
661 40820-3-1A	005310 ANDERSON ST	9,585 0.220
662 46730-A-6	002421 WILLSPOINT CT	9,581 0.220
663 40130-2-1	001701 LIBERTY ST	9,573 0.220

664 ID not listed	address not listed	9,570 0.220
665 46915-2-13	002205 DILLARD ST	9,568 0.220
666 1210-2-25	003701 STALCUP RD	9,567 0.220
667 10120-2-3	004806 FITZHUGH AVE	9,566 0.220
668 10120-2-4	004810 FITZHUGH AVE	9,563 0.220
669 37310-3-11	003840 RADFORD RD	9,551 0.219
670 46915-1-14	002200 DILLARD ST	9,548 0.219
671 10120-2-21	004928 FITZHUGH AVE	9,536 0.219
672 6630-3-5	006008 TALLIE RD	9,511 0.218
673 46915-2-10	002217 DILLARD ST	9,510 0.218
674 46915-2-11	002213 DILLARD ST	9,500 0.218
675 31745-2-38R	005505 PINSON ST	9,483 0.218
676 46730-A-15	002517 WILLSPOINT CT	9,475 0.218
677 1210-2-29	003717 STALCUP RD	9,474 0.217
678 40820-19-9A	004921 TURNER ST	9,470 0.217
679 39370-2-8	004629 AVE L	9,470 0.217
680 40150-11-11	002114 STALCUP RD	9,464 0.217
681 39370-2-6	004637 AVE L	9,458 0.217
682 10760-18-1	003613 S HUGHES AVE	9,441 0.217
683 31755-3-4	005116 RAMEY AVE	9,414 0.216
684 46910-13-4A	005223 WILLIE ST	9,410 0.216
685 6630-R-9	006029 TRUMAN DR	9,398 0.216
686 46730-A-13	002509 WILLSPOINT CT	9,396 0.216
687 25290-1-13	005100 CHAPMAN ST	9,389 0.216
688 10120-2-8	004822 FITZHUGH AVE	9,385 0.215
689 406002-12	001612 LANGSTON ST	9,380 0.215
690 6630-Q-18-30	005917 TRUMAN DR	9,370 0.215
691 46915-1-13	002204 DILLARD ST	9,363 0.215
692 31755-4-18	005032 SUNSHINE DR	9,358 0.215
693 19240-6-5	002016 LANGSTON ST	9,351 0.215
694 A1914-1G02	005300 RAMEY AVE	9,347 0.215
695 A1914-1D	005410 RAMEY AVE	9,344 0.215
696 10790-3-15	004921 RICHARDSON ST	9,344 0.214
697 39370-1-10	004632 AVE L	9,338 0.214
698 40820-5-6A	005401 PINSON ST	9,321 0.214
699 19240-7-4	002114 LANGSTON ST	9,308 0.214
700 19240-5-2	002004 DANNER ST	9,289 0.213

701 37310-2-12	003845 RADFORD RD	9,280 0.213
702 188904E	005144 SUNSHINE DR	9,266 0.213
703 46915-1-17	002108 DILLARD ST	9,234 0.212
704 10120-1-15	004910 SUNSHINE DR	9,210 0.211
705 10120-1-19	004924 SUNSHINE DR	9,197 0.211
706 31755-4-16	005028 SUNSHINE DR	9,183 0.211
707 1889010A	005154 RAMEY AVE	9,173 0.211
708 10790-10-10	004825 VIRGIL ST	9,163 0.210
709 40820-5-6C	005401 PINSON ST	9,158 0.210
710 19240-6-7	001909 LANGSTON ST	9,141 0.210
711 3210-2-2-10	001910 AMANDA AVE	9,125 0.209
712 32140-A-2	002350 ANDREW AVE	9,124 0.209
713 35190-9-16A	005501 PATTON DR	9,119 0.209
714 19240-4-2	002104 DANNER ST	9,114 0.209
715 19240-5-19	002005 LANGSTON ST	9,103 0.209
716 1810C-A	002009 EFFIE ST	9,092 0.209
717 A 411-25A	001704 LIZZIE DAVIS ST	9,081 0.208
718 46730-A-10	002437 WILLSPOINT CT	9,077 0.208
719 37310-1-13-60	address not listed	9,066 0.208
720 6630-U-8R	001717 BUNCH DR	9,063 0.208
721 46730-A-8	002425 WILLSPOINT CT	9,048 0.208
722 25290-1-14	005032 CHAPMAN ST	9,046 0.208
723 40120-6-1A	001800 VINCENNES ST	9,027 0.207
724 40820-14-2-12	005300 TURNER ST	9,023 0.207
725 92608A	002408 VILLAGE CREEK RD	9,017 0.207
726 46730-A-14	002513 WILLSPOINT CT	9,013 0.207
727 10120-2-6	004816 FITZHUGH AVE	9,009 0.207
728 10120-2-7	004820 FITZHUGH AVE	9,007 0.207
729 40120-2-9A	001712 VERA AVE	8,999 0.207
730 10120-1-21	004928 SUNSHINE DR	8,976 0.206
731 19070-6-18B2	004408 HILLDALE RD	8,958 0.206
732 31755-1-18	002425 VILLAGE CREEK RD	8,955 0.206
733 40820-3-1B	005312 ANDERSON ST	8,941 0.205
734 40820-5-5A	005402 COTTEY ST	8,932 0.205
735 37310-1-10	003737 RADFORD RD	8,930 0.205
736 19240-2-5	002100 AMANDA AVE	8,929 0.205
737 19240-7-16	002121 S EDGEWOOD TERR	8,918 0.205

738 35190-8-2	005604 WAINWRIGHT DR	8,910 0.205
739 39370-2-23	004613 AVE L	8,874 0.204
740 19240-7-2	002104 LANGSTON ST	8,872 0.204
741 19240-4-16	002121 LANGSTON ST	8,866 0.204
742 A 291-30	001621 LANGSTON ST	8,863 0.203
743 469077C	002209 BETHUNE ST	8,862 0.203
744 10790-10-11	004821 VIRGIL ST	8,861 0.203
745 38950-1-5	001723 VINCENNES ST	8,861 0.203
746 10120-2-15	004912 FITZHUGH AVE	8,850 0.203
747 40820-12-1A	003700 STALCUP RD	8,840 0.203
748 32140-A-1A	005332 BOOKER T ST	8,839 0.203
749 10120-1-18	004916 SUNSHINE DR	8,825 0.203
750 40820-16-7-11	005107 TURNER ST	8,810 0.202
751 35190-4-2	005504 MAC ARTHUR DR	8,807 0.202
752 A 411-25B	001708 LIZZIE DAVIS ST	8,803 0.202
753 19240-4-20	002105 LANGSTON ST	8,794 0.202
754 19240-4-15	002123 LANGSTON ST	8,782 0.202
755 19240-7-5	002116 LANGSTON ST	8,776 0.201
756 A 395-12L	005200 EASTLAND ST	8,773 0.201
757 40820-8-8A	002628 LENA ST	8,768 0.201
758 267901	004800 AVE G	8,766 0.201
759 31755-3-12	005109 DRAPER ST	8,742 0.201
760 260402A-B	005313 RAMEY AVE	8,731 0.200
761 19240-6-11	002037 S EDGEWOOD TERR	8,729 0.200
762 7660-3-E	004337 AVE H	8,726 0.200
763 19240-2-13	002023 DANNER ST	8,723 0.200
764 31755-1-11	002424 JOHNSON ST	8,715 0.200
765 1520017-10	001521 LANGSTON ST	8,713 0.200
766 25290-2-9	004914 CHAPMAN ST	8,713 0.200
767 1520019-10	001513 LANGSTON ST	8,712 0.200
768 9450-10-15	002125 ANDREW AVE	8,711 0.200
769 19240-4-1	002100 DANNER ST	8,706 0.200
770 19240-6-8	001913 LANGSTON ST	8,686 0.199
771 19240-6-9	001917 LANGSTON ST	8,680 0.199
772 19240-5-7	002020 DANNER ST	8,678 0.199
773 39370-1-22	004609 AVE M	8,668 0.199
774 31755-2-10	002600 WALKER ST	8,665 0.199

775 25290-1-18	005016 CHAPMAN ST	8,661 0.199
776 31755-5-2	005102 SUNSHINE DR	8,659 0.199
777 1520015A	001529 LANGSTON ST	8,652 0.199
778 40120-9-8-30	001809 AMANDA AVE	8,632 0.198
779 31745-2-36R	005513 PINSON ST	8,628 0.198
780 19240-7-17	002117 S EDGEWOOD TERR	8,626 0.198
781 10790-3-1	004701 RICHARDSON ST	8,613 0.198
782 19240-7-1	002100 LANGSTON ST	8,612 0.198
783 19240-5-16	002017 LANGSTON ST	8,601 0.197
784 19240-7-3	002108 LANGSTON ST	8,600 0.197
785 31745-2-34R	005521 PINSON ST	8,585 0.197
786 35190-23-1	005500 PATTON DR	8,583 0.197
787 6630-Q-11-A	005940 MACEO LN	8,582 0.197
788 46910-9-4	005151 CALUMET ST	8,570 0.197
789 10120-1-5	004816 SUNSHINE DR	8,569 0.197
790 40820-5-6D	003209 BURGER ST	8,557 0.196
791 40820-12-2-10	005426 COX ST	8,553 0.196
792 10653-2-1	003137 EASTCREST CT	8,546 0.196
793 469077E	002213 BETHUNE ST	8,536 0.196
794 31755-2-18	005021 SUNSHINE DR	8,534 0.196
795 10120-1-27	004921 FITZHUGH AVE	8,525 0.196
796 39370-2-21	004605 AVE L	8,524 0.196
797 19240-5-5	002012 DANNER ST	8,520 0.196
798 188904F	005140 SUNSHINE DR	8,512 0.195
799 19240-3-8	002130 AMANDA AVE	8,504 0.195
800 31745-2-33R	003209 STALCUP RD	8,500 0.195
801 1520013A	001533 LANGSTON ST	8,499 0.195
802 A 411-26C	001712 LIZZIE DAVIS ST	8,488 0.195
803 46730-A-5	002417 WILLSPOINT CT	8,486 0.195
804 40820-12-2-11	005436 COX ST	8,483 0.195
805 A 395-13	005500 EASTLAND ST	8,462 0.194
806 19240-6-18	002009 S EDGEWOOD TERR	8,456 0.194
807 31755-4-14	005024 SUNSHINE DR	8,439 0.194
808 39370-2-5	001816 S EDGEWOOD TERR	8,434 0.194
809 40120-4-6	001821 EFFIE ST	8,425 0.193
810 19240-2-3-30	002008 AMANDA AVE	8,424 0.193
811 40120-4-8	001829 EFFIE ST	8,422 0.193

812 4741517	005229 CAROL AVE	8,395 0.193
813 10760-25-16	004516 WIMAN DR	8,375 0.192
814 31755-5-1	005100 SUNSHINE DR	8,369 0.192
815 474152-30	005181 CHARLENE ST	8,365 0.192
816 46730-A-16	002521 WILLSPOINT CT	8,357 0.192
817 40140-2-9	002133 BETHUNE ST	8,354 0.192
818 19240-3-16	002117 DANNER ST	8,351 0.192
819 10120-1-30	004909 FITZHUGH AVE	8,346 0.192
820 46910-12-4A	001720 BIRDELL ST	8,296 0.190
821 40140-1-10	002136 BETHUNE ST	8,296 0.190
822 15680B	001714 EFFIE ST	8,296 0.190
823 10120-1-39	004817 FITZHUGH AVE	8,294 0.190
824 37310-5-1	003700 BURNICE DR	8,273 0.190
825 19240-5-15	002021 LANGSTON ST	8,262 0.190
826 39370-5-16	004604 AVE G	8,255 0.190
827 40820-9-8-11	005212 FILMORE ST	8,255 0.190
828 A 291-36B	001831 LANGSTON ST	8,254 0.189
829 19240-4-21	002100 LANGSTON ST	8,252 0.189
830 25290-2-4	004926 CHAPMAN ST	8,250 0.189
831 19240-3-11	004809 RAMEY AVE	8,241 0.189
832 7660-2-10C	004225 AVE H	8,237 0.189
833 1210-2-17	003708 WALDORF ST	8,226 0.189
834 19240-4-19	002109 LANGSTON ST	8,222 0.189
835 19240-3-9	002132 AMANDA AVE	8,202 0.188
836 19240-5-13	002029 LANGSTON ST	8,201 0.188
837 46910-11-1B	001604 BIRDELL ST	8,197 0.188
838 7660-3-D	004340 AVE G	8,184 0.188
839 31755-4-15	005026 SUNSHINE DR	8,174 0.188
840 19240-1-14	004759 CHAPMAN ST	8,162 0.187
841 19240-3-5	002124 AMANDA AVE	8,144 0.187
842 40140-3-6	002220 BETHUNE ST	8,139 0.187
843 40140-2-8	002133 BETHUNE ST	8,128 0.187
844 1520020	001511 LANGSTON ST	8,123 0.186
845 19240-4-17	002117 LANGSTON ST	8,122 0.186
846 35190-4-1	005500 MAC ARTHUR DR	8,121 0.186
847 1520016A	001525 LANGSTON ST	8,115 0.186
848 31745-2-35R	005517 PINSON ST	8,112 0.186

849 35190-23-10-60	address not listed	8,107 0.186
850 19240-3-3	002120 AMANDA AVE	8,107 0.186
851 31750-5-32	003413 CARVERLY DR	8,105 0.186
852 39370-6-6	004621 AVE G	8,096 0.186
853 39370-1-16	004612 AVE L	8,094 0.186
854 35190-19-B10R	005637 BONG DR	8,079 0.185
855 40820-4-6B3	005401 COTTEY ST	8,075 0.185
856 46730-A-17	002525 WILLSPOINT CT	8,072 0.185
857 40140-1-8	002128 BETHUNE ST	8,067 0.185
858 10120-1-9	004830 SUNSHINE DR	8,062 0.185
859 10770-1-2	003505 VILLAGE CREEK RD	8,062 0.185
860 92609B	002420 VILLAGE CREEK RD	8,051 0.185
861 92608B	002412 VILLAGE CREEK RD	8,051 0.185
862 10120-1-2	004804 SUNSHINE DR	8,048 0.185
863 35190-1-1	005500 E ROSEDALE ST	8,042 0.185
864 19240-2-6	002104 AMANDA AVE	8,037 0.185
865 40120-14-5	001829 EFFIE ST	8,023 0.184
866 31755-4-25	005021 FITZHUGH AVE	8,023 0.184
867 19240-5-11	002037 LANGSTON ST	8,003 0.184
868 31745-2-37R	005509 PINSON ST	7,991 0.183
86939370-6-5	004625 AVE G	7,989 0.183
870 31755-1-21	002413 VILLAGE CREEK RD	7,980 0.183
871 A1914-1G01	005300 RAMEY AVE	7,972 0.183
872 3190B	001636 LINDSEY ST	7,962 0.183
873 39370-5-9	004621 AVE H	7,958 0.183
874 40820-17-10C	002956 DILLARD ST	7,947 0.182
875 31750-5-29	003401 CARVERLY DR	7,945 0.182
876 40820-16-7-12	005109 TURNER ST	7,940 0.182
877 40120-3-8-30	004933 KATY ST	7,939 0.182
878 40820-4-5C	002907 BURGER ST	7,937 0.182
879 38340-2-5	002510 SHERATON DR	7,937 0.182
880 7660-10-2A	004306 AVE M	7,932 0.182
881 39370-5-8	004625 AVE H	7,931 0.182
882 39370-3-14	004604 AVE I	7,924 0.182
883 40140-1-5	002116 BETHUNE ST	7,922 0.182
884 46915-2-12	002209 DILLARD ST	7,916 0.182
885 1520022-10	001507 LANGSTON ST	7,915 0.182

886 35190-8-6	005620 WAINWRIGHT DR	7,910 0.182
887 10120-1-12	004840 SUNSHINE DR	7,885 0.181
888 16110-2-1C	002011 AMANDA AVE	7,869 0.181
889 25210-4-12	002413 LENA ST	7,853 0.180
890 1210-2-22	003609 STALCUP RD	7,836 0.180
891 38340-2-3	002506 SHERATON DR	7,813 0.179
892 27070-19-3-31	004621 E ROSEDALE ST	7,798 0.179
893 19240-6-4	002012 LANGSTON ST	7,786 0.179
894 31755-1-19	002421 VILLAGE CREEK RD	7,783 0.179
895 35190-7-15	005556 WAINWRIGHT DR	7,766 0.178
896 42280C	002614 LANGSTON ST	7,764 0.178
897 406001B1	001608 LANGSTON ST	7,761 0.178
898 19240-1-17	004725 CHAPMAN ST	7,755 0.178
899 35190-7-17	005505 EISENHOWER DR	7,740 0.178
900 10790-3-2	004705 RICHARDSON ST	7,740 0.178
901 39370-6-7	004617 AVE G	7,736 0.178
902 19240-1-19	004709 CHAPMAN ST	7,732 0.178
903 38340-2-4	002508 SHERATON DR	7,728 0.177
904 19240-2-4	002014 AMANDA AVE	7,726 0.177
905 23880-5-D	004715 WINDOWMERE ST	7,726 0.177
906 39370-3-2	001714 N EDGEWOOD TERR	7,707 0.177
907 46910-9-3	001608 DILLARD ST	7,705 0.177
908 10653-2-2-70	002720 VILLAGE CREEK RD	7,705 0.177
909 46910-14-2A	001812 BIRDELL ST	7,702 0.177
910 40140-3-4	002212 BETHUNE ST	7,698 0.177
911 40820-4-5A	005400 ANDERSON ST	7,688 0.176
912 19240-1-4	004813 CHAPMAN ST	7,677 0.176
913 39370-4-21	004624 AVE H	7,675 0.176
914 19240-5-4	002010 DANNER ST	7,672 0.176
915 10120-1-4	004812 SUNSHINE DR	7,670 0.176
916 44260-3-9	005171 CAROL AVE	7,657 0.176
917 6630-V-D	001725 FLEMMING DR	7,651 0.176
918 35190-23-2	005504 PATTON DR	7,644 0.175
919 46910-14-4A	001908 BIRDELL ST	7,643 0.175
920 42280E	002624 LANGSTON ST	7,643 0.175
921 10760-2-13	004259 FORBES ST	7,634 0.175
922 10120-1-6	004820 SUNSHINE DR	7,629 0.175

923 10770-9-6	003721 CHARLOTTE DR	7,627 0.175
924 406006-12	001822 LANGSTON ST	7,620 0.175
925 35190-5-18	005633 WAINWRIGHT DR	7,620 0.175
926 40150-13-10	002204 STALCUP RD	7,617 0.175
927 46910-12-4B	001716 BIRDELL ST	7,612 0.175
928 39370-6-8	004613 AVE G	7,610 0.175
929 19240-3-14	002125 DANNER ST	7,605 0.175
930 46910-10-4R	005209 CALUMET ST	7,597 0.174
931 1210-1-2	003765 WALDORF ST	7,588 0.174
932 35190-1-10	005548 E ROSEDALE ST	7,583 0.174
933 A 411-18A	001810 EFFIE ST	7,579 0.174
934 35190-1-9	005544 E ROSEDALE ST	7,573 0.174
935 39370-5-12	004609 AVE H	7,557 0.173
936 6630-U-10R	001709 BUNCH DR	7,552 0.173
937 46910-5-5	001813 DILLARD ST	7,547 0.173
938 39370-3-4	004629 AVE J	7,540 0.173
939 39370-3-21	001706 S EDGEWOOD TERR	7,535 0.173
940 46910-7-5	001717 DILLARD ST	7,531 0.173
941 31755-5-13	005109 FITZHUGH AVE	7,531 0.173
942 A 395-12M	003921 CAREY ST	7,530 0.173
943 10770-1-3	003509 VILLAGE CREEK RD	7,527 0.173
944 40120-7-2	005004 WILLIE ST	7,527 0.173
945 46915-2-5	002317 DILLARD ST	7,511 0.172
946 40140-3-3	002208 BETHUNE ST	7,495 0.172
947 40820-10-10-13	003360 STALCUP RD	7,490 0.172
948 40120-3-6	001707 EFFIE ST	7,487 0.172
949 19070-1-13E	004813 GARDEN LN	7,481 0.172
950 39370-4-12	004609 AVE I	7,481 0.172
951 7660-16-B	001821 S HUGHES AVE	7,481 0.172
952 6630-W-12R	001701 RANSOM TERR	7,477 0.172
953 10790-11-13	004921 FRESHFIELD RD	7,461 0.171
954 35190-26-18	005521 CAPERS AVE	7,461 0.171
955 35190-21-23	005629 LESTER GRANGER ST	7,452 0.171
956 40820-4-8B	005417 COTTEY ST	7,452 0.171
957 6630-V-QR-C	001720 BUNCH DR	7,442 0.171
958 40120-5-11	001821 ETTA ST	7,439 0.171
959 46910-12-3A	001712 BIRDELL ST	7,437 0.171

960 40140-3-5	002216 BETHUNE ST	7,435 0.171
961 10760-6-22	004409 FORBES ST	7,430 0.171
962 38340-2-7	002514 SHERATON DR	7,427 0.170
963 31755-4-26	005023 FITZHUGH AVE	7,425 0.170
964 19240-5-17	002013 LANGSTON ST	7,422 0.170
965 44260-3-14	005151 CAROL AVE	7,381 0.169
966 38340-1-9	002517 SHERATON DR	7,379 0.169
967 39370-4-22	004628 AVE H	7,375 0.169
968 40120-3-1-10	001601 EFFIE ST	7,372 0.169
969 40820-15-3-12	005108 TURNER ST	7,369 0.169
970 10770-12-8	003733 CAREY ST	7,361 0.169
971 10653-2-4	003109 EASTCREST CT	7,360 0.169
972 38340-1-8	002515 SHERATON DR	7,358 0.169
973 31755-4-24	005019 FITZHUGH AVE	7,353 0.169
974 22550S	001100 GRIGGS AVE	7,346 0.169
975 4741513	005228 VELMA DR	7,337 0.168
976 40820-4-8A	005416 ALTER DR	7,332 0.168
977 10720-1-3	002309 MILLER AVE	7,331 0.168
978 35190-7-16	005501 EISENHOWER DR	7,317 0.168
979 10770-10-23	003816 SUE CIR	7,314 0.168
980 31755-4-27	005025 FITZHUGH AVE	7,302 0.168
981 35190-9-21	005521 PATTON DR	7,301 0.168
982 40820-4-8E	005417 COTTEY ST	7,295 0.167
983 21370-4-12	004317 LITTLEJOHN AVE	7,286 0.167
984 23880-5-E	004717 WINDOWMERE ST	7,286 0.167
985 35190-9-5	005520 EISENHOWER DR	7,286 0.167
986 46910-8-4	001712 DILLARD ST	7,280 0.167
987 40820-9-6C	003013 DILLARD ST	7,275 0.167
988 25210-4-2	002209 LENA ST	7,258 0.167
989 46910-10-3R	005201 CALUMET ST	7,244 0.166
990 19240-1-16	004745 CHAPMAN ST	7,242 0.166
991 469077A	002217 BETHUNE ST	7,240 0.166
992 40820-18-14E	003034 WALKER ST	7,234 0.166
993 27070-4-3A	004317 E ROSEDALE ST	7,233 0.166
994 10605-5-2	001308 LINDSEY ST	7,223 0.166
995 10790-1-AR10	004700 E BERRY ST	7,223 0.166
996 46910-4-4	001741 DILLARD ST	7,213 0.166

997 10720-1-12	004200 AVE N	7,211 0.166
998 39370-3-16	004612 AVE I	7,211 0.166
999 39370-5-22	004626 AVE G	7,199 0.165
1000 40820-4-8D	005415 COTTEY ST	7,199 0.165
1001 40820-17-10D-B	005137 PINSON ST	7,195 0.165
1002 46910-5-1-10	001801 DILLARD ST	7,194 0.165
1003 40820-4-4D	002907 BURGER ST	7,189 0.165
1004 A 291-8	004810 COWAN ST	7,184 0.165
1005 10120-1-20	004928 SUNSHINE DR	7,179 0.165
1006 46910-12-8-11	005303 RUDD ST	7,177 0.165
1007 33990-2-3-10	001633 LINDSEY ST	7,171 0.165
1008 40120-2-15	001709 ETTA ST	7,166 0.165
1009 40820-9-6A	003001 DILLARD ST	7,165 0.164
1010 38340-2-9	002518 SHERATON DR	7,163 0.164
1011 40120-5-14	001815 ETTA ST	7,147 0.164
1012 40820-17-1A	005136 COTTEY ST	7,141 0.164
1013 40820-4-7B	005412 ALTER DR	7,138 0.164
1014 39370-C-7	001520 LLOYD AVE	7,136 0.164
1015 40120-4-7	001825 EFFIE ST	7,133 0.164
1016 10790-4-10	004812 RICHARDSON ST	7,126 0.164
1017 46910-6-1	002001 DILLARD ST	7,112 0.163
1018 35190-28-3	005508 RICKENBACKER PL	7,106 0.163
1019 39370-4-10	004617 AVE I	7,101 0.163
1020 39370-3-8	004617 AVE J	7,097 0.163
1021 11030-2-20R	002800 LANGSTON ST	7,094 0.163
1022 31755-4-17	005030 SUNSHINE DR	7,094 0.163
1023 40120-14-6	001825 EFFIE ST	7,088 0.163
1024 31260H	004767 AVE G	7,087 0.163
1025 1210-1-18B	005512 TURNER ST	7,071 0.162
1026 19030-1-23	001912 ANDREW AVE	7,070 0.162
1027 4741518	005233 CAROL AVE	7,069 0.162
1028 46910-2-7	001824 DILLARD ST	7,066 0.162
1029 7660-16-C	001825 S HUGHES AVE	7,060 0.162
1030 39370-5-11	004613 AVE H	7,040 0.162
1031 39370-A-8	001824 LLOYD AVE	7,034 0.161
1032 6630-3-6	006012 TALLIE RD	7,024 0.161
1033 40120-8-1	004986 WILLIE ST	7,007 0.161

1034 4770518	005424 RICKENBACKER PL	7,006 0.161
1035 40120-9-5	004905 DUNBAR ST	7,003 0.161
1036 926016E	002425 LANGSTON ST	7,000 0.161
1037 40820-4-4F	005420 ANDERSON ST	6,997 0.161
1038 11030-10-5	002837 LANGSTON ST	6,994 0.161
103933990-2-2	001627 LINDSEY ST	6,989 0.160
1040 A 291-25	001603 LANGSTON ST	6,987 0.160
1041 38340-1-7	002513 SHERATON DR	6,987 0.160
1042 19030-2-24	001712 ANDREW AVE	6,980 0.160
1043 40820-4-9A	005425 COTTEY ST	6,962 0.160
1044 39370-A-13	001912 LLOYD AVE	6,961 0.160
1045 44260-3-10	005167 CAROL AVE	6,960 0.160
1046 40120-5-13	001817 ETTA ST	6,951 0.160
1047 21370-3-20	004241 LITTLEJOHN AVE	6,948 0.159
1048 40820-9-6B	003009 DILLARD ST	6,941 0.159
1049 38340-2-10	002520 SHERATON DR	6,939 0.159
1050 40820-4-9C	005425 COTTEY ST	6,929 0.159
1051 44260-2-9	005171 VELMA DR	6,922 0.159
1052 39370-4-5	001616 S EDGEWOOD TERR	6,919 0.159
1053 40120-3-1-30	001605 EFFIE ST	6,919 0.159
1054 31260E	001454 LANGSTON ST	6,912 0.159
1055 40140-2-5	002117 BETHUNE ST	6,898 0.158
1056 19240-1-6	004805 CHAPMAN ST	6,896 0.158
1057 A 291-10	001504 AMANDA AVE	6,896 0.158
1058 40820-16-10-12	003024 DILLARD ST	6,896 0.158
105935190-25-C26-B	005541 BONG DR	6,892 0.158
1060 31755-4-20	005005 FITZHUGH AVE	6,888 0.158
1061 38340-2-8	002516 SHERATON DR	6,887 0.158
1062 46910-2-3	001808 DILLARD ST	6,878 0.158
1063 39370-4-19	004616 AVE H	6,868 0.158
1064 38340-2-2	002504 SHERATON DR	6,867 0.158
1065 40120-2-13	001719 ETTA ST	6,867 0.158
1066 40820-3-11A1	005337 COTTEY ST	6,866 0.158
1067 39370-B-6	001624 LLOYD AVE	6,864 0.158
1068 6630-U-9R	001713 BUNCH DR	6,863 0.158
106931750-5-18	003201 CARVERLY DR	6,861 0.157
1070 39370-5-7	004629 AVE H	6,852 0.157

1071 19030-2-9	001713 BIRDELL ST	6,848 0.157
1072 39370-B-9	001700 LLOYD AVE	6,842 0.157
1073 40120-1-8	001709 VERA AVE	6,837 0.157
1074 44260-2-14	005151 VELMA DR	6,831 0.157
1075 40820-10-10-10	003400 STALCUP RD	6,827 0.157
1076 39370-A-7	001820 LLOYD AVE	6,822 0.157
1077 46910-2-2	001804 DILLARD ST	6,820 0.157
1078 40120-2-8A	001710 VERA AVE	6,814 0.156
1079 31260A	001408 LANGSTON ST	6,810 0.156
1080 46910-2-1	001800 DILLARD ST	6,791 0.156
1081 7660-4-12B	004305 AVE J	6,784 0.156
1082 39370-C-6	001516 LLOYD AVE	6,783 0.156
1083 39370-B-10	001704 LLOYD AVE	6,782 0.156
1084 474154	005193 CHARLENE ST	6,776 0.156
1085 474158	005192 CHARLENE ST	6,766 0.155
1086 31755-5-16	005101 FITZHUGH AVE	6,763 0.155
1087 7660-4-L4	001724 S HUGHES AVE	6,755 0.155
1088 40820-4-4C	005408 ANDERSON ST	6,754 0.155
1089 46910-5-12	005217 DUNBAR ST	6,753 0.155
1090 40820-4-3C	005420 ANDERSON ST	6,743 0.155
1091 31755-4-19	005005 FITZHUGH AVE	6,735 0.155
1092 4741512	005228 VELMA DR	6,732 0.155
1093 44920H	005113 AVE G	6,731 0.155
1094 46910-4-5	001745 DILLARD ST	6,728 0.154
1095 40140-3-7	002224 BETHUNE ST	6,726 0.154
109635190-13-9R	002109 CARVERLY DR	6,721 0.154
1097 4060051	004732 WILLIE ST	6,716 0.154
1098 11030-1-12R	004709 CRENSHAW AVE	6,715 0.154
1099 40820-11-4A-11	005408 TURNER ST	6,715 0.154
1100 40120-5-6A	001820 VERA AVE	6,704 0.154
1101 312602A	001316 LANGSTON ST	6,691 0.154
1102 A 291-34	001908 AMANDA AVE	6,689 0.154
1103 40820-10-10-11	003412 STALCUP RD	6,686 0.153
1104 46910-7-4	001713 DILLARD ST	6,684 0.153
1105 39370-A-17	001928 LLOYD AVE	6,681 0.153
1106 40820-4-7D	005413 COTTEY ST	6,679 0.153
1107 6630-X-13-30	005804 EISENHOWER DR	6,665 0.153

1108 31750-5-25	003305 CARVERLY DR	6,665 0.153
1109 46910-7-3	001709 DILLARD ST	6,663 0.153
1110 7660-4-L3	001720 S HUGHES AVE	6,660 0.153
1111 4770521	005412 RICKENBACKER PL	6,658 0.153
1112 40120-2-7A	001708 VERA AVE	6,651 0.153
1113 38340-2-1-10	002500 SHERATON DR	6,648 0.153
1114 A 411-32G	001808 STALCUP RD	6,646 0.153
1115 252401B	005005 RAMEY AVE	6,643 0.153
1116 39370-B-13	001716 LLOYD AVE	6,642 0.152
1117 31260F	001458 LANGSTON ST	6,641 0.152
1118 10605-2-9	001512 LINDSEY ST	6,637 0.152
1119 10605-4-5	001617 LINDSEY ST	6,636 0.152
1120 46910-3-3	002008 DILLARD ST	6,629 0.152
1121 25210-4-1	002207 LENA ST	6,628 0.152
1122 40140-1-12	002144 BETHUNE ST	6,624 0.152
1123 44260-2-9	005171 VELMA DR	6,619 0.152
1124 A 291-34A	001821 LANGSTON ST	6,618 0.152
1125 10720-1-19	002300 GARRISON AVE	6,613 0.152
1126 31755-6-3	002609 WALKER ST	6,607 0.152
1127 25210-4-7	002317 LENA ST	6,605 0.152
1128 40820-4-9D	005429 COTTEY ST	6,603 0.152
1129 40820-4-2F	005437 ALTER DR	6,599 0.151
1130 4741511	005237 VELMA DR	6,597 0.151
1131 10605-2-11	001504 LINDSEY ST	6,586 0.151
1132 40120-2-14	001717 ETTA ST	6,579 0.151
1133 46910-13-5B-10	005304 RUDD ST	6,578 0.151
1134 19240-4-10	004759 RAMEY AVE	6,575 0.151
1135 39370-B-5	001620 LLOYD AVE	6,575 0.151
1136 19240-4-12	004759 RAMEY AVE	6,572 0.151
1137 39370-A-9	001828 LLOYD AVE	6,570 0.151
1138 9450-10-8A	005321 BOOKER T ST	6,570 0.151
1139 25210-4-10	002405 LENA ST	6,564 0.151
1140 10605-1-4	001404 LINDSEY ST	6,562 0.151
1141 40820-4-9B	005429 COTTEY ST	6,551 0.150
1142 25290-1-25	004934 CHAPMAN ST	6,548 0.150
1143 39370-B-1	001524 LLOYD AVE	6,547 0.150
1144 37310-4-16	003741 BURNICE DR	6,547 0.150

1145 469077D	002201 BETHUNE ST	6,544 0.150
1146 10605-6-2	001313 LINDSEY ST	6,543 0.150
1147 31755-2-15	005027 SUNSHINE DR	6,539 0.150
1148 40120-3-3-10	001609 EFFIE ST	6,535 0.150
1149 19240-6-1	002000 LANGSTON ST	6,532 0.150
1150 9450-10-8D	005309 BOOKER T ST	6,525 0.150
1151 46910-5-6	001817 DILLARD ST	6,524 0.150
1152 40820-10-10-12	003408 STALCUP RD	6,522 0.150
1153 4741514	005232 VELMA DR	6,517 0.150
1154 39370-C-5	001516 LLOYD AVE	6,516 0.150
1155 19030-4-7	001913 ANDREW AVE	6,513 0.150
1156 44260-3-12	005159 CAROL AVE	6,512 0.149
1157 40120-9-4	004906 WILLIE ST	6,509 0.149
1158 40820-4-3D	005420 ANDERSON ST	6,508 0.149
1159 44260-2-6	005170 CHARLENE ST	6,506 0.149
1160 39370-5-4	001512 S EDGEWOOD TERR	6,505 0.149
1161 40820-4-6B1	002929 BURGER ST	6,500 0.149
1162 39370-B-7	001626 LLOYD AVE	6,496 0.149
1163 40820-4-6B2	002933 BURGER ST	6,470 0.149
1164 4741510	005233 VELMA DR	6,469 0.149
1165 46910-2-6	001820 DILLARD ST	6,467 0.148
1166 19240-6-20	002001 S EDGEWOOD TERR	6,455 0.148
1167 31755-3-13	002529 WALKER ST	6,452 0.148
1168 40820-4-5D	002907 BURGER ST	6,451 0.148
1169 4228016-15	002428 LANGSTON ST	6,436 0.148
1170 44920B	005035 AVE G	6,425 0.148
1171 4770524-B	005400 RICKENBACKER PL	6,420 0.147
1172 25210-3-21	004941 RAMEY AVE	6,416 0.147
1173 39370-5-3	001508 S EDGEWOOD TERR	6,400 0.147
1174 7660-4-L1	001712 S HUGHES AVE	6,393 0.147
1175 467604	004841 AVE G	6,377 0.146
1176 19030-1-7	001909 BIRDELL ST	6,376 0.146
1177 19240-2-2-10	002004 AMANDA AVE	6,375 0.146
1178 24500-2-22B-30	005147 CHAPMAN ST	6,368 0.146
1179 25210-3-13	004909 RAMEY AVE	6,367 0.146
1180 7660-4-L2	001716 S HUGHES AVE	6,361 0.146
1181 188907E	002701 MARLIN ST	6,359 0.146

1182 40820-9-12-12	003420 BURGER ST	6,353 0.146
1183 40140-1-11	002140 BETHUNE ST	6,343 0.146
1184 10720-1-7	002229 MILLER AVE	6,339 0.146
1185 46910-3-1	002000 DILLARD ST	6,328 0.145
1186 33990-1-5	001628 LINDSEY ST	6,327 0.145
1187 9450-10-8C	005313 BOOKER T ST	6,300 0.145
1188 9450-10-8B	005317 BOOKER T ST	6,300 0.145
1189 27070-4-3B	004321 E ROSEDALE ST	6,295 0.145
1190 46910-6-9	005212 DUNBAR ST	6,285 0.144
1191 44920G	005109 AVE G	6,281 0.144
1192 44920F	005105 AVE G	6,267 0.144
1193 37735-1-7	002008 EDMONIA CT	6,263 0.144
1194 188903B	002604 MARLIN ST	6,253 0.144
1195 7660-4-5A	004332 AVE H	6,250 0.143
1196 44920C	005039 AVE G	6,248 0.143
1197 11030-5-8	004728 FORBES CT	6,247 0.143
1198 40820-4-3A	005412 ANDERSON ST	6,238 0.143
1199 37310-4-13	003748 RADFORD RD	6,222 0.143
1200 35190-13-3	002003 CARVERLY DR	6,220 0.143
1201 40820-9-12-11	003416 BURGER ST	6,205 0.142
1202 330207	005074 WILLIE ST	6,184 0.142
1203 38340-2-6	002512 SHERATON DR	6,170 0.142
1204 31755-3-14	002525 WALKER ST	6,166 0.142
1205 10653-2-2-71	003133 EASTCREST CT	6,162 0.141
1206 39370-B-14	001720 LLOYD AVE	6,157 0.141
1207 37735-1-5	004913 ELGIN ST	6,152 0.141
1208 19030-5-25	001916 STALCUP RD	6,150 0.141
1209 44260-1-3	005159 CHARLENE ST	6,131 0.141
1210 44260-3-2	005154 VELMA DR	6,128 0.141
1211 44260-3-9	005171 CAROL AVE	6,126 0.141
1212 19070-4-18C	004907 GARDEN LN	6,118 0.140
1213 406005H	004728 WILLIE ST	6,118 0.140
1214 40140-3-1	002200 BETHUNE ST	6,093 0.140
1215 16480-2B-26	005112 FITZHUGH AVE	6,091 0.140
1216 40820-4-3B	005416 ANDERSON ST	6,080 0.140
1217 31755-1-5-10	004954 RAMEY AVE	6,080 0.140
1218 40820-6-7-11	002913 DILLARD ST	6,080 0.140

121925210-3-8	004932 HARLEM ST	6,063 0.139
1220 19030-3-30	001736 WISEMAN AVE	6,044 0.139
1221 35190-25-C27-B	005545 BONG DR	6,025 0.138
1222 25210-1-4	004917 CALLAHAN ST	6,014 0.138
1223 46730-C-16	002520 BIRDELL CT	6,008 0.138
1224 40820-19-10C	004927 TURNER ST	6,006 0.138
1225 46910-4-2	001733 DILLARD ST	6,006 0.138
1226 40120-3-8-31	004937 KATY ST	5,995 0.138
1227 44920I	005117 AVE G	5,994 0.138
1228 39370-3-1	001710 N EDGEWOOD TERR	5,976 0.137
1229 44920D	005043 AVE G	5,972 0.137
1230 10605-2-10	001508 LINDSEY ST	5,963 0.137
1231 40120-5-7A	004933 WILLIE ST	5,961 0.137
1232 40820-8-1-11	002600 LENA ST	5,953 0.137
1233 44260-1-1	005151 CHARLENE ST	5,950 0.137
1234 44920A	005031 AVE G	5,948 0.137
1235 46910-14-5-10	001912 BIRDELL ST	5,946 0.136
1236 40130-1-6	001613 LIBERTY ST	5,932 0.136
1237 7660-10-6B	004340 AVE M	5,921 0.136
1238 40120-7-3A	005000 WILLIE ST	5,920 0.136
1239 477051-B	005401 RAMEY AVE	5,917 0.136
1240 44920E	005101 AVE G	5,904 0.136
1241 33990-1-4	001624 LINDSEY ST	5,896 0.135
1242 25210-3-22-10	004945 RAMEY AVE	5,889 0.135
1243 25210-3-14	004913 RAMEY AVE	5,888 0.135
1244 40820-4-4E	005406 ANDERSON ST	5,879 0.135
1245 40820-1-5-13	002801 BURGER ST	5,879 0.135
1246 19240-2-1	002000 AMANDA AVE	5,871 0.135
1247 25210-2-22	004945 HARLEM ST	5,861 0.135
1248 46910-6-8	005216 DUNBAR ST	5,857 0.134
1249 40820-4-7A	005408 ALTER DR	5,856 0.134
1250 46730-B-6	002420 WILLSPOINT CT	5,847 0.134
1251 19030-2-14	001609 BIRDELL ST	5,834 0.134
1252 A 291-9	001500 AMANDA AVE	5,829 0.134
1253 46910-4-6	001749 DILLARD ST	5,819 0.134
1254 44260-2-2	005154 CHARLENE ST	5,813 0.133
1255 25210-1-7	004929 CALLAHAN ST	5,807 0.133

1256 10790-11-12A	004925 FRESHFIELD RD	5,785 0.133
1257 46910-5-13	005221 DUNBAR ST	5,752 0.132
1258 46730-C-7	002503 BIRDELL CT	5,743 0.132
1259 4770517	005428 RICKENBACKER PL	5,741 0.132
1260 25210-3-2	004908 HARLEM ST	5,737 0.132
1261 40820-17-10E	005133 PINSON ST	5,720 0.131
1262 39370-B-2	001600 LLOYD AVE	5,691 0.131
1263 A1914-1F03C	002405 BIRDELL CT	5,686 0.131
1264 27010-1-24	004917 CHAPMAN ST	5,684 0.130
1265 25210-2-19	004933 HARLEM ST	5,684 0.130
1266 25210-2-11	004944 CALLAHAN ST	5,668 0.130
1267 25210-3-18	004931 RAMEY AVE	5,665 0.130
1268 25210-3-10	004940 HARLEM ST	5,662 0.130
1269 27010-2-20	005129 CHAPMAN ST	5,658 0.130
1270 7660-4-5B	004332 AVE H	5,651 0.130
1271 406005A	001901 N EDGEWOOD TERR	5,648 0.130
1272 40130-1-3	001613 HILL ST	5,623 0.129
1273 25210-3-20-10	004937 RAMEY AVE	5,616 0.129
1274 40820-4-6A	002615 BURGER ST	5,607 0.129
1275 40820-4-7C	005409 COTTEY ST	5,601 0.129
1276 27010-2-34	005009 CHAPMAN ST	5,595 0.128
1277 40820-5-6B	005403 PINSON ST	5,590 0.128
1278 27010-2-3	005008 ELGIN ST	5,588 0.128
1279 477055	005417 RAMEY AVE	5,575 0.128
1280 46730-B-15	002518 WILLSPOINT CT	5,571 0.128
1281 7660-10-6D	002112 S HUGHES AVE	5,550 0.127
1282 37310-4-14	003749 BURNICE DR	5,529 0.127
1283 A 291-2C	001409 S EDGEWOOD TERR	5,525 0.127
1284 46730-C-22	002508 BIRDELL CT	5,513 0.127
1285 46730-B-8	002430 WILLSPOINT CT	5,512 0.127
1286 27010-2-27	005105 CHAPMAN ST	5,508 0.126
1287 40120-3-2-10	001607 EFFIE ST	5,507 0.126
1288 46730-C-9	002509 BIRDELL CT	5,504 0.126
1289 A 291-34B	001823 LANGSTON ST	5,488 0.126
1290 40140-1-1	002100 BETHUNE ST	5,485 0.126
1291 3210-1-18	004808 WILLIE ST	5,483 0.126
1292 A 291-7	001416 AMANDA AVE	5,460 0.125

1293 27010-2-24	005113 CHAPMAN ST	5,454 0.125
1294 25210-3-6	004924 HARLEM ST	5,436 0.125
1295 46730-B-4	002412 WILLSPOINT CT	5,413 0.124
1296 37735-1-2	001911 AMANDA AVE	5,398 0.124
1297 46730-B-7	002424 WILLSPOINT CT	5,386 0.124
1298 46730-B-17	002420 WILLSPOINT CT	5,378 0.123
1299 27010-1-18	004929 CHAPMAN ST	5,371 0.123
1300 A1914-1F05	002412 BIRDELL CT	5,365 0.123
1301 477053	005409 RAMEY AVE	5,362 0.123
1302 477052	005405 RAMEY AVE	5,360 0.123
1303 46730-C-28	002418 BIRDELL CT	5,357 0.123
1304 27010-1-10	004926 ELGIN ST	5,347 0.123
1305 46730-C-24	002504 BIRDELL CT	5,331 0.122
1306 3210-1-19	004804 WILLIE ST	5,327 0.122
1307 3210-1-9	004833 WILLIE ST	5,320 0.122
1308 27010-2-4	005012 ELGIN ST	5,304 0.122
1309 44260-2-7B	005174 CHARLENE ST	5,297 0.122
1310 188909D	002514 DILLARD ST	5,293 0.122
1311 40820-4-4B	005406 ANDERSON ST	5,287 0.121
1312 46910-13-5B-60	address not listed	5,281 0.121
1313 4770523	005404 RICKENBACKER PL	5,263 0.121
1314 27010-2-17	005124 ELGIN ST	5,260 0.121
1315 27010-1-16	004933 CHAPMAN ST	5,256 0.121
1316 27010-2-25	005109 CHAPMAN ST	5,255 0.121
1317 27010-2-10	005036 ELGIN ST	5,247 0.120
1318 31755-6-14	005111 SUNSHINE DR	5,244 0.120
1319 338603-10	001201 TIERNEY RD	5,237 0.120
1320 46730-B-9	002432 WILLSPOINT CT	5,233 0.120
1321 ID not listed	address not listed	5,223 0.120
1322 188905E	005123 FITZHUGH AVE	5,210 0.120
1323 27010-2-31	005021 CHAPMAN ST	5,196 0.119
1324 A 33-3	004801 E ROSEDALE ST	5,196 0.119
1325 21370-3-1	004200 LORIN AVE	5,192 0.119
1326 A1914-1F02	005332 RAMEY AVE	5,192 0.119
1327 27010-2-7	005024 ELGIN ST	5,189 0.119
1328 27070-1-1	001100 BRADLEY ST	5,184 0.119
1329 27070-1-5	001116 BRADLEY ST	5,181 0.119

1330 27010-2-28	005101 CHAPMAN ST	5,180 0.119
1331 27010-2-36	005001 CHAPMAN ST	5,171 0.119
1332 4770520	005416 RICKENBACKER PL	5,159 0.118
1333 46730-B-14	002514 WILLSPOINT CT	5,158 0.118
1334 27010-2-6	005020 ELGIN ST	5,142 0.118
1335 3210-1-20	004800 WILLIE ST	5,142 0.118
1336 27070-1-2	001102 BRADLEY ST	5,118 0.117
1337 1889010D	002504 DILLARD ST	5,089 0.117
1338 152001B	001500 LANGSTON ST	5,078 0.117
1339 188909H	002519 MARLIN ST	5,073 0.116
1340 46910-6-7	005225 ELGIN ST	5,061 0.116
1341 188909A	002506 DILLARD ST	5,046 0.116
1342 16480-4D-5	002941 WALKER ST	5,045 0.116
1343 46730-C-8	002505 BIRDELL CT	5,044 0.116
1344 40820-1-5-15	005403 ANDERSON ST	5,037 0.116
1345 4770522	005408 RICKENBACKER PL	5,037 0.116
1346 37735-1-3	001917 AMANDA AVE	5,029 0.115
1347 188909F	002517 MARLIN ST	5,029 0.115
1348 3210-1-4	004813 WILLIE ST	5,027 0.115
1349 27010-2-29	005029 CHAPMAN ST	5,019 0.115
1350 46910-13-6-11	005217 WILLIE ST	5,010 0.115
1351 27010-1-6	004918 ELGIN ST	4,999 0.115
1352 10120-2-17B	004918 FITZHUGH AVE	4,995 0.115
1353 27070-1-4	001112 BRADLEY ST	4,983 0.114
1354 46730-C-5	002421 BIRDELL CT	4,973 0.114
1355 A1914-1F03	002401 BIRDELL CT	4,971 0.114
1356 46730-B-16	002422 WILLSPOINT CT	4,950 0.114
1357 3210-1-1	004801 WILLIE ST	4,948 0.114
1358 A 291-15A	001604 AMANDA AVE	4,948 0.114
1359 27070-1-8	001128 BRADLEY ST	4,946 0.114
1360 31755-4-6B	005003 FITZHUGH AVE	4,942 0.113
1361 7660-3-5-11	004330 E ROSEDALE ST	4,934 0.113
1362 27070-1-7	001124 BRADLEY ST	4,897 0.112
1363 27010-2-26	005107 CHAPMAN ST	4,866 0.112
1364 27070-1-6	001120 BRADLEY ST	4,863 0.112
1365 A 411-10B	004901 KATY ST	4,862 0.112
1366 25210-3-7	004928 HARLEM ST	4,858 0.112

1367 A 291-12	001512 AMANDA AVE	4,844 0.111
1368 46730-C-31	002404 BIRDELL CT	4,841 0.111
1369 188907J	002700 DILLARD ST	4,813 0.110
1370 10120-2-17A	004926 FITZHUGH AVE	4,804 0.110
1371 10120-1-23-11	002512 VILLAGE CREEK RD	4,786 0.110
1372 46730-C-27	002420 BIRDELL CT	4,776 0.110
1373 188905F	005125 FITZHUGH AVE	4,758 0.109
1374 46730-B-1	005336 RAMEY AVE	4,731 0.109
1375 ID not listed	address not listed	4,730 0.109
1376 A 411-28A	005065 WILLIE ST	4,700 0.108
1377 31755-6-7	005120 DRAPER ST	4,695 0.108
1378 A 291-14	001516 AMANDA AVE	4,690 0.108
1379 A 291-16	001606 AMANDA AVE	4,686 0.108
1380 27010-2-14	005112 ELGIN ST	4,681 0.107
1381 27010-1-8	004922 ELGIN ST	4,676 0.107
1382 31755-6-6	005116 DRAPER ST	4,663 0.107
1383 188907H	002706 DILLARD ST	4,656 0.107
1384 40120-3-8-32	004941 KATY ST	4,650 0.107
1385 10770-8A-8A1A-60	address not listed	4,630 0.106
1386 27070-1-3	001108 BRADLEY ST	4,627 0.106
1387 A 411-30B01	001921 VINCENNES ST	4,615 0.106
1388 A 291-13	001514 AMANDA AVE	4,610 0.106
1389 46730-C-6	002501 BIRDELL CT	4,593 0.105
1390 A 411-10C	004907 KATY ST	4,589 0.105
1391 31755-6-5	005112 DRAPER ST	4,574 0.105
1392 188904C	002704 MARLIN ST	4,554 0.105
1393 312601B	001314 LANGSTON ST	4,538 0.104
1394 46730-C-3	002417 BIRDELL CT	4,531 0.104
1395 27010-1-12	004960 ELGIN ST	4,530 0.104
1396 27010-1-9	004924 ELGIN ST	4,506 0.103
1397 27010-2-19	005133 CHAPMAN ST	4,495 0.103
1398 40820-12-1-12	003708 STALCUP RD	4,447 0.102
1399 188904B	002702 MARLIN ST	4,383 0.101
1400 27010-2-2	005002 ELGIN ST	4,320 0.099
1401 27010-1-11	004930 ELGIN ST	4,313 0.099
1402 27010-2-35	005005 CHAPMAN ST	4,300 0.099
1403 188904A	002700 MARLIN ST	4,267 0.098

1441 A 395-12M01-60	address not listed	1,472	0.034
1442 19240-2-3-10	002006 AMANDA AVE	1,441	0.033
1443 A1228-3D	address not listed	1,332	0.031
1444 40130-1-4A-60	address not listed	1,252	0.029
1445 35210-4-C	005411 E ROSEDALE ST	1,215	0.028
1446 40120-12-1A-60	address not listed	1,030	0.024
1447 35210-4-B	005321 E ROSEDALE ST	829	0.019
1448 40120-7-3B-60	address not listed	510	0.012
1449 A1224-2A01	006045 RAMEY AVE	389	0.009
1450 10790-12R-1B-60	address not listed	274	0.006

Vacant properties table, (continued).

	High Redevelopment Pote	ntial		
	Property Tax ID	Site Address	Square Feet	Acreage
1	28109B-1-1	004959 E ROSEDALE ST	299,881	6.884
2	15714-1-1R	004000 E LOOP 820 S	255,431	5.864
	A 33-3A	004811 E ROSEDALE ST	201,838	4.634
4	19070-4-20R	004017 FRESHFIELD RD	105,845	2.430
5	19070-8-9	003920 CAREY ST	44,981	1.033
6	388404	006001 E ROSEDALE ST	42,154	0.968
7	40820-17-9	005125 PINSON ST	40,771	0.936
8	19070-6-13	005019 WILBARGER ST	40,111	0.921
9	19070-7-3	004217 HILLDALE RD	34,926	0.802
10	7660-16-7	001523 S HUGHES AVE	33,491	0.769
11	16480-1-5	002828 WALKER ST	30,326	0.696
12	A 395-12I	005224 EASTLAND ST	24,549	0.564
13	245702	006017 HART ST	22,358	0.513
14	A 291-28	001700 AMANDA AVE	21,053	0.483
15	40820-12-6B	005404 COX ST	20,952	0.481
16	16110-1-9A	005033 ELGIN ST	19,277	0.443
17	40820-10-4-11	005408 PINSON ST	19,209	0.441
18	10120-2-18	004920 FITZHUGH AVE	18,872	0.433
19	40820-6-9A	005217 PINSON ST	18,850	0.433
20	40820-5-7A	005409 PINSON ST	18,100	0.416
21	40150-13-7	002200 STALCUP RD	17,988	0.413
22	7660-5-14B	001629 MILLER AVE	17,068	0.392
23	40820-5-9-10	005431 PINSON ST	16,427	0.377
24	40820-8-2	002604 LENA ST	16,046	0.368
25	40150-11-2	005412 ELGIN ST	15,871	0.364
26	46910-13-1	001732 BIRDELL ST	12,353	0.284
27	15680C2	001617 AMANDA AVE	11,588	0.266
28	19070-1-6A	004017 S EDGEWOOD TERR	10,678	0.245
29	25290-1-20	005008 CHAPMAN ST	9,888	0.227
30	46910-8-6-30	001720 DILLARD ST	9,014	0.207
31	19240-5-10	002034 DANNER ST	8,708	0.200
32	39370-2-16	004612 AVE J	8,644	0.198
33	35190-15A-C-B	005517 E ROSEDALE ST	8,559	0.196
34	31755-4-4	002513 VILLAGE CREEK RD	8,538	0.196

Appendix D contains a list of 112 potential redevelopment properties that are located in the Stop Six NEZ.

One-hundred and twelve properties have been identified as likely having redevelopment potential, based on the property's improvement or structure value being significantly less than its land value. The determination of assumed redevelopment potential is based on a ratio of the property's improvement value to its land value. Each property is categorized by the following redevelopment potential: high, moderate to high, or low to moderate.

A total of 73 properties fall into the high redevelopment potential category due to a low ratio (0.01 to 0.25) of the improvement or structure value to the property's land value. The cost to redevelop these properties is expected to be less than one identified as having a low redevelopment potential due to the additional cost of acquiring existing improvements over and above the land cost. On the other hand, properties whose existing improvements could be put to new use with limited renovation expense may still be attractive redevelopment opportunities.

35 40820-14-12B	005323 COX ST	8,472	0.194
36 469077B	002205 BETHUNE ST	8,419	0.193
37 39370-2-17	004608 AVE J	8,398	0.193
38 3190A	001709 S EDGEWOOD TERR	8,347	0.192
39 16480-1-C	005032 FITZHUGH AVE	8,307	0.191
40 7660-3-C	004340 AVE G	8,263	0.190
41 7660-10-1B	004304 AVE M	8,228	0.189
42 39370-3-15	004608 AVE I	8,177	0.188
43 6630-Q-9-A	005932 MACEO LN	8,122	0.186
44 31755-4-28	005029 FITZHUGH AVE	8,007	0.184
45 16615-1-2	006001 HART ST	7,816	0.179
46 19030-2-30	001736 ANDREW AVE	7,511	0.172
47 6630-Q-5-A	005916 MACEO LN	7,470	0.171
48 35190-21-2	005604 RICKENBACKER PL	7,310	0.168
49 46910-3-2	002004 DILLARD ST	7,285	0.167
50 A 411-14D	001603 AMANDA AVE	7,267	0.167
51 39370-A-18	001932 LLOYD AVE	7,183	0.165
52 35190-21-30	005601 LESTER GRANGER ST	7,134	0.164
53 39370-5-2	001504 S EDGEWOOD TERR	7,116	0.163
54 39370-A-15	001920 LLOYD AVE	7,007	0.161
55 1520027	001401 LANGSTON ST	6,916	0.159
56 39370-A-16	001924 LLOYD AVE	6,810	0.156
57 39370-A-14	001916 LLOYD AVE	6,528	0.150
58 10605-3-5	001617 S EDGEWOOD TERR	6,519	0.150
59 10605-2-8	001516 LINDSEY ST	6,512	0.149
60 16480-2B-27	005108 FITZHUGH AVE	6,501	0.149
61 35190-5-10	005601 WAINWRIGHT DR	6,413	0.147
62 9450-10-12	002113 ANDREW AVE	6,386	0.147
63 46730-B-2	002404 WILLSPOINT CT	6,274	0.144
64 3210-1-11	004834 WILLIE ST	5,782	0.133
65 3210-1-13	004828 WILLIE ST	5,411	0.124
66 A 411-10A	004905 KATY ST	5,373	0.123
67 27010-2-30	005025 CHAPMAN ST	5,370	0.123
68 3210-1-12	004832 WILLIE ST	5,370	0.123
69 27010-2-9	005032 ELGIN ST	5,189	0.119
70 7660-9-7-13	001904 S HUGHES AVE	4,977	0.114
71 27010-2-1	005000 ELGIN ST	4,966	0.114
72 27010-2-11	005100 ELGIN ST	4,602	0.106
73 3210-1-7	004825 WILLIE ST	4,489	0.103

High redevelopment potential properties, (continued).

	Moderate to High	Redevelopment Potential		
	Property Tax ID	Site Address	Square Feet	Acreage
1	19070-7-15	004416 CAREY ST	249,744	5.733
2	44581-1-1B	002800 E LOOP 820 S	205,434	4.716
3	44581-1-1A	002850 E LOOP 820 S	162,326	3.727
4	19070-6-23	004232 HILLDALE RD	35,545	0.816
5	7660-16-13	001719 S HUGHES AVE	33,163	0.761
6	19070-8-4	005116 EASTLAND ST	31,740	0.729
7	7660-2-BR1	004208 E ROSEDALE ST	24,569	0.564
8	10790-1-AR2	004600 E BERRY ST	22,700	0.521
9	6840-B-2	005016 E ROSEDALE ST	21,073	0.484
10	40820-18-10A	005019 PINSON ST	18,802	0.432
11	39370-C-2-11	001500 LLOYD AVE	13,649	0.313
12	25210-2-12	002123 AMANDA AVE	9,597	0.220
13	31755-1-12	005011 SUNSHINE DR	8,918	0.205
14	9450-10-13-30	002117 ANDREW AVE	8,673	0.199
15	40120-4-2	001805 EFFIE ST	8,461	0.194
16	44260-3-5	005166 VELMA DR	6,643	0.153
17	19030-5-2	002013 WISEMAN AVE	6,642	0.152
18	16480-3C-12	005133 SEARS DR	6,520	0.150
19	474156	005184 CHARLENE ST	6,306	0.145
20	10770-1-23RC-C	005121 E BERRY ST	6,177	0.142
21	31260C	001416 LANGSTON ST	6,069	0.139

Twenty-one properties are categorized as having moderate to high redevelopment potential, based on a ratio of structure value to land value being 0.251 to 0.50.

These 21 properties range in size from 5.7 acres to less than one acre.

	Low to Moderate	Redevelopment Potential		
	Property Tax ID	Site Address	Square Feet	Acreage
1	14414-1-2	003700 E LOOP 820 S	268,825	6.171
2	252406	005017 RAMEY AVE	84,328	1.936
3	19070-3-14	004933 WILBARGER ST	69,448	1.594
4	19070-4-23	004009 FRESHFIELD RD	36,604	0.840
5	39598-1-1	005729 E BERRY ST	28,403	0.652
6	A 291-22	001601 LANGSTON ST	18,079	0.415
7	16110-2-1A	002001 AMANDA AVE	17,541	0.403
8	40120-2-16	001705 ETTA ST	12,638	0.290
9	92601-12	002409 LANGSTON ST	10,368	0.238
10	37735-2-1	002001 EDMONIA CT	10,355	0.238
11	7347Z-9-B	004401 E ROSEDALE ST	9,624	0.221
12	25290-2-3	004928 CHAPMAN ST	9,395	0.216
13	19030-3-28	001728 WISEMAN AVE	7,896	0.181
14	40120-6-2B	001808 VINCENNES ST	7,776	0.179
15	46730-A-7	002423 WILLSPOINT CT	7,585	0.174
16	35190-14-A4	002217 CARVERLY DR	7,189	0.165
17	46730-C-17	002518 BIRDELL CT	4,289	0.098
18	31755-4-1-11	005002 SUNSHINE DR	3,924	0.090

Eighteen properties are categorized as having low to moderate redevelopment potential, based on a ratio of structure value to land value of 0.51 to 0.75.

Most of these properties are less than one acre in size.

City of Fort Worth Neighborhood Empowerment Zone (NEZ) Program Overview

What is a Neighborhood Empowerment Zone (NEZ)?

The Neighborhood Empowerment Zone is a segment of a neighborhood, designated as such by the City of Fort Worth eligibility criteria, that can receive incentives to promote affordable housing and economic development, and improve the quality of social services, education, or public safety provided to residents of the NEZ.

What is the Neighborhood Empowerment Zone (NEZ) Program?

The NEZ program is the vehicle by which incentives like building permit fee waivers, release of City liens, and municipal property tax abatements can be granted to homeowners, investor-owners, and developers proposing new construction projects or rehabilitation projects that are located within the NEZ area.

How can I apply for NEZ incentives?

Apply at the Permitting Center Check-in located in City Hall at the south-end lower level. When you apply for a building permit, and if required, a zoning change, staff will assess your project at that time to determine if it is NEZ eligible. If it meets all criteria, you will receive notice that your project has been certified to receive NEZ incentives.

How long will it take before I know if I am certified to receive NEZ incentives? 5 to 7 days.

What are some of the criteria for becoming certified to receive NEZ incentives?

- The property must be located in a NEZ area.
- The proposed rehab must be 30% or more than the TAD improvement value of the property.
- The property must be zoned properly.
- The property is a permanent structure, and not a mobile structure.
- The owner/developer is not delinquent in paying taxes and does not have any City liens against any property they own.
- The owner/developer has not been subject to a Building Standards Commissions' order of Demolition where their property was demolished within the last five (5) years.
- The property has received City Council support if it is a liquor store or package store.

Are there any fees associated with participating in this program?

Yes. There is an application fee of \$25 for all Basic Incentives excluding tax abatements. The application for residential tax abatements is \$100. The application fee for multifamily, commercial, industrial, community facilities, and mixed-use devel-

opment projects is one-half of one percent (0.5%) of the proposed Project's Capital Investment, with a \$200 minimum not to exceed \$2,000. If you are approved for tax abatements, City staff will work with you to finalize the tax abatement agreement with the City.

What City Departments are involved in this program?

- Planning and Development Department NEZ plan preparation, NEZ intake and certification; release of development fee waivers; and release of City liens.
- Housing and Economic Development Department Facilitate designation of new NEZs; recommend changes in NEZ policy; process five and ten year tax abatements; and release of City liens for tax abatement properties.
- Code Compliance Release of trash, demolition, weed, and board-up/open structure liens.
- Transportation/Public Works Community Facility Agreement application fee waivers; paving liens
- Water Department Release of impact fee waivers for water and wastewater

What if I qualify but do not wish to participate in the program?

The owner of the property will be required to sign a NEZ Disclaimer acknowledging that they were informed about the program but declined to participate. Proof of ownership and a copy of the warranty deed will be required.

For more information contact: Planning and Development Department Customer Service Section Telephone: 817-392-2222 Email: devnezprogram@fortworthgov.org, or visit www.fortworthgov.org, (navigate to the Housing and Economic Development webpage).

Article 8. NonResidential District Use Table

4.800 Allowed Uses

The table on the following pages sets forth the uses permitted within the nonresidential districts.

4.801 Key to Table Designations

A. Permitted Uses (P)

A "P" in a cell indicates that a use is allowed by right in the respective zoning district. Permitted uses are subject to all other applicable regulations of this Zoning Ordinance. A "P*" in any cell means that supplemental use standards apply (See 5 'Supplemental Use Standards'). The specific section number of the standard is noted in the right-hand column, titled "Supplemental Standards".

B. Special Exception Uses (SE)

An "SE" in a cell indicates that a use is allowed only if reviewed and approved as a special exception use, in accordance with the review procedures of Chapter 3.Article 3. An "SE*" in any cell means that supplemental use standards apply (See 5 'Supplemental Use Standards'). The specific section number of the standard is noted in the right-hand column, titled "Supplemental Standards".

C. Uses Not Allowed

An empty cell indicates that a use is not allowed in the respective zoning district.

D. Supplemental Use Standards (*)

The numbers contained in the right-hand column of the table are references to additional standards and requirements that may apply to the use listed. Standards referenced in this column apply only in zoning districts where the designation includes a "*".

E. Use Also Included on Residential District Use Table (<<)

The "«" symbol in the second column from the right indicates this use can also be found in the Residential District Use Table in Article 6.

4.802 Unlisted Uses

Additional uses have been interpreted as part of or similar to many of the uses listed in the table. The full list of such uses is included in Appendix C, Use Index. If a use is not listed, then the Board of Adjustment shall, upon the request of any interested party and pursuant to the procedures set forth in Chapter 3, Article 2, make a determination within which district, if any, a proposed use is allowed. All uses may be permitted through PD approval by City Council.

USE					NONRE	SIDENT	IAL DIS	FRICTS														In	Supple-mental
		COM	IERCIA	L						INDUS	TRIAL							SPECIA	L			Res Table	Stda.
		ER	E	MU-1	MU-1G	FR	F	G	н	1	MU- 2	MU-2G	J	к	AG	CF	TU	NS-T4R	NS-T4	NS-T5	PD	1	
RESIDENTIAL US	ES																						
Household Living	One-family detached dwelling			P	P*						P				P"			P	Р	P		α	4.200 (AG) Lots not
																							> 10,000 S. F.(MU-1G)
	One-family-attached (townhouse, rowhouse)		\square	P	Р				Р		P	P					Р	P	Р	P		α	
	Multifamily dweiling (apartment)			Р	P				Р		P	P					Р	P	Р	P		α	4.305B, 6.506
	One dwelling unit when part of a business			P	Р	P	P	P	Р	Р	P	P	Р	Р				P	Р	P			
Group Living	Community home			P*	P"						P"	P*				P*	P"	P*	P*	P"		α	5.11
	Group home I			P*	P*						P"	P"				P*		P"	P*	P"		¢	5.115
	Group home II			P"	P*						P"	P"				P"		P"	P*	P"		¢	5.115
	Haifway house																				PD	¢	4.305B
	Shelter																				PD		
PUBLIC & CIVIC	USES																						
Education	College or university			Р	Р	P	P	Р	Р	P*	P	P	Р	Р	P	P	Р	P	Р	Р			
	Day care center (child or adult)	Р	Р	Р	Р	P	P	Р	Р	Р	P	P	Р	Р		P	Р	P	Р	Р		¢	
	Kindergarten	Р	Р	Р	P	P	P	Р	Р	Р	P	P	Р	Р		P	Р	P	Р	P			
	School, elementary or secondary (public or private)	P	Р	P	P	P	P	P	P	P	P	P	P	Р	P	P	P	P	Р	P		¢	
Government	Animai shelter													Р									
	Correctional facility									Р			Р	Р									
	Government maintenance facility									Р			Р	Р	P	P							
	Government office facility	Р	Р	Р	P	P	P	P	Р	Р	P	P	Р	Р	P	P	Р	P	Р	P		¢	
	Museum, library or fine art center	Р	Р	Р	P	P	P	P	Р	Р	P	P	Р	Р	P	P	Р	P	Р	P		¢	
	Probation or parole office					P"	P"	P"	P*	P.	P"	P*	P.	P*			P*			P"			5.127
Health Care	Ambulance dispatch station	Р	Р			P	P	Р	Р	Р	P	P	Р	Р		P	Р	P	P	P		α	
Facilities	Assisted living facility		Р	Р	Р	P	P	P	Р		P	P				P	Р	P	P	P			
	Blood bank					P	P	P	Р	Р	P	P	Р	Р		P	Р	P	Р	P			
-	Care facility	Р	Р	Р	Р	P	P	P	Р	Р	P	P	Р	Р		P	Р	P	P	P			
	Health services facility; including doctor's office or medical clinic	P	P	P	P	P	P	P	P	P	P	P	P	P		P	P	P	P	P			
	Hospice	Р	Р	Р	Р	P	P	P	Р	Р	P	P	Р	Р		P	Р	P	P	P		¢	
	Hospital	P	Р	Р	Р	P	P	P	Р	Р	P	P	P	Р		P	Р	P	P	P			
	Massage Therapy and Spa		Р	Р	Р	P	P	Р	Р	Р	P	P	Р	Р		P	Р	P	Р	P			
	Nursing home (with full medical services)		Р	P	P	P	P	P	Р	Р	P	P	P	Р		P	P	P	Р	P			

Appendix F — Zoning Ordinance—Nonresidential Use Table

USE					NONRE	SIDENT	IAL DIS	TRICTS														in Den	Supple-men
		COMM	IERCIA	Ĺ						INDU	STRIAL							SPECIAL				Res Table	Stde.
		ER		MU-1	MU-1G	FR	F	G	н	1	MU- 2	MU-2G	J	к	AG	CF	τυ	NS-T4R	NS-T4	NS-T5	PD		
Recreation	Center, community recreation or weifare	P	P	P	P	P	P	Р	Р	Р	P	P	P	Р	P	P	Р	P	Р	P		α	
	Center, community recreation or welfare, private or non-profit	SE	Р	P	P	P	P	P	P	Р	P	P	P	Р	P	P	Р	P	Р	P		¢	
	Country club (private)	Р	Р	Р	Р	P	Р	Р	Р	Р	P	P	Р	Р	P	P	Р	P	Р	P		α	
	Country club (public)															P							
	Golf course		Р	P	P	P	Р	Р	Р	Р	P	P	Р	Р		P		P	Р	P		α	
	Golf driving range					P	P	Р	Р	Р	P	P	Р	Р		P	P			P		α	
	Park or playground (public or private)		Р	P	P	P	P	P	P	Р	P	P	P	Р	SE	P	P	P	Р	P		¢	
Religious	Place of worship	Р	Р	Р	Р	P	P	Р	Р	Р	P	P	Р	Р	P	P	Р	P	Р	P		α	
	Place of worship auxiliary use	SE	SE	SE	SE	SE	SE	SE	Р	Р	P	P	Р	Р	SE	P	Р	P	Р	P			
Utilities	Electric power substation	SE	SE	SE	SE	SE	SE	SE	SE	SE	P	P	Р	Р	P	SE	Р	SE	SE	P		α	
	Power plant or central station light												Р	Р	P	SE							
	Stealth Telecommunication Towers	SE"	P*	P*	P*	P"	P*	P.	P*	P.	P*	P*	P,	P.	SE*	SE"	P*	P*	P*	P.		¢	5.137
	Telecommunications antenna (on structure)	P*	P*	P*	P*	P*	P*	P.	P*	p.	P"	P*	P,	P.		P*	P*	P*	P.	P.		¢	5.136
	Telecommunications tower	SE*	SE*	SE*	SE*	SE"	SE*	P.		P.	SE	SE	P*	P.	SE*	SE"	P*	SE"	SE*	SE"		α	5.137
	Utility transmission or distribution line, Natural Gas Compressor Stations	SE*	SE"	SE*	SE*	SE"	SE"	SE"	SE*	P*	SE*	SE"	P.	p.	P.	SE"	P*	P*	P*	P"		α	5.140
	Wastewater (sewage) treatment facility									Р			P	Р		SE							
	Water supply, treatment or storage facility	SE	SE	SE	SE	SE	SE	SE	SE	P			P	Р	P	P		SE	SE	SE		α	

USE					NONR	ESIDENT	IAL DIST	TRICTS														In	Supple-mental
		COM	MERCI/	NL.						INDUST	TRIAL							SPECI	AL			RES Table	Stds.
		ER	E	MU-1	MU- 1G	FR	F	G	н	1	MU-2	MU- 2G	J	к	AG	CF	TU	NS- T4R	NS- T4	NS- T5	PD		
COMMERCIAL	USES				IG							26						THIC	14	10			
Entertainment	Amusement, Indoor		P	P	P		P	P	P	P	Р	P	P	Р	-	-	P	P	Р	P		<u> </u>	
and Eating	Amusement, outdoor		r	-	-	P	P	P	P	P	P	P	P	P	-	-	P	-	r -			<u> </u>	
						F	-	<u>۲</u>	F	P	P	P	P	P	-	-	P	P	P	P			
	Baseball/softball facility (commercial) Bowling Alley					P	Р	P	P	P	P	P	P	P		-	P	P	P	P			
					P	٢	P	P	P	P	P	P	P	P			P	٢	P	· ·		<u> </u>	
	Bar, tavern, cocktall lounge; club, private or teen				Р		Р	P	Р	Р	Р	Р	Р	Р			Р		Р	P			
	Circus												P	Р									
	Club, commercial or business					Р	Р	Р	P	Р	Р	P	P	Р			Р	P	Р	Р			
	Drive-in restaurant or business		P*	P*	P"	Р	Р	Р	P	Р	P*	P"	P	Р				P"	P*	P"			5.112
	Gambling facility (including bingo)																				PD		
	Health or recreation club		Р	Р	P	Р	Р	Р	P	Р	Р	P	P	Р			Ρ	P	Р	Р			
	Indoor Recreation				P	Р	Р	P	P	Р	Р	P	P	Р				P	Ρ	P			
Entertainment	Lodge or civic club		Р	Р	P	Р	Р	Р	P	Р	Р	P	P	Р		SE		P	Р	Р			
and Eating	Massage parlor						Р	Р	P	Р	Р	P	P	Р									
	Museum/cultural facility		Р	Р	P	Р	Р	Р	P	Р	Р	P	P	Р		Р	Р	P	Р	Р			
	Racing; horse, dog or automotive																				PD*		4.305C
	Restaurant, cafe cafeteria		Р	Р	P	Р	Р	Р	P	Р	Р	P	P	Р			Р	P	Р	Р			Chap 9, Rest
	Sexually oriented business									P*			P"	P.									5.200
	Shooting or weapons firing range																				PD*		4.305C
	Stable, commercial, riding, boarding or rodeo arena									P*			P*	P.									5.132
	Swimming pool, commercial		P*	P*	P"	P*	P*	P*	P"	P*	P*	P*	P"	P*				P*	P*	P"			5.135
	Theater, drive-in		SE	SE	SE	SE	SE	SE	SE	Р			P	Р									
	Theater, movie theater or auditorium		P*	P*	P"	P	Р	P	P	Р	Р	P	P	Р			Р	P*	P*	P"			5.138
Lodging	Bed and breakfast Inn	P	Р	Р	P	P	Р	P	P	Р	Р	P	P	Р			Р	P	Р	P		α	5.107
	Hotel, motel or inn					P*	P*	P"	P	P*	Р	P	P"	P*			Р			Р			5.116
	Recreational vehicle (RV) park					P*	P*	P"	P"	P*			P"	P*									5.129
Office	Bank, financial institution		Р	Р	P	Р	Р	Р	P	P	Р	P	P	Р			Р	P	Р	Р	\vdash		
	Offices	P	Р	Р	P	Р	Р	Р	P	Р	Р	P	P	Р			Р	P	Р	Р			
Retail Sales & A Service A E	Antique shop		P	Р	P	Р	Р	Р	P	Р	Р	P	P	Р			Р	P	Р	Р			
	Appliance, sales, supply or repair		P*	P*	P"	P*	P*	P*	P"	P"	P*	P"	P"	P*			Р	P*	P*	P"			5.134
	Bakery		Р	P	P	P	Р	Р	P	Р	Р	P	P	Р			Р	P	Р	P			
	Barber or beauty shop	Р	Р	P	P	Р	Р	Р	P	Р	Р	P	P	Р			Р	P	Р	P			
	Boat rental or sales					Р	Р	Р	P	P	Р	P	P	Р			Р			P	1		
	Book, stationery stores or newsstand	P	Р	P	P	Р	Р	Р	P	P	Р	P	P	Р			Р	P	Р	P	1		
	Burglar alarms sales or service	Р	Р			Р	Р	Р	P	Р	Р	P	P	Р			Р	P	Р	Р			

USE					NONR	ESIDENT	IAL DIST	RICTS														in pce	Supple-ment
		COM	MERCI/	NL.						INDUST	RIAL							SPECI	AL			RES Table	Stda.
		ER	E	MU-1	MU- 1G	FR	F	G	н	1	MU-2	MU- 2G	J	к	AG	CF	TU	NS- T4R	NS- T4	NS- T5	PD	1	
	Business college or commercial school		Р	Р	P	P	P	P	P	Р	Р	P	P	Р			P	P	Р	P			
	Caterer or wedding service		P	P	P	P	Р	P	P	P	P	P	P	Р			P	P	P	P	\vdash		
	Clothing/wearing apparel sales, new	P	P*	P*	P*	P*	P*	P"	P"	P*	P*	P"	P"	P*			P	P*	P*	P"	\vdash		5.134
	Clothing/wearing apparel sales, used		P*	P*	P*	P*	P.	P"	P"	P*	P*	P"	P"	P*			Р	P*	P*	P"	\vdash		5.134
	Convenience store		P	Р	P	Р	Р	Р	P	Р	P	P	P	Р			Р	P	Р	Р			
	Copy store or commercial print center without off-set printing		Р	Р	P	P	Р	P	P	P	Р	P	P	Р			P	P	Р	P			
Retail Sales	Dance studio		Р	Р	P	Р	Р	Р	P	Р	Р	P	P	Р			Р	P	Р	Р			
and Service	Dressmaking, custom; millinery shop	P	Р	P	P	Р	Р	Р	P	Р	P	P	P	Р			Р	P	Р	P			
	Duplicating Services		Р	P	P	P*	P.	P"	P"	Р	P	P	P	Р			P	P	Р	P			5.126
	Feed store, no processing/ milling			P	P	Р	Р	Р	P	P	Ρ	P	P	P			Ρ	P	P	Р			
	Firewood sales		P*	P*	P"	P*	P.	P*	P*	P	Ρ	P	P	P			P"	P"	P*	Р			5.113
	Fumiture sales, new and used (office & residential) in a building.		P*	P*	P*	P"	P.	P"	P.	P*	p.	P*	P.	p.			P	P"	P.	P"			5.134
	Furniture uphoistery, refinishing or resale			P	P	P	P	P	P	P	Р	P	P	P			P	P	P	P			
	General merchandise store		P*	P*	P*	P*	P.	P*	P"	P*	P*	P*	P*	P.			Р	P"	P*	P"			5.134
	Greenhouse or plant nursery	SE*	P*	P"	P"	P"	P.	P"	P*	P*	P.	P"	P"	Р	SE		Р	P	Р	Р		¢	5.114, 5.134
	Grocery store, meat market		P"	P*	P"	P*	P"	P*	P"	P"	P.	P*	P"	P*			P	P*	P*	P"			5.134
	Gunsmithing, repairs or sales					Р	Р	Р	P	Р	P	P	P	Р			Р			Р			
	Home improvement store		P"	P"	P"	P*	P.	P"	P"	P"	P*	P"	P"	P.			P	P"	P*	P"			5.134
	Interior decorating		Р	P	P	Р	Р	Р	P	Р	P	P	P	Р			P	P	Р	Р			
	Kennel									P*			P"	p.									5.117
	Large retail store		P*	P*	P"	P*	P.	P*	P"	P*	P*	P*	P"	p.			Р	P"	P*	P"			5.134
	Laundry or dry cleaning collection office	P	P	P	P	P	P	P	P	P	P	P	P	P			P	P	P	P			
	Laundry, dry cleaning or washeterla		Р	P	P	P	Р	P	P	Р	P	P	P	Р			Р	P	Р	P			
	Leather goods shop		Ρ	P	P	Р	Р	Р	P	Р	P	P	P	P			P	P	P	Р			
	Liquor or package store		Ρ	Ρ	P		Р	Ρ	P	Ρ	Ρ	P	P	P			Ρ	P	Ρ	Р			
	Locksmith		Р	Р	P	Р	Р	Р	P	Р	Р	P	P	Р			P	P	Р	Р			
	Medical supplies/ equipment sales or rental	P	P	P	P	P	P	P	P	P	P	P	P	P		P	P	P	P	P			
	Mini-warehouses												P	Р			P						5.143
	Mortuary or funeral home		Р	P	P	Р	P	P	P	P	P	P	P	Р			Р	P	Р	P			
	Newspaper distribution center					P*	P.	P*	P	P	P	P	P	Р			P			P			5.124
	Optician		Р	P	P	Р	Р	Р	P	P	P	P	P	Р			Р	P	Р	Р			
	Pawn shop					P*	P.	P*	P*	P*	P*	P*	P*	P*			Р			P"			5.125 5.134
	Pharmacy (drug store)	Р	Р	Р	P	Р	Р	Р	P	P	P	P	P	Р			Р	P	Р	Р			

USE					NONR	ESIDENT	IAL DIST	RICTS														in DEC	Supple-ment
		COM	MERCI	AL.						INDUST	TRIAL.							SPECI	AL			RES Table	Stds.
		ER	E	MU-1	MU- 1G	FR	F	G	н	'	MU-2	MU- 2G	J	к	AG	CF	τυ	NS- T4R	NS- T4	NS- T5	PD		
	Photograph, portrait/camera shop or photo finishing	P	P	Р	P	P	Р	P	P	Р	P	P	P	Р			Р	P	Р	Р			
	Recording studio		P	Р	P	P	Р	P	P	Р	Р	P	P	Р			P	P*	P*	P"			5.128
	Retali sales, general		P*	P*	P"	P"	P.	P*	P"	P*	P.	P"	P"	P.			Р	P"	P*	P"			5.134
Retall Sales	Saddle or harness, repair or sales			Р	P	Р	Р	Р	P	Р	Р	P	P	Р			Р	P	P	Р			
and Service	Shoe shine shop		Р	Р	P	Р	Р	Р	P	Р	Р	P	P	Р			Р	P	Р	Р			
	Studio, art or photography	P	Р	Р	P	P	Р	Р	P	Р	Р	P	P	Р			P	P	Ρ	P			
	Tailor, clothing or apparel shop		Р	Ρ	P	Ρ	Р	Р	P	Р	Р	P	P	Р			Ρ	P	P	Ρ			
	Tattoo parlor					Ρ	Р	Р	P	Р	Р	P	P	Р			Ρ			Ρ			
	Taxidermist shop		Р	Ρ	P	Ρ	Р	Р	P	Р	Р	P	P	Р			Р	P	P	Ρ			
	Veterinary clinic windoor kennels		P*	P*	P"	P*	P.	P*	P"	P*	P.	P*	P	Р			P"	P"	P*	P"			5.142
	Veterinary clinic wouldoor kennel									P*			P"	Р .									5.142
Vehicle Sales & Service	Auto parts supply, retail			Ρ	P	Ρ	Р	Р	P	Р	Р	P	P	Р			Ρ	P	P	Ρ			
a Service	Automotive repair; paint and body shop					P*	P.	P*	P*	P*	P.	P"	P"	P*			P	P	P	P			5.104
	Car wash, full or self service					SE	SE	SE	SE	P"	P.	P"	P"	P.			P			P"			5.108
	Gasoline sales		Р	Р	P	Ρ	Р	P	P	Р	Р	P	P	Р			P	P	P	Ρ			
	Mobile home or manufactured housing sales									P			P	P									
	Parking area or garage, storage commercial or auxiliary	P*	P*	P"	P"	P*	P.	P"	P"	P"	P.	P*	P"	P"		P*	P	P"	P.	P"		¢	6.202F
	Recreational vehicle (RV) sales/svc									Р	Р	P	P	Р						Р			
	Service station					P"	P.	P*	P"	Р	Р	P	P	Р			Р			Р			5.104
	Truck stop wifuel & accessory services									P			P	P									
	Vehicle junkyard												SE"	SE*									5.141
Ve	Vehicle sales or rental; including automobiles, motorcycles, boats or trailers					Р	P	P	P	P			P	P				P	P	P			
	Vehicle steam cleaning									Р	Р	P	P	Р			Р			Р			

USE					NONRE	SIDEN	TIAL C	DISTRI	CTS													Also	Supple-mental
		CON	MERC	HAL.						INDUS	TRIAL							SPECIA	L			IN RES	Stds.
		ER	E	MU-1	MU-1G	FR	F	G	н	I	MU-2	MU-2G	J	к	AG	CF	TU	NS-T4R	NS-T4	NS-T5	PD	Table	
INDUSTRIAL U	ISES																						
Light Industrial	Assaying													Р			Р			Р			5.103
Services	Assembly of pre-manufactured parts, except for vehicles, trailers, airplanes or mobile homes									P	P	Р	P	P			P		P	P			
	Blacksmithing or wagon shop									P			P	Р									
	Bottling works, milk or soft drinks									P	Р	P	P	P			Р			Р			
	Carpet and rug cleaning									P	Р	Р	P	Р			Р			Р			
Light Industrial	Chicken Battery or brooder												P	P									
Services	Coal, coke or wood yard									P			P	P									
	Crematorium									P			P	P						Р			
	Electroplating									P			P	P						Р			
	Fabricating or manufactured housing, temporary or office building									P			P	P									
	Food processing (no slaughtering)									P	Р	P	P	Р			Р			Р			
	Furniture or cabinet repair or construction									P	Р	Р	P	Р			Р		Р	Р			
	Furniture sales, w/outside storage/display (new/used)									P			P	P									
	Galvanizing, small utensils									P			P	Р									
	Machine shops									P"			P	Р						P"			5.120
	Manufacture of artificial flowers, omaments, awnings, tents, bags, cleaning/polishing preparations, boats under 28th in length, brooms or brushes, buttons & novetties, canvas products, ciothing, sults, coats, or dresses for wholesale trade									P*	P	P	P	P			P"		P	P			5.120
	Manufacture of aluminum, brass or other metals or from bone, paper, rubber, leather and Plastics									P*	P	P	P	P			P"		P	P			5.120
	Manufactured home/RV repair									Ρ			P	Ρ									
	Monument/marble works, finishing and carving only									P	P	P	P	P			P			P			
	Monument works, stone									P	Р	P	P	P			Р			Р			
	Outdoor sales and storage									SE*			SE"	SE*					Р	Ρ			5.133
	Paint mixing or spraying									P			P	P						Р			
	Paper box manufacture									P	Р	P	P	P			Р			Ρ			
	Pattern shop									Р	Р	Р	P	Р			Ρ			Ρ			
	Printing, lithographing, book-binding, newspapers or publishing								P	P	P	P	P	P			P			P			
	Rubber stamping, shearing/punching									P	Р	Р	P	Р			Ρ			Р			
	Rubber stamp manufacture								P	P	Р	Р	P	Р			Ρ			Р			
	Sheet metal shop									P*	P*	P"	P"	Р			P"			P"			5.131
	Warehouse or bulk storage									P"	P*	P"	P"	P*			P"			P"			5.143
	Welding shop, custom work (not structural)									Р	Р	Р	P	Р			Р		Р	Р			

USE					NONRE	SIDEN	ITIAL (DISTRI	CTS													Also	Supple-mental
		CON	MERC	IAL						INDUS	TRIAL							SPECIAL	L			in RES	Stda.
		ER	E	MU-1	MU-1G	FR	F	G	н	1	MU-2	MU-2G	J	к	AG	CF	τu	NS-T4R	NS-T4	NS-T5	PD	Table	
Light Industrial Services	Yards, contractor s, lumber or storage, automobiles, storage yards, building material									SE*			SE"	SE*						P			5.133
	Animal by-products processing													P									
Heavy Industriai &	Batch plant, concrete or asphalt (permanent)													P									
Manufacturing	Brewery, distillery or winery												P	P						Р			
	Brick, clay, glass, shale, tile or terra cotta products manufacture													P									
	Cement products plant												P	P									
	Cement, lime, gypsum or plaster of Paris manufacture																				PD		
	Cotton gin, cotton oli mili, bailing or compress													P									
	Creosote, treatment/ manufacture																				PD		
	Egg cracking or processing													Р									
	Furnace, blast; forge plant, boller works manufacture													P									
	Galvanizing, sheet or structural shapes													Р									
	Gas (natural or artificial) manufacture processing/ storage													P									
	Giue manufacture													Р									
	Grain elevator												P	Р									
	Magnesium casting, machining or fabricating													Р									
	Manufacture of acetylene or oxygen gas, alcohol, computers and related electronic products, aliptanes, automobiles, trucks & tractors (including assembly plants), ball or roller bearings, steel tanks, candles & celluloid, cash registers, cutlery, disinfectants, dextrin, dyestuff, electrical machinery, farm tools, typewriters and vinegar													P									
	Manufacture of basket material, bloycles, boots, boxes, other than paper, caskets, shoes												P	P									
	Manufacture of dies, cores, die-casting moids												P	Р									
Heavy Industrial & Manufacturing	Manufacture, processing/ production of hazardous chemicals																				PD		
manufacturing	Metal casting												P"	Р									5.121
	Metal foundry plant or fabrication plant													P*									5.122
	Metal smelting, reclamation or ore reduction																				PD		
	Metal stamping, dyeing, shearing or punching												P*	P									5.123
	MII, feed or flour												P	Р									
	Mining quarry, dredging or excavation of rock, dirt, gravel, sand, stone																				PD"		4.305D
	Packing plant																				PD		
	Paper or pulp manufacture																				PD		
	Petroleum refining or wholesale storage																				PD		
	Planing mill or woodworking shop												P	Р									

USE				NONRESIDENTIAL DISTRICTS														Also	Supple-mental				
		COMMERCIAL						INDUSTRIAL								SPECIAL				in RES	Stds.		
		ER	Е	MU-1	MU-1G	FR	FR F G		н	I	MU-2	MU-2G	JK		AG	CF	TU	NS-T4R NS-T4		NS-T5 PD		Table	
	Poultry killing or dressing												P	Р									
	Rock, cement crushers & stone quarry																				PD		
	Rolling mill																				PD		
	Soap manufacture													Р									
	Soda or compound manufacture													Р									
	Stoneyard, building stone, cutting, sawing or storage													P									
	Tar distillation/manufacturing													Р									
	Tobacco (chewing) manufacture or treatment													Р									
	Welding shop													Р									
	Airport, aviation field, helistop or landing area	SE	SE	SE	SE	SE	SE	SE	SE	SE	SE	SE	SE	SE	SE	SE		SE	SE	SE			
Transportation	Passenger station			Р	P	Р	P	P	P	Р	Р	Р	P	Р				Р	P	P			
	Railroad freight or classification yard												P	Р									
	Railroad roundhouse or RR car repair shop									P	Р	Р	P	Р									
	Railroad tracks: team, spur, loading or storage									P			P	Р									
	Terminal; truck, freight, rail or water									P*			P	Р									5.139
Transportation	Landfill, recycling center, household hazardous waste or waste tire facility																				PD"		4.305D
Waste Related	Pet cemetery																				PD		
	Recycling collection facility		SE*	SE*	SE*	SE*	SE*	SE*	SE*	P*	P*	P*	P"	P*				SE*	SE*	P"			5.130
	Salvage yard (other than automotive)																				PD		
	Wholesale: bakery, produce market or wholesale house									P	P	P	P	P			Ρ			Р			
Wholesale Trade	Wholesale office or sample room								P	P	P	Р	P	P			Ρ		P	P			

USE					NONRE	SIDENTI	AL DIST	RICTS														in Res	Supple-mental
			COMMERCIAL								INDUSTRIAL						SPECIAL						Stds.
			E	MU-1	MU-1 MU-1G		F	G H		1	MU-2	MU-2G J		к	AG	CF	τυ	NS-T4R	NS-T4	NS-T5	PD	1	
			OTHER	RUSES																			
Agriculture	Agricultural														P"								5.307
	Stockyards or feeding pens (commercial)													P.									5.307
	Gas Drilling & Production	P*	p.	р.	P*	P.	P*	P.	P"	P.	P.	Р*	P*	Р.	P"	P.	P*	P.	P.	P*	P*	α	Ch. 15, City Code
	OII Drilling & Production																				P"		Ch. 15, City Code
			ACCES	SORY L	JSES																		
Accessory Uses	Accessory use or building														P"			P	P	P		α	5.302
	Satellite antenna (dish)	P*	P.	P.	P"	P"	P*	P*	P"	P	Р	Р	P	Р	P"	P.		P"	P.	P	P*	α	5.304
	Stable, stockyards or feeding pens (noncommercial)														P"								5.307
	Storage or display, outside		P*	P.	P"	P"	P"	P"	P"	P	Р	Р						P"	P*	P"			5.306
			TEMPO	ORARY L	JSES																		
Temporary Uses	Amusement, outdoor (temporary)	SE"	SE*	SE*	SE"	SE*	SE*	SE"	SE"	P	Р	P	P	P	Р	SE*		SE"	SE*	SE*	SE*	¢	5.400
Uses	Batch plant, concrete or asphalt (temporary)	SE"	SE"	SE"	SE*	SE.	SE*	SE"	SE"	P	Р	P	P	Р	SE"	SE.					SE*	α	5.401
	Residence for security purposes, temporary		SE"	SE"	SE"	SE"	SE*	SE"	SE"	SE"	SE"	SE*	SE"	SE"				SE"	SE"	SE"			5.404
	Trailer, portable; sales, construction or storage	P	Р	Р	P	P	P	P	P	P	P	P	P	Р	Р	Р		P	Р	P		α	
	Vendor, door-to-door	P*	P*	P*	P*	P*	P*	P*	P*	P"	P.	P*	P*	P*	P"	P*		P*	P*	P*		α	5.406
	Vendor, Food, Non-Potentially Hazardous Food	P*	p.	Р.	P*	P.	P*	P.	P*	P.	P.	P.	P*	Р.	P"	P.		P*	Р*	P.			5.406
	Vendor, Food, Potentially Hazardous Food					P.	P*	P.	P"	P.	p.	P.	P*	Р.	P"	P.		P*	Р*	P*			5.406
	Vendor, Merchandise									P"	P"	P*	P"	P"	P"	P.		P"	P.	P"			5.405
	Vendor, Transient									P"			P"	P.	P"			P"				α	9.101
	Vendor, Translent, Non-Potentially Hazardous Food	P"	Þ.	Р°	P"	P"	P*	P*	P*	P*	P*	P*	P*	Р°	P"	P.		P"	P.	P*			5.406
	Vendor, Transient, Potentially Hazardous Food					P"	P*	P*	P*	P*	P*	P*	P*	Р°	P"	P.		P"	P.	P*			5.406

