

Connecting everyone to the outdoors[™]

Fort Worth Open Space Strategy Report

PROTECTING NATURE, BUILDING COMMUNITY

APPENDICES

Contents

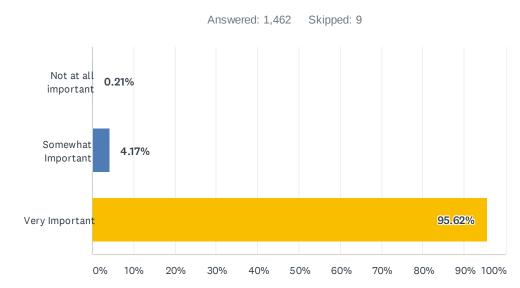
APPENDIX 1: ONLINE SURVEY RESULTS	<u>1</u>
APPENDIX 2: POLICY RESEARCH QUESTIONS	<u>143</u>
APPENDIX 3: EXISTING PLANS WITH OPEN SPACE RECOMMENDATIONS	<u>145</u>
APPENDIX 4: GIS CRITERIA MATRIX	148

Appendix 1 ONLINE SURVEY RESULTS

SURVEY RESPONSES

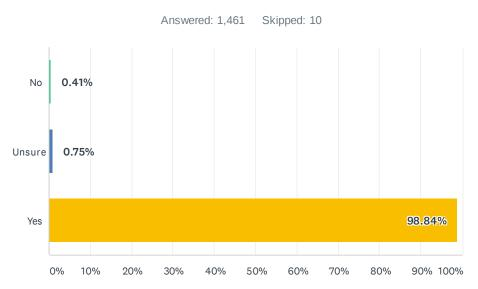
All Respondents

Q1 How important is the conservation of natural areas within Fort Worth to you?



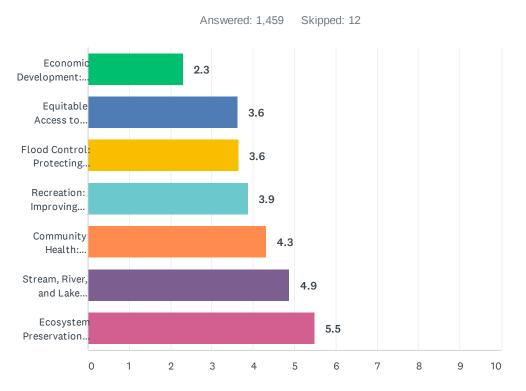
ANSWER CHOICES	RESPONSES	
Not at all important	0.21%	3
Somewhat Important	4.17%	61
Very Important	95.62%	1,398
TOTAL		1,462

Q2 Do you think the City of Fort Worth should establish a permanent program to conserve natural areas for future generations?



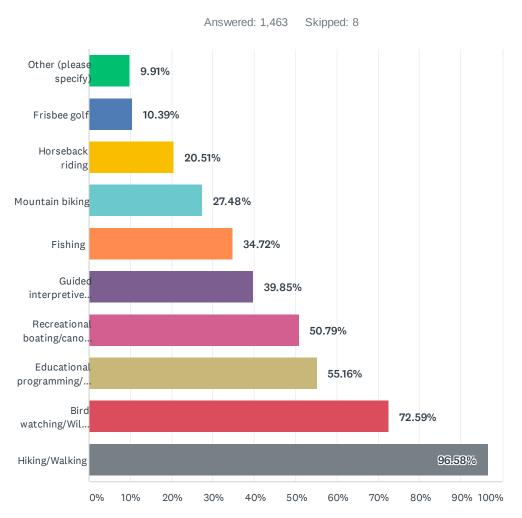
ANSWER CHOICES	RESPONSES	
No	0.41%	6
Unsure	0.75%	11
Yes	98.84%	1,444
TOTAL		1,461

Q3 Conserving natural areas can benefit Fort Worth in a lot of different ways. Which of these do you think are most important? Rank your priorities.



	1	2	3	4	5	6	7	TOTAL	SCORE
Economic Development: Natural areas can improve nearby property values and create opportunities for businesses, jobs, residential development, and other economic activity.	3.37% 48	5.47% 78	5.12% 73	8.42% 120	9.33% 133	18.79% 268	49.51% 706	1,426	2.31
Equitable Access to Natural Spaces: Conserving natural areas that benefit low-income, underserved, and marginalized neighborhoods and communities.	7.57% 107	11.39% 161	14.43% 204	16.76% 237	17.68% 250	16.69% 236	15.49% 219	1,414	3.62
Flood Control: Protecting against flooding and property damage by conserving natural areas that absorb runoff and provide natural areas for stormwater to collect.	7.22% 102	10.06% 142	17.00% 240	16.29% 230	16.64% 235	19.76% 279	13.03% 184	1,412	3.64
Recreation: Improving access to natural areas, protecting iconic landscapes, and creating new opportunities for recreation.	11.10% 158	11.67% 166	13.70% 195	16.65% 237	19.04% 271	19.18% 273	8.64% 123	1,423	3.87
Community Health: Improving health by providing opportunities for exercise, cooling hot urban areas, and improving air quality.	12.88% 183	12.88% 183	20.20% 287	19.99% 284	18.65% 265	10.49% 149	4.93% 70	1,421	4.30
Stream, River, and Lake Health: Using natural areas to filter stormwater, reduce runoff and erosion, and protect water quality in the city's streams, lakes, and the Trinity River.	15.91% 227	29.92% 427	17.80% 254	13.17% 188	11.70% 167	8.06% 115	3.43% 49	1,427	4.87
Ecosystem Preservation: Conserving important environments such as woodlands, prairies, and wetlands, and protecting habitat for plants and wildlife.	43.15% 614	19.04% 271	12.09% 172	8.92% 127	6.47% 92	6.25% 89	4.08% 58	1,423	5.48

Q4 Which of the following activities would you like to do in conserved natural areas?



ANSWER CI	HOICES	RESPON	SES
Other (please	e specify)	9.91%	145
Frisbee golf		10.39%	152
Horseback ri	ding	20.51%	300
Mountain bik	ing	27.48%	402
Fishing		34.72%	508
Guided inter	pretive hikes	39.85%	583
Recreational	boating/canoeing	50.79%	743
		55.16%	807
	g/Wildlife viewing	72.59%	1,062
Hiking/Walki		96.58%	1,413
-	ndents: 1,463	00.0070	_,
#	OTHER (PLEASE SPECIFY)		DATE
1	Talking, bicycling, group exercise classes that allow for social distancing, camping, mo routes, kite flying	torcycle	3/15/2021 2:08 PM
2	Be close to wildlife		3/15/2021 1:30 PM
3	Leave natural spaces alone for wildlife		2/23/2021 12:49 AM
4	Kayaking, paddle board		2/13/2021 9:01 PM
5	Wellness programs (benefits that exposure to nature have on our physical and mental v being), Healthcare Partnerships for nature time prescriptions, Walks with Docs program meditate, yoga/exercise, practice photography, forage, community gatherings		2/12/2021 10:22 AM
6	Golf		2/10/2021 7:05 AM
7	Safe Places for families to enjoy		2/8/2021 12:40 PM
8	picnicing		1/23/2021 12:45 PM
9	Kayaking		1/19/2021 5:10 PM
10	iNaturalist citizen science documentation of nature species		1/16/2021 9:28 PM
11	Dog park		12/10/2020 6:09 PM
12	Family gatherings, neighbor gatherings. Enjoy peace surroundings to improve mental he	ealth	12/9/2020 11:13 AM
13			12/7/2020 10:28 AM
14	reading/sitting		11/30/2020 7:01 PM
15	Bmx pump track		11/24/2020 4:33 PM
16	Small group gatherings		11/22/2020 7:02 PM
17	geocaching, on-leash dog walking, night walks/astronomy programs		11/22/2020 5:58 PM
18	Quiet place to relax and reflect on the beauty and wonders of nature.		11/22/2020 12:30 PM
19	Have more trails for road cycling		11/21/2020 9:57 AM
20	Camping		11/20/2020 7:11 PM
21	Yoga/fitness		11/20/2020 4:52 PM

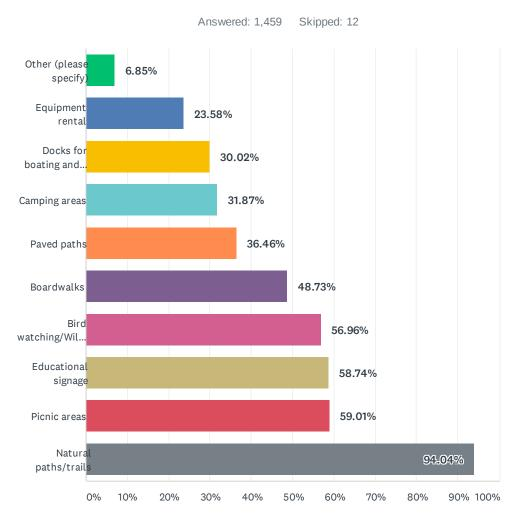
22	Activities with dogs	11/20/2020 4:29 PM
23	Photography	11/20/2020 4:04 PM
24	Motorcycling/off highway vehicles	11/20/2020 3:09 PM
25	urban camping managed sites 2-3 days up to 1 week as a tourist attraction to guest eg stock show week	11/18/2020 11:26 AM
26	Sand volleyball, hockey, basketball, soccer	11/17/2020 3:07 PM
27	As little as possible	11/17/2020 2:50 PM
28	Picnic	11/17/2020 12:29 PM
29	camping	11/15/2020 9:27 PM
30	Zip line	11/15/2020 8:15 PM
31	Benches and picnic areas and cool exercise equipment ie. Balance	11/15/2020 7:03 AM
32	Trail running	11/13/2020 3:36 PM
33	biking along the trails, paved and unpaved (not mountain)	11/13/2020 3:00 PM
34	Boating without motors	11/13/2020 2:18 PM
35	Trail Running	11/13/2020 1:48 PM
36	Drawing, sketching, photography	11/13/2020 1:14 PM
37	sketching & painting	11/13/2020 11:16 AM
38	Bouldering/climbing	11/13/2020 7:46 AM
39	jogging	11/13/2020 6:58 AM
40	Trail running and stand up paddle boarding	11/13/2020 6:42 AM
41	Free play (explore, pick up things, play in leaves)	11/13/2020 6:02 AM
42	Meditate	11/13/2020 5:41 AM
43	Camping	11/13/2020 5:18 AM
44	Increased handicapped accessibility to trails and water areas	11/13/2020 4:34 AM
45	Trail Running	11/13/2020 4:25 AM
46	Ride bike on road	11/13/2020 3:37 AM
47	jogging	11/12/2020 10:57 PM
48	Plant watching	11/12/2020 9:58 PM
49	Exercising / hiking with my dog	11/12/2020 9:35 PM
50	Bicycle riding	11/12/2020 9:29 PM
51	running	11/12/2020 9:26 PM
52	Native plant cultivation for dispersal to residential areas/citizens/	11/12/2020 9:18 PM
53	Climbing, picnic	11/12/2020 8:58 PM
54	Camping	11/12/2020 8:45 PM
55	ATV/Motorcross Trails	11/12/2020 8:32 PM
56	Walking my dog	11/12/2020 8:15 PM
57	Camping	11/12/2020 8:04 PM
58	Loo	11/12/2020 7:33 PM
59	Walk my dog (and cats- I'm a veterinarian: trust me, this can be done). Paint.	11/12/2020 7:29 PM

Bike trails	11/12/2020 7:23 PM
Only quiet non motorized watercraft	11/12/2020 7:20 PM
biking	11/12/2020 7:14 PM
Photography	11/12/2020 7:13 PM
Photography	11/6/2020 2:29 PM
Community gardens, dog parks	11/4/2020 2:12 PM
cycling, dog walking	11/4/2020 8:48 AM
Meditation	11/1/2020 4:40 PM
Nature play features that help future generations understand importance of the park (conserved) to the larger landscape/ ecosystem services	11/1/2020 7:18 AM
View stars/astronomical events.	10/30/2020 10:28 PM
Path biking	10/29/2020 8:07 PM
Walk with my dog. Trail run with my dog.	10/29/2020 6:48 AM
Bike trails and tennis courts	10/29/2020 6:47 AM
Camping	10/28/2020 10:23 PM
Interested in reducing flooding	10/28/2020 7:49 PM
A place to enjoy time with my dog.	10/28/2020 3:14 PM
Most of all leave it alone, for the most part to help the ecosystem	10/28/2020 2:18 PM
Equine facilities like in Dallas	10/28/2020 11:24 AM
Need larger areas	10/28/2020 10:28 AM
Nature Photography	10/28/2020 10:09 AM
Walk dogs	10/28/2020 9:09 AM
n	10/28/2020 8:43 AM
Be able to find solitude in nature.	10/28/2020 8:27 AM
Picnic, small family gatherings	10/28/2020 7:33 AM
Arts: sculpture, symphony, painting and animal rescue	10/28/2020 7:29 AM
GREEN	10/28/2020 7:10 AM
Be able to see native plant life that attracts wildlife	10/26/2020 3:05 PM
cycling (tie in with Trinity Trails)	10/26/2020 10:13 AM
Paved bike trails	10/23/2020 4:42 PM
Painting outdoors	10/22/2020 5:51 PM
road bicycling	10/22/2020 5:44 PM
Restoration projects. Educate public about native plants.	10/22/2020 5:01 PM
Nature gardens	10/22/2020 4:56 PM
Archery	10/22/2020 4:13 PM
Camping	10/22/2020 3:53 PM
Resting in the shade	10/22/2020 3:47 PM
Hunting/camping	10/22/2020 3:31 PM
	blking Photography Photography Community gardens, dog parks cycling, dog walking Meditation Nature play features that help future generations understand importance of the park (conserved) to the larger landscape/ ecosystem services View stars/astronomical events. Path biking Walk with my dog. Trail run with my dog. Bike trails and tennis courts Camping Interested in reducing flooding A place to enjoy time with my dog. Most of all leave it alone, for the most part to help the ecosystem Equine facilities like in Dallas Need larger areas Nature Photography Walk dogs n Be able to find solitude in nature. Picnic, small family gatherings Arts: sculpture, symphony, painting and animal rescue GREEN Be able to see native plant life that attracts wildlife cycling (tie in with Trinity Trails) Paved bike trails Painting outdoors road bicycling Restoration projects. Educate public about native plants. Nature gardens Archery

98	Hunting	10/22/2020 8:06 AM
99	Hunting	10/22/2020 5:48 AM
100	Just having it around is beneficial.	10/22/2020 5:09 AM
101	Hunting. Deer, turkey, dove, duck	10/22/2020 1:37 AM
102	Na	10/21/2020 7:25 PM
103	picnicing	10/21/2020 12:44 PM
104	nature photography	10/21/2020 11:14 AM
105	photography	10/21/2020 11:12 AM
106	All!	10/21/2020 10:32 AM
107	Camping	10/21/2020 9:58 AM
108	Outdoor Skills Education	10/21/2020 9:53 AM
109	Camping	10/21/2020 9:49 AM
110	Golf Carts, dog walking, bicycles	10/21/2020 9:40 AM
111	Herping & dendrology	10/21/2020 8:53 AM
112	Kayaking	10/21/2020 8:23 AM
113	bicycle trail for other than mountain biking	10/21/2020 5:57 AM
114	Walk my dog	10/20/2020 6:24 PM
115	Community gardens, group fitness classes	10/19/2020 8:07 PM
116	Picnic and Play area for kids	10/19/2020 7:26 PM
117	photography	10/19/2020 1:34 PM
118	playground area	10/19/2020 1:27 PM
119	Dog walking	10/19/2020 8:21 AM
120	Natural space preservation and letting human trample and trash it are contraindicated.	10/19/2020 7:46 AM
121	Bicycling, learning about plants etc	10/18/2020 9:57 PM
122	Kayaks and canoes. No motorboats	10/18/2020 7:13 AM
123	Yoga and art	10/17/2020 6:18 PM
124	Wild flowers	10/17/2020 5:28 PM
125	Swimming!!!!	10/17/2020 10:43 AM
126	Get the river flowing. Stagnation poorly serves the community.	10/17/2020 10:04 AM
127	Night programs; Stargazing	10/17/2020 10:01 AM
128	Camping	10/17/2020 9:25 AM
129	Backpacking	10/17/2020 8:31 AM
130	Wildlife habitat, native plants/prairie	10/17/2020 4:25 AM
131	Wildlife habitat	10/15/2020 7:36 PM
132	Running	10/15/2020 6:05 PM
133	provisions made to keep animals safe and clearly marked trails and some way discourage off trail hiking	10/15/2020 4:16 PM
134	picnic	10/15/2020 1:19 PM

135	drawing/painting	10/15/2020 10:21 AM
136	Photography	10/15/2020 8:42 AM
137	Camping	10/15/2020 7:57 AM
138	community events - live acoustic music, arts or book readings	10/15/2020 7:32 AM
139	picnics	10/15/2020 6:29 AM
140	soundwalks!	10/14/2020 8:25 PM
141	Remove dumpings and trash	10/14/2020 7:02 PM
142	Not one thing, it's too hard to keep those areas safe	10/14/2020 5:36 PM
143	none - I probably wouldn't use them	10/9/2020 8:40 AM
144	Maps	10/8/2020 10:40 PM
145	Activities for children	10/8/2020 8:15 PM

Q5 Which of the following amenities would you like to have in conserved natural areas?



ANSWER CHOICES	RESPONSES	
Other (please specify)	6.85%	100
Equipment rental	23.58%	344
Docks for boating and fishing	30.02%	438
Camping areas	31.87%	465
Paved paths	36.46%	532
Boardwalks	48.73%	711
Bird watching/Wildlife viewing shelters	56.96%	831
Educational signage	58.74%	857
Picnic areas	59.01%	861
Natural paths/trails	94.04%	1,372

Total Respondents: 1,459

#	OTHER (PLEASE SPECIFY)	DATE
1	Children's Playground, trash cans	3/15/2021 2:08 PM
2	ADA accessible areas, yoga/mindfulness pads/platforms, benches, wildlife supports: birdbaths/houses	2/12/2021 10:22 AM
3	trash cans and toilets	1/29/2021 10:40 AM
4	restrooms. Interpretive facilities and interpretive signs	1/19/2021 9:21 AM
5	Community gardens	1/18/2021 9:27 PM
6	Natural sites that do not include large infrastructure, electrical, water, etc.	12/18/2020 7:18 AM
7	Public Restrooms, Bike trails	12/10/2020 6:09 PM
8	Clean restrooms	12/10/2020 1:48 PM
9	Dedicated green space areas	12/9/2020 11:13 AM
10	enhanced & restored natural areas (not manacured)	11/30/2020 7:01 PM
11	cycling	11/22/2020 12:30 PM
12	Nature photography	11/22/2020 10:23 AM
13	Restrooms, water fountains, vending	11/20/2020 7:59 PM
14	As little as possible	11/17/2020 2:50 PM
15	Night viewing programs and the stargazing equipment needed for this activity.	11/16/2020 2:26 PM
16	restrooms	11/15/2020 9:27 PM
17	Good trail maps and markers	11/14/2020 9:42 AM
18	playing/climbing areas for pre-schoolers	11/14/2020 7:29 AM
19	Equipment rental for canoes/kayaks	11/13/2020 8:26 PM
20	Bathrooms	11/13/2020 5:41 PM
21	Water fountains for summer hiking	11/13/2020 1:48 PM
22	More wheelchair-accessible trails and areas	11/13/2020 11:54 AM
23	All amenities are welcome to me, but I think they would have to be placed in different areas	11/13/2020 9:35 AM

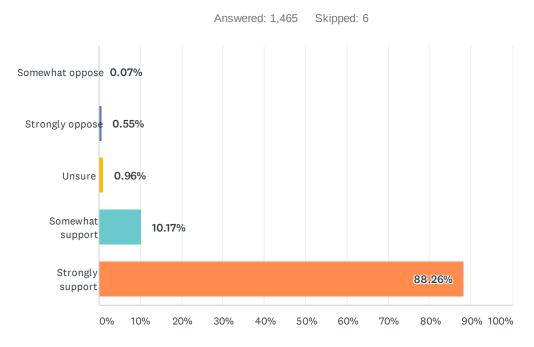
and not to close to each other. For instance, I would not want to hike through a camping area.

	and not to close to each other. For instance, I would not want to fike through a camping area.	
24	Accessibility for those with disabilities, ramps, paths, braille, knot trails, sensory gardens	11/13/2020 7:36 AM
25	Id like to see the old CCC structures rebuilt throughout the nature center.	11/13/2020 7:30 AM
26	Signs about leave no trace	11/13/2020 6:42 AM
27	NO PAVED PATHS!	11/13/2020 6:08 AM
28	Additional benches along trails for the elderly and those with mobility and health issues that require sitting to rest frequently	11/13/2020 4:34 AM
29	Bike repair station, accesible clean water throughout	11/13/2020 4:25 AM
30	Paved roads, natural paths	11/13/2020 3:37 AM
31	jogging/running trails (eg limestone vs paved)	11/12/2020 10:57 PM
32	picnic areas often create trash sites	11/12/2020 9:34 PM
33	restroom, water, maybe a pavillion	11/12/2020 9:26 PM
34	Native plant greenhouses for cultivation to residents	11/12/2020 9:18 PM
35	adequate bathroom facilities	11/12/2020 8:43 PM
36	ATV trails	11/12/2020 8:32 PM
37	Wild areas off limits to people	11/12/2020 7:55 PM
38	A central learning center; TPW wildlife rehabilitation (educate, educate, educate!!); astronomy telescope (natural areas have slightly less light pollution); art walks for painters.	11/12/2020 7:29 PM
39	Benches along natural trails	11/12/2020 7:25 PM
40	Docks for quiet watercraft, no motor	11/12/2020 7:20 PM
41	protection and care for wildlife	11/12/2020 7:14 PM
42	Accessible areas for all	11/9/2020 10:21 AM
43	See	11/7/2020 2:43 PM
44	Dog parks and community gardens	11/4/2020 2:12 PM
45	places to put waste and doggie waste bags	11/4/2020 8:48 AM
46	bathrooms	11/2/2020 7:50 AM
47	Gravel paths versus concrete	11/1/2020 8:09 AM
48	Unpaved, rugged trails, natural/minimally improved canoe-kayak put ins	10/31/2020 2:44 PM
49	Restrooms	10/30/2020 10:28 PM
50	Restrooms	10/29/2020 8:14 AM
51	Signs that explain importance of burning, timber harvest, habitat, etc.	10/29/2020 6:48 AM
52	Benches	10/28/2020 10:31 PM
53	Nothing, keep it natural	10/28/2020 7:49 PM
54	Pollinator gardens	10/28/2020 6:02 PM
55	1	10/28/2020 2:17 PM
56	Horse riding like in Dallas	10/28/2020 11:24 AM
57	Like FTW Nature center	10/28/2020 10:28 AM
58	More botanical gardens	10/28/2020 10:09 AM
59	Frisbee golf	10/28/2020 9:44 AM

60	Less is more. Don't need to spend a bunch of money on stuff we don't need.	10/28/2020 8:27 AM
61	Develop guide books with publishers, and develop tour guides as source of jobs	10/28/2020 8:26 AM
62	Conservation and biodiversity focused activities	10/28/2020 7:51 AM
63	Bathrooms	10/28/2020 6:48 AM
64	Bathrooms	10/28/2020 6:38 AM
65	Just rock, gravel trails are fine	10/28/2020 6:06 AM
66	Docks for fishing. NO motorized boats!	10/26/2020 3:05 PM
67	Exercise equipment; dog park	10/26/2020 12:45 PM
68	paved bike trails	10/23/2020 4:42 PM
69	porta-potties	10/23/2020 4:41 AM
70	descriptions of historical backgrounds	10/22/2020 7:31 PM
71	Handicapped access	10/22/2020 5:54 PM
72	Prairie conservation!! Not just areas with trees.	10/22/2020 5:01 PM
73	Bathroom or porta potties	10/22/2020 4:52 PM
74	Hunting access	10/22/2020 3:31 PM
75	Butterflies	10/22/2020 10:03 AM
76	Units for hunting	10/22/2020 5:48 AM
77	make at least part handicap accessible	10/21/2020 7:57 PM
78	Na	10/21/2020 7:25 PM
79	Restrooms	10/21/2020 9:58 AM
80	Accessible, well-maintained trash cans!!! And draconian enforcement of anti-littering laws.	10/21/2020 8:53 AM
81	making it disabled access	10/21/2020 5:57 AM
82	Trash and litter removal	10/19/2020 5:17 PM
83	PIs DO NOT "over due" the "amenities". KEEP IT AS NATURAL AS POSSIBLE.	10/19/2020 1:34 PM
84	Connectivity, trails should not originate from a single access point	10/19/2020 8:21 AM
85	Bathrooms	10/18/2020 3:14 PM
86	Playgrounds	10/18/2020 7:00 AM
87	Docks kayaks & canoes - Ban motorized boats	10/17/2020 1:18 PM
88	Restrooms (not port-a-potties) and drinking fountains	10/17/2020 10:50 AM
89	Wildlife habitat, native plants	10/17/2020 4:25 AM
90	Trash bins, benches	10/16/2020 10:10 PM
91	Restrooms at entrance	10/16/2020 3:35 PM
92	perhaps some sort of "invisible fencing" to discourage walking & hiking in vulnerable fragile areas	10/15/2020 4:16 PM
93	Bridges	10/15/2020 8:42 AM
	Restrooms	10/15/2020 7:57 AM
94		
94 95	paved paths should be limited, but should be available for access for disabled people	10/15/2020 7:50 AM

97	leave those areas for wildlife ie: snakes, coyotes, cats, and bugs	10/14/2020 5:36 PM
98	Space for play or non traditional playground equipment away from water	10/8/2020 8:15 PM
99	BENCHES	10/8/2020 3:58 PM
100	A place for young children to explore safely, by foot and/or by bike, without being injured by speeding cyclists (like on the Trinity trails)	10/8/2020 2:47 PM

Q6 In general, would you support or oppose the City of Fort Worth dedicating public funding for land conservation to protect natural areas, water, and wildlife in Fort Worth?



ANSWER CHOICES	RESPONSES	
Somewhat oppose	0.07%	1
Strongly oppose	0.55%	8
Unsure	0.96%	14
Somewhat support	10.17%	149
Strongly support	88.26%	1,293
TOTAL		1,465

Q7 Are there specific natural places or features around Fort Worth you would like to see protected for future generations? If so, where?

Answered: 687 Skipped: 784

ANSWER CHOICES	RESPONSES	
Suggestion #1	100.00%	687
Suggestion #2	57.06%	392
Suggestion #3	34.35%	236

#	SUGGESTION #1	DATE
1	Tandy Hills Natural Area	3/15/2021 2:08 PM
2	Bodies of water (rivers, lakes, ponds)	3/15/2021 1:57 PM
3	Lakes	3/15/2021 1:11 PM
4	Trinity River	3/15/2021 12:23 PM
5	East of Benbrook Lake	2/23/2021 12:49 AM
6	Trinity River and its streams and other rivers that feed into it	2/15/2021 11:06 AM
7	Fort Worth Nature Center	2/13/2021 9:01 PM
8	Sunrise Dr 76134. Land floods, herons, wildlife visit	2/12/2021 9:47 PM
9	Any remaining "natural" waterways, woodlands, prairies, particularly along the Trinity River	2/12/2021 10:22 AM
10	Glenwood Park	2/11/2021 7:33 PM
11	Glenwood Park	2/11/2021 11:14 AM
12	6740 & 6750 Ridgmar Boulevard (on King's Branch Creek) last undeveloped land from Leonard's Ranch. Is close to proposed Leonard Trail connection to Bomber Trail.	2/10/2021 2:10 PM
13	The old golf course off of Boat Club Rd and Golf Club Drive out by Eagle Mountain Lake	2/10/2021 10:39 AM
14	Back 9 of old Lake Country Golf Course	2/10/2021 7:05 AM
15	THE BACK 9 OF THE OLD GOLF COURSE IN LAKE COUNTRY OFF BOAT CLUB RD., 76179.	2/8/2021 6:02 PM
16	Lake country	2/8/2021 3:32 PM
17	Back 9 old golf course in lake country	2/8/2021 2:34 PM
18	Golf Club Drive West of Boat Club Road	2/8/2021 1:47 PM
19	Back nine of the old Fort Worth Golf Club	2/8/2021 1:42 PM
20	cBack Nine of the Old Golf Course in our neighborhood, Golf Club Road	2/8/2021 1:17 PM
21	Back Nine portion of now defunct Eagle Mountian Golf Course in Lake Country off Boat Club Road	2/8/2021 12:40 PM
22	Deep South Fort Worth near tarleton	1/30/2021 7:28 PM
23	Prairie south of Fort Worth	1/29/2021 10:40 AM
24	7407 Golf Club Drive	1/28/2021 6:38 PM
25	Trinity River areas	1/27/2021 1:42 PM

Fort Worth Open Space Plan

26	i'm not sure, but i love seeing the cows and the natural areas near Clearfork/Edwards ranch	1/26/2021 5:27 PM
27	prairie in southwest FW	1/26/2021 8:24 AM
28	Area connecting Deer Creek Park to Bicentennial Park	1/22/2021 3:28 PM
29	nature center	1/20/2021 7:49 AM
30	Leroy Schuman Boy Scout Park, Lake Worth	1/20/2021 6:44 AM
31	Communism.	1/19/2021 9:45 PM
32	Lake Worth	1/19/2021 6:58 PM
33	Camp Leroy Shuman Boy Scout Camp (Malaga Drive, Lake Worth area)	1/19/2021 1:56 PM
34	Lake Worth / Nature Center	1/19/2021 1:06 PM
35	Lake Worth	1/19/2021 12:19 PM
36	Old Boy Scout Ranch on Cahoba Rd Lake Worth	1/19/2021 10:53 AM
37	Nature preserve	1/19/2021 10:37 AM
38	Lake Worth	1/19/2021 10:33 AM
39	Panther island area	1/19/2021 5:41 AM
40	Remnant prairies and other remnant ecosystems	1/19/2021 3:11 AM
41	trinity river	1/18/2021 8:05 PM
42	Any remnant prairies/remnant natural areas	1/18/2021 6:20 PM
43	Casino Beach, Lake Worth	1/18/2021 12:17 PM
44	Natural praries surrounding TCC campuses	1/16/2021 9:28 PM
45	Fort Worth nature center	1/9/2021 5:21 PM
46	Land East of Benbrook lake	1/3/2021 9:27 AM
47	Any tall grass prairie	12/19/2020 6:00 PM
48	The native prairie around Benbrook	12/18/2020 7:18 AM
49	Noble Hill in E. Fort Worth: North of Boca Raton Boulevard, west of Bridgewood Drive and east of Canyon Creek Trail	12/13/2020 3:04 PM
50	Botanical Gardens	12/12/2020 9:15 AM
51	Trinity Trail	12/11/2020 9:39 AM
52	Bicycle Trail to Johnson County nr Chisolm Trail Tollway	12/10/2020 6:09 PM
53	the remaining open and privately owned land around Tandy Hills Park	12/10/2020 3:58 PM
54	Around lakes and rivers	12/10/2020 12:40 PM
55	Existing parkland so City cannot "partner" it away for development	12/10/2020 9:56 AM
56	Tandy Hills	12/10/2020 9:26 AM
57	3600 Pecos st.	12/9/2020 2:37 PM
58	Echo Lake	12/9/2020 11:13 AM
59	Area around Lake Worth	12/8/2020 1:47 PM
60	Noble Hill in E. Fort Worth: North of Boca Raton Boulevard, west of Bridgewood Drive and east of Canyon Creek Trail	12/7/2020 10:28 AM
61	Fort Worth Botanic Garden should be free to the public.	12/7/2020 10:13 AM
62	Trinity river	12/5/2020 9:14 AM

63	The open prairie land around the Chisholm Trail	12/5/2020 12:40 AM
64	Tandy hills	12/4/2020 1:59 PM
65	The John T. White Imitative - M & C 20-0884	12/4/2020 10:47 AM
66	Far east Fort Worth between 820 and Eastchase	12/3/2020 8:53 PM
67	Tandy hills	12/3/2020 7:43 PM
68	Gateway Park expansion would be nice.	12/3/2020 5:22 PM
69	Greenbelts in creek corridors (e.g. Silver Creek)	11/30/2020 7:01 PM
70	Area in far West Fort Worth, Tarrant County bounded by I-20, I-30, and Loop 820	11/29/2020 4:25 PM
71	Unknown	11/28/2020 5:17 PM
72	Areas around the trinity	11/27/2020 5:17 PM
73	I would like to see the trees protected all around Fort Worth there are too many homes and business that are destroying the trees ability to complete photosynthesis - by the over "trimming" of the trees taking away from the trees health and the beauty of the trees that they once had.	11/24/2020 9:54 AM
74	lake worth undeveloped surroundings	11/24/2020 9:20 AM
75	PARKS	11/24/2020 9:20 AM
76	Tandy Hills Natural Area	11/23/2020 3:09 PM
77	Lake Arlington shoreline	11/23/2020 7:57 AM
78	7407 Golf Club Drive	11/23/2020 7:05 AM
79	Eagle Lake	11/23/2020 5:34 AM
80	Glenwood Park	11/22/2020 10:02 PM
81	Botanic Gardens	11/22/2020 7:18 PM
82	Glenwood Park	11/22/2020 7:02 PM
83	Marine Creek Lake	11/22/2020 5:58 PM
84	Tandy Hills	11/22/2020 3:03 PM
85	Casino Beach	11/22/2020 12:30 PM
86	I would like to see Glenwood park attached as a component to be preserved. There are owl that have nest in the park.	11/22/2020 10:23 AM
87	Trinity space for picnic & walking trails	11/22/2020 6:48 AM
88	FW Nature Center area	11/21/2020 4:25 PM
89	FW Nature Center	11/21/2020 1:04 PM
90	Fort worth nature center and refuge	11/21/2020 8:11 AM
91	Eagle mountain park	11/20/2020 4:33 PM
92	Somewhere in North Fort Worth	11/20/2020 4:30 PM
93	West fork ranch community	11/20/2020 4:29 PM
94	Open areas around residential neighborhoods	11/20/2020 4:04 PM
95	Remaining "natural" riparian areas	11/20/2020 4:04 PM
96	By wfr	11/20/2020 4:01 PM
97	Trinity River ecosystem	11/20/2020 3:42 PM
98	Approximately 5 sq. miles inside the area bounded by 820, I-30 W and I-20 on the far west	11/20/2020 9:57 AM

side of	Ft.	Worth	&	Tarrant	County.
---------	-----	-------	---	---------	---------

	Side of Fit. Worth & Tanant County.	
99	Trinity trails	11/20/2020 7:00 AM
100	Cobb Park	11/19/2020 8:41 PM
101	Areas around the Trinity River	11/19/2020 11:37 AM
102	Trinity River	11/19/2020 9:34 AM
103	Trinity between EML and Lake Worth	11/18/2020 9:35 PM
104	floodplains	11/18/2020 7:16 PM
105	All of the Trinity Trails	11/18/2020 4:20 PM
106	Fort Worth Nature Center	11/18/2020 3:57 PM
107	The prairie south west and west of benbrook	11/18/2020 1:55 PM
108	sycamore creek watershed trail	11/18/2020 11:26 AM
109	Tandy Hills	11/18/2020 9:42 AM
110	Not aware of any at the moment	11/18/2020 9:21 AM
111	Evans Ave. Plaza	11/18/2020 6:44 AM
112	Fort Worth Nature Center	11/17/2020 9:46 PM
113	Trinity river	11/17/2020 7:14 PM
114	Lake Como Park and its surroundings	11/17/2020 3:54 PM
115	Fort Worth Nature Center	11/17/2020 2:50 PM
116	Marion Samson Park	11/17/2020 11:38 AM
117	Trinity Trails	11/17/2020 10:25 AM
118	Tandy Hill Natural Area	11/17/2020 10:12 AM
119	Fort Worth Nature Center	11/17/2020 9:06 AM
120	Nature Center	11/16/2020 5:29 PM
121	Fort Worth Nature Center	11/16/2020 9:27 AM
122	Ft. Worth Nature Center	11/16/2020 9:08 AM
123	Ft. Worth Nature Center	11/16/2020 9:05 AM
124	Fort Worth Nature Refuge	11/15/2020 9:57 PM
125	Broadcast Hill	11/15/2020 5:20 PM
126	Anywhere along the Trinity River(s)	11/15/2020 4:39 PM
127	fort worth nature center	11/15/2020 3:29 PM
128	Adequate parks-open areas-trails throughout the city	11/15/2020 2:51 PM
129	Any available lands around Tandy Hills & Stratford Parks	11/15/2020 2:36 PM
130	Expand Fort Worth Nature Center area.	11/15/2020 1:11 PM
131	A small area near larger communities esp. Apartments, condos	11/15/2020 7:03 AM
132	Fort Worth Nature Center	11/15/2020 6:42 AM
133	Trinity River	11/14/2020 8:38 PM
134	Old rail way through bomber heights and ridgely hills	11/14/2020 8:04 PM
135	Rocky Creek Park, Lake Benbrook	11/14/2020 2:51 PM

136	Refuge nature center area expanded	11/14/2020 2:45 PM
137	Sansom Park	11/14/2020 1:31 PM
138	Ft worth nature center	11/14/2020 1:01 PM
139	Around Benbrook lake	11/14/2020 9:42 AM
140	more small areas near housing developments	11/14/2020 7:29 AM
141	Fort Worth nature center	11/14/2020 7:17 AM
142	Fort Worth Nature Refuge	11/14/2020 7:14 AM
143	Fort Worth Nature center	11/14/2020 6:00 AM
144	Fort Worth Nature Center	11/14/2020 5:44 AM
145	Candleridge greenbelt	11/13/2020 8:29 PM
146	Open land in southwest Fort Worth	11/13/2020 8:26 PM
147	Area around Ft Worth Nature Center	11/13/2020 8:17 PM
148	Forested areas on the Trinity	11/13/2020 7:52 PM
149	FWNC	11/13/2020 6:54 PM
150	Fort Worth Nature Center & Refuge	11/13/2020 6:36 PM
151	All available land surrounding the FW Nature Center	11/13/2020 3:59 PM
152	Undeveloped areas near Bods Ranch	11/13/2020 3:37 PM
153	Trinity River	11/13/2020 3:29 PM
154	please make an effort to clean the Trinity River of waste (plastic, etc): I have already notified the Mayor's office	11/13/2020 3:00 PM
155	Fort Worth Nature Center	11/13/2020 2:24 PM
156	FW Nature Center	11/13/2020 2:06 PM
157	Fort Worth Nature Center	11/13/2020 1:52 PM
158	Fort Worth Nature Center & Refuge	11/13/2020 1:48 PM
159	Fort Worth Nature Reserve	11/13/2020 1:25 PM
160	Fort Worth Nature Center	11/13/2020 1:14 PM
161	Trinity River basin	11/13/2020 1:05 PM
162	The Fort Worth Nature Center Area	11/13/2020 12:51 PM
163	Tandy Hills	11/13/2020 12:10 PM
164	Friends of Fort Worth Natural Center & Refuge	11/13/2020 12:03 PM
165	Remaining forested area bounded on the west by Bryant Irvin, bounded on the east by chi slim trail hey and bounded on the north by the trinity river.	11/13/2020 11:52 AM
166	Tandy Park	11/13/2020 11:16 AM
167	Fort Worth Prairie Park	11/13/2020 10:57 AM
168	Fort Worth Nature Center	11/13/2020 10:37 AM
169	areas around the Fort Worth Nature Center & Refuge	11/13/2020 10:21 AM
170	Areas adjacent to the FW Nature Center	11/13/2020 9:58 AM
171	Fort Worth Nature Center	11/13/2020 9:54 AM

173	Fort Worth Nature Center	11/13/2020 9:06 AM
174	Fort Worth Nature Center	11/13/2020 9:05 AM
175	all of the lake worth property as originally planned. no more sales of property.	11/13/2020 8:57 AM
176	Near Benbrook area- expand the current park	11/13/2020 8:46 AM
177	FORT WORTH NATURE CENTER	11/13/2020 8:40 AM
178	North Z Boaz Park	11/13/2020 8:27 AM
179	7407 Golf Club Drive	11/13/2020 7:58 AM
180	Fw Nature Center	11/13/2020 7:57 AM
181	Trinity River corridor	11/13/2020 7:46 AM
182	FW Nature Center & Refuge	11/13/2020 7:42 AM
183	FW Nature Center and Surrounding land	11/13/2020 7:38 AM
184	Nature center	11/13/2020 7:36 AM
185	Nature center	11/13/2020 7:32 AM
186	Fort Worth Nature Center	11/13/2020 7:31 AM
187	area between Tillery Park and the Zoo	11/13/2020 7:31 AM
188	Fort Worth Nature Center	11/13/2020 7:30 AM
189	Fort Worth Nature Center	11/13/2020 7:30 AM
190	Benbrook Lake Area	11/13/2020 7:27 AM
191	Fort Worth Nature Center	11/13/2020 7:09 AM
192	Tandy Hills Natural Area	11/13/2020 7:09 AM
193	Fort Worth Nature Center	11/13/2020 7:06 AM
194	Ft. Worth Nature Center and Refuge	11/13/2020 6:58 AM
195	Ft Worth Nature enter	11/13/2020 6:56 AM
196	Fort Worth Nature Center & Refuge	11/13/2020 6:45 AM
197	Fort Worth Nature Center	11/13/2020 6:40 AM
198	Branch of the trinity river in the city limits.	11/13/2020 6:37 AM
199	Ft Worth Nature Center	11/13/2020 6:33 AM
200	Fort Worth Nature Center and environs	11/13/2020 6:31 AM
201	The Bluff Springs area near 1886	11/13/2020 6:24 AM
202	Nature Center	11/13/2020 6:22 AM
203	Fort Worth nature center	11/13/2020 6:22 AM
204	Fort Worth Nature Center	11/13/2020 6:15 AM
205	Fort Worth Nature Center and Refuge	11/13/2020 6:08 AM
206	Prairie and woods adjacent to USACE land around Lake Benbrook	11/13/2020 6:05 AM
207	Fort Worth Nature Center	11/13/2020 5:42 AM
208	Fort Worth Nature center	11/13/2020 5:38 AM
209	Fort Worth Nature and Preserve	11/13/2020 5:37 AM

211	Nature center	11/13/2020 5:18 AM
212	Fort Worth Nature Center	11/13/2020 5:14 AM
213	Wetlands	11/13/2020 5:13 AM
214	Trinity River watershed	11/13/2020 5:12 AM
215	Fort Worth Nature Center	11/13/2020 4:34 AM
216	Tandy Hills	11/13/2020 4:25 AM
217	Trinity trails	11/13/2020 3:37 AM
218	Lake Worth	11/13/2020 2:33 AM
219	Stop burning and chopping down all the cool spots in the nature center I've never seen so many animals harmed in my life	11/13/2020 1:34 AM
220	Nature Center	11/13/2020 1:20 AM
221	Trinity river	11/12/2020 10:39 PM
222	Tandy Hills	11/12/2020 10:37 PM
223	FORT WORTH NATURE CENTER	11/12/2020 9:59 PM
224	Fort worth nature center	11/12/2020 9:35 PM
225	Gateway park area	11/12/2020 9:35 PM
226	Nature center	11/12/2020 9:29 PM
227	Areas around trinity river (See more Native plantings/foliage)	11/12/2020 9:18 PM
228	FWNC	11/12/2020 9:15 PM
229	Dark skies program / mitigate light pollution	11/12/2020 8:58 PM
230	Fort Worth Nature Center	11/12/2020 8:57 PM
231	Ft Worth Nature Center	11/12/2020 8:55 PM
232	FWNC	11/12/2020 8:45 PM
233	Fort Worth Nature Center	11/12/2020 8:43 PM
234	Waterside area /trails	11/12/2020 8:40 PM
235	Fort Worth Nature Center	11/12/2020 8:39 PM
236	Airfield Falls	11/12/2020 8:36 PM
237	FWNC	11/12/2020 8:36 PM
238	Fort Worth Nature Center	11/12/2020 8:35 PM
239	Fort Worth Nature Center	11/12/2020 8:32 PM
240	FW Nature Center and Reserve	11/12/2020 8:29 PM
241	Fort Worth Nature Center	11/12/2020 8:22 PM
242	Tandy Hills	11/12/2020 8:17 PM
243	Fort Worth Nature Center and Refuge	11/12/2020 8:16 PM
244	Just West of Lake Worth	11/12/2020 8:15 PM
245	Fort Worth Nature Center	11/12/2020 8:10 PM
246	Land adjoining east side of Benbrook Reservoir	11/12/2020 8:04 PM
247	Nature Center and Refuge in Lake Worth	11/12/2020 8:04 PM
248	Areas of special ecozone value. Places that embody the natural landscape as models for	11/12/2020 7:57 PM

	conservation.	
249	North Boaz Park - no development!	11/12/2020 7:55 PM
250	Prairies	11/12/2020 7:53 PM
251	Tandy Hills Natural Area	11/12/2020 7:53 PM
252	Gateway park	11/12/2020 7:51 PM
253	Nature center	11/12/2020 7:51 PM
254	the trinity and it's tributaries	11/12/2020 7:50 PM
255	Fort Worth Nature Center and Refuge	11/12/2020 7:49 PM
256	Fort Worth Nature Center	11/12/2020 7:49 PM
257	Don't know	11/12/2020 7:46 PM
258	Eagle Mountain Park	11/12/2020 7:46 PM
259	Fort Worth Nature Preserve	11/12/2020 7:46 PM
260	Nature Reserve	11/12/2020 7:44 PM
261	Fort Worth Nature Center	11/12/2020 7:44 PM
262	Fort Worth Nature Center	11/12/2020 7:44 PM
263	Gateway Park	11/12/2020 7:43 PM
264	Keep some area just natural. We dont need ball field in every natural area	11/12/2020 7:43 PM
265	Fort Worth Nature Center & Refuge	11/12/2020 7:42 PM
266	Fort Worth nature center	11/12/2020 7:42 PM
267	Fort Worth Nature Center	11/12/2020 7:41 PM
268	Add to Fort Worth Nature Center & Refuge	11/12/2020 7:41 PM
269	Fort Worth Nature Center	11/12/2020 7:41 PM
270	Tandy Hills	11/12/2020 7:40 PM
271	Fort worth nature center	11/12/2020 7:39 PM
272	Trinity River	11/12/2020 7:38 PM
273	Fort Worth nature center	11/12/2020 7:37 PM
274	Fort Worth Nature Center and Refuge	11/12/2020 7:36 PM
275	Eagle Mountain Lake	11/12/2020 7:35 PM
276	Land south of 10 mile bridge road and nort of Lake Worth	11/12/2020 7:33 PM
277	Ft W Nature Center	11/12/2020 7:32 PM
278	N Z Boaz park: retain some golf cart trails but seed meadows with native grass and wildflower species and maintain natural prairie ecosystem.	11/12/2020 7:32 PM
279	Ft worth nature center	11/12/2020 7:30 PM
280	Fort Worth Nature Center and Reserve	11/12/2020 7:30 PM
281	Big Fossil Creek area in North Fort Worth	11/12/2020 7:30 PM
282	Fort Worth nature preserve and Lake Worth	11/12/2020 7:29 PM
283	Nature preserve	11/12/2020 7:28 PM
284	Fort Worth Nature Center	11/12/2020 7:28 PM
285	West side around I20/I30 split	11/12/2020 7:27 PM

286	Wetlands at the Nature Refuge	11/12/2020 7:25 PM
287	Areas around the Trinity River Trails	11/12/2020 7:25 PM
288	Fort worth nature center	11/12/2020 7:25 PM
289	Fort Worth Nature Center	11/12/2020 7:23 PM
290	Fort Worth Nature Center	11/12/2020 7:23 PM
291	Fort Worth Nature Center	11/12/2020 7:22 PM
292	Ft Worth Nature & Refuge Center	11/12/2020 7:21 PM
293	Trinity River/trails	11/12/2020 7:20 PM
294	Waterside area along the river and cove	11/12/2020 7:20 PM
295	Wooded lands with bat habitats	11/12/2020 7:19 PM
296	West Fort Worth prairie	11/12/2020 7:18 PM
297	The lakes	11/12/2020 7:15 PM
298	Fort Worth Nature Center	11/12/2020 7:15 PM
299	FW nature center and wildlife refuge	11/12/2020 7:15 PM
300	all the wooded and natural areas bordering Lake Worth	11/12/2020 7:14 PM
301	areas around Trinity River	11/12/2020 7:13 PM
302	Fort Worth nature center and refuge	11/12/2020 7:12 PM
303	Trinity Park	11/12/2020 7:11 PM
304	Nature Center	11/12/2020 7:10 PM
305	Fort Worth Nature Center	11/12/2020 7:10 PM
306	Fort Worth nature center	11/12/2020 7:09 PM
307	Nature center	11/12/2020 7:09 PM
308	Fort Worth nature center	11/12/2020 7:08 PM
309	Prairies	11/12/2020 7:07 PM
310	Fort Worth Nature center and refuge	11/12/2020 7:06 PM
311	Fort Worth Prairie	11/12/2020 10:17 AM
312	Lake Worth	11/12/2020 9:56 AM
313	Exsisting park support and beautification	11/8/2020 8:45 AM
314	Fort Worth nature preserve	11/4/2020 2:12 PM
315	tandy hills and surrounds	11/4/2020 8:48 AM
316	Alliance corridor	11/4/2020 12:10 AM
317	Lake Como Park	11/3/2020 4:14 PM
318	Tandy Park	11/2/2020 1:54 PM
319	Tandy Hills Natural Area	11/2/2020 10:45 AM
320	Tandy Hills	11/2/2020 7:50 AM
321	Tandy Hills	11/2/2020 6:49 AM
322	Tandy Hills	11/2/2020 5:27 AM
323	tandy hills	11/2/2020 12:00 AM

324	Tandy Hills	11/1/2020 4:40 PM
325	Tandy Hills/surrounding areas	11/1/2020 4:01 PM
326	Area around Tandy Hills	11/1/2020 4:01 PM
327	Fort Worth nature center	11/1/2020 8:09 AM
328	Samson Park	10/31/2020 9:32 PM
329	Tandy Hills	10/31/2020 9:07 PM
330	Eagle Glen area in Lake Worth near where the golf course was	10/31/2020 8:52 PM
331	Broadcast hill	10/31/2020 8:50 PM
332	nature spaces across all parts of the city	10/31/2020 4:49 PM
333	River bottoms on the east side	10/30/2020 10:28 PM
334	Lake Worth areas near lake	10/30/2020 10:08 PM
335	Chisholm Trail Community Park area	10/30/2020 7:20 PM
336	SW Fort Worth	10/30/2020 3:08 PM
337	Trinity Park	10/30/2020 12:20 PM
338	greenways along waterways, connectivity for wildlife	10/30/2020 12:03 PM
339	All along the West Fork of the Trinity River. More Trinity Trails, less commercial development directly facing the river.	10/30/2020 10:14 AM
340	Mary's Creek watershed	10/29/2020 8:50 PM
341	grassland area	10/29/2020 7:36 PM
342	North Ft Worth	10/29/2020 6:03 PM
343	Anything along the Trinity	10/29/2020 5:15 PM
344	Tangelwood park area	10/29/2020 3:44 PM
345	prairie	10/29/2020 1:01 PM
346	green space in downtown	10/29/2020 12:48 PM
347	Every green space possible	10/29/2020 12:38 PM
348	Trinity river	10/29/2020 11:54 AM
349	Scenery Hill acreage for sale now, adjacent to Broadcast Hill	10/29/2020 11:51 AM
350	Prairie area near Tarlton Col/Benbrook Lake	10/29/2020 11:04 AM
351	820 W and camp bowie and Chapin Rd area	10/29/2020 8:22 AM
352	Mary's Creek	10/29/2020 8:14 AM
353	Prairie land in SW and West Fort Worth	10/29/2020 8:05 AM
354	Tandy Hills Park	10/29/2020 7:37 AM
355	East side	10/28/2020 10:41 PM
356	Tandy Hills	10/28/2020 10:23 PM
357	Trinity between euless and East fort worth	10/28/2020 8:50 PM
358	Eagle mtn lake	10/28/2020 8:36 PM
359	undeveloped areas around Lake Worth	10/28/2020 8:23 PM
360	Casinod Beach	10/28/2020 8:23 PM
361	Fort Worth Prairie Park	10/28/2020 8:10 PM

324	Tandy Hills	11/1/2020 4:40 PM
325	Tandy Hills/surrounding areas	11/1/2020 4:01 PM
326	Area around Tandy Hills	11/1/2020 4:01 PM
327	Fort Worth nature center	11/1/2020 8:09 AM
328	Samson Park	10/31/2020 9:32 PM
329	Tandy Hills	10/31/2020 9:07 PM
330	Eagle Glen area in Lake Worth near where the golf course was	10/31/2020 8:52 PM
331	Broadcast hill	10/31/2020 8:50 PM
332	nature spaces across all parts of the city	10/31/2020 4:49 PM
333	River bottoms on the east side	10/30/2020 10:28 PM
334	Lake Worth areas near lake	10/30/2020 10:08 PM
335	Chisholm Trail Community Park area	10/30/2020 7:20 PM
336	SW Fort Worth	10/30/2020 3:08 PM
337	Trinity Park	10/30/2020 12:20 PM
338	greenways along waterways, connectivity for wildlife	10/30/2020 12:03 PM
339	All along the West Fork of the Trinity River. More Trinity Trails, less commercial development directly facing the river.	10/30/2020 10:14 AM
340	Mary's Creek watershed	10/29/2020 8:50 PM
341	grassland area	10/29/2020 7:36 PM
342	North Ft Worth	10/29/2020 6:03 PM
343	Anything along the Trinity	10/29/2020 5:15 PM
344	Tangelwood park area	10/29/2020 3:44 PM
345	prairie	10/29/2020 1:01 PM
346	green space in downtown	10/29/2020 12:48 PM
347	Every green space possible	10/29/2020 12:38 PM
348	Trinity river	10/29/2020 11:54 AM
349	Scenery Hill acreage for sale now, adjacent to Broadcast Hill	10/29/2020 11:51 AM
350	Prairie area near Tarlton Col/Benbrook Lake	10/29/2020 11:04 AM
351	820 W and camp bowie and Chapin Rd area	10/29/2020 8:22 AM
352	Mary's Creek	10/29/2020 8:14 AM
353	Prairie land in SW and West Fort Worth	10/29/2020 8:05 AM
354	Tandy Hills Park	10/29/2020 7:37 AM
355	East side	10/28/2020 10:41 PM
356	Tandy Hills	10/28/2020 10:23 PM
357	Trinity between euless and East fort worth	10/28/2020 8:50 PM
358	Eagle mtn lake	10/28/2020 8:36 PM
359	undeveloped areas around Lake Worth	10/28/2020 8:23 PM
360	Casinod Beach	10/28/2020 8:23 PM
361	Fort Worth Prairie Park	10/28/2020 8:10 PM

362	Fort Worth Nature Center	10/28/2020 7:55 PM
363	Gateway Park is one of my favorite places in all of DFW. Please continue to protect, renovate, and maintain that area. I play disc golf there weekly!	10/28/2020 7:20 PM
364	North ft worth in Haslet	10/28/2020 6:44 PM
365	Benbrook lake atea	10/28/2020 6:03 PM
366	Prairies east of Benbrook Lake	10/28/2020 6:02 PM
367	Oakhurst Scenic Drive (currently under "development" as the bluff is cleared)	10/28/2020 5:38 PM
368	Parks	10/28/2020 5:34 PM
369	At 820 West and I30	10/28/2020 5:30 PM
370	Along the Trinity River	10/28/2020 3:13 PM
371	Areas around Lake Benbrook especially the East Side	10/28/2020 3:05 PM
372	Lake Worth Area	10/28/2020 2:30 PM
373	Elizabeth Creek	10/28/2020 2:24 PM
374	Eastern Hills area where much wildlife still survive	10/28/2020 2:23 PM
375	Far Southwest Fort Worth	10/28/2020 2:18 PM
376	Trinity River	10/28/2020 2:18 PM
377	Lakes need to be cleaned	10/28/2020 1:52 PM
378	East fort worth	10/28/2020 1:44 PM
379	Tall grass prairies	10/28/2020 1:17 PM
380	Areas around lakes	10/28/2020 1:07 PM
381	airfield falls	10/28/2020 1:01 PM
382	Fort Worth Prairie Park on Chisholm Trail Tollroad	10/28/2020 12:51 PM
383	Wildlife	10/28/2020 12:49 PM
384	Mary's creek	10/28/2020 11:33 AM
385	Mary's Creek	10/28/2020 11:24 AM
386	Trails area around Rockwood Park Drive	10/28/2020 10:56 AM
387	All areas west of town	10/28/2020 10:53 AM
388	Near motor speedway	10/28/2020 10:28 AM
389	In cooperation with the NCTCOG, protecting the Trinity River riparian waterway for a distance of 150 to 300', with prohibitions against residential or commercial construction.	10/28/2020 10:28 AM
390	Areas around Eagle Mountain and North Fort Worth	10/28/2020 10:09 AM
391	What ever the city of Ft. Worth feels it needs protected.	10/28/2020 10:05 AM
392	Trinity River trails/area	10/28/2020 10:03 AM
393	Around all area lakes especially Benbrook	10/28/2020 9:57 AM
394	More areas in. North Fort Worth	10/28/2020 9:44 AM
395	Trinity river	10/28/2020 8:56 AM
396	Prairie near Lake Benbrook & Crowley	10/28/2020 8:54 AM
397	Broadcast Hill - Natural Wildlife, flowers, birds, landscape	10/28/2020 8:49 AM
398	How about the Las Vegas Trail community. Let me get this straight. Our Mayor is focused on	10/28/2020 8:43 AM

saving our land, spend millions of dollars in doing so. And let's not forget about those very important bike lanes and dog parks. Meanwhile, the homeless and others are migrating East into the Camp Bowie Blvd, Ridglea and Ridgmar communities. And let's not forget the lovely sight of driving down I30 and seeing folks camped out under our bridges. And we wonder why folks are moving out as quickly as they can.

399	Prairie park	10/28/2020 8:27 AM
400	As many natural waterways as possible.	10/28/2020 8:27 AM
401	Prairie grass lands	10/28/2020 8:26 AM
402	A large area of upland prairie such as land east of Lake Benbrook	10/28/2020 7:58 AM
403	Many areas West of 377 to Parker Co	10/28/2020 7:51 AM
404	Fort Worth Prairie Park	10/28/2020 7:39 AM
405	Trinity river banks on the west side	10/28/2020 7:33 AM
406	Lake Arlington Shoreline	10/28/2020 7:32 AM
407	Baja beach, lake benbrook	10/28/2020 7:29 AM
408	Forest Park Drive/Trinity	10/28/2020 7:10 AM
409	Trinity River	10/28/2020 6:56 AM
410	Along the Trinity	10/28/2020 6:56 AM
411	sw 820 near monserrat	10/28/2020 6:46 AM
412	Prairie land	10/28/2020 6:38 AM
413	7407 Golf Club Drive - former golf course	10/28/2020 6:33 AM
414	Mary's Creek	10/28/2020 6:21 AM
415	FW Prairie Park near Tarleton Campus	10/28/2020 6:20 AM
416	Far north fort worth	10/28/2020 6:07 AM
417	Any urban forest	10/28/2020 6:06 AM
418	Creeks and river areas	10/28/2020 6:04 AM
419	Any and all native prairies	10/28/2020 6:03 AM
420	Eroding creek beds in existing parks	10/28/2020 5:49 AM
421	Nature Center	10/28/2020 5:47 AM
422	Trinity River	10/28/2020 5:41 AM
423	FORT WORTH NATURECENTER	10/27/2020 3:55 PM
424	Lakeshores	10/27/2020 12:52 PM
425	Native Prairie (basically any land left that isnt covered in concrete or crops)	10/27/2020 12:44 PM
426	Lake Country area-Fort Worth,TX	10/27/2020 8:12 AM
427	The former Lake Country Golf course	10/26/2020 8:41 PM
428	Tandy Hills	10/26/2020 7:24 PM
429	Tandy hills	10/26/2020 7:17 PM
430	Area southeast of Rockwood Park towards University Ave	10/26/2020 5:31 PM
431	Local green spaces throughout the city. As many as possible.	10/26/2020 3:27 PM
432	Safe parks!	10/26/2020 3:05 PM
433	Marion Sampson Park	10/26/2020 1:01 PM

434	Zebos North	10/26/2020 12:04 PM
435	Lake Country Golf Course	10/26/2020 11:12 AM
436	Lake Country	10/26/2020 10:46 AM
437	Lake Country golf course	10/26/2020 10:38 AM
438	the old Lake Country Golf Course (paved paths could tie in with Trinity Trails coming up the Marine Creek and Lake Worth watersheds	10/26/2020 10:13 AM
439	Back Nine	10/26/2020 8:26 AM
440	River thru town	10/25/2020 9:09 AM
441	Fort Worth Nature Center	10/25/2020 8:29 AM
442	Land around the Trinity	10/24/2020 9:19 AM
443	limit building around the Trinity River, low height requirements	10/24/2020 7:20 AM
444	Undeveloped land around the Trinity River	10/24/2020 6:33 AM
445	Airfield water falls	10/23/2020 7:54 PM
446	Former Lake Country (Eagle Mountain) Golf Course - Back Nine and portion of Front Nine is undeveloped	10/23/2020 6:48 PM
447	Previous Lake Country Golf Course 76179	10/23/2020 5:42 PM
448	Tandy Hills	10/23/2020 3:53 PM
449	Fort Worth nature center and refuge	10/23/2020 1:35 PM
450	Old Fort Worth Golf Club located in Lake Country off Golf Club Road & Boat Club.	10/23/2020 9:58 AM
451	Tandy Hills	10/22/2020 9:59 PM
452	Southwest FW	10/22/2020 9:50 PM
453	areas with strong historical background of cultures and artifacts	10/22/2020 7:31 PM
454	Expansions of Gateway Park	10/22/2020 6:47 PM
455	remnant prairies like Tandy Hills and Fort Worth Nature Center	10/22/2020 6:26 PM
456	Trinity river	10/22/2020 5:51 PM
457	riverfront	10/22/2020 5:44 PM
458	Burton Hills	10/22/2020 5:33 PM
459	Prairie along Chisholm Trail Parkway	10/22/2020 5:18 PM
460	Prairies	10/22/2020 5:01 PM
461	Grassland on Bonds Ranch Road	10/22/2020 4:59 PM
462	Burton hills neighborhood trails	10/22/2020 4:56 PM
463	Stella Rowan Prairie	10/22/2020 4:53 PM
464	The Chisholm Trail Prairie	10/22/2020 4:52 PM
465	YES! prairies along the Chisholm Trail Toll Road in Southwest FW.	10/22/2020 4:40 PM
466	The cultural district	10/22/2020 4:31 PM
467	Tandy Hills	10/22/2020 4:13 PM
468	Tandy Hills	10/22/2020 4:11 PM
469		
	Hemphill & Bolt St. silo area	10/22/2020 4:11 PM

471	Lake Country Golf Course back 9	10/22/2020 3:55 PM
472	Trinity Park, Duck Pond	10/22/2020 3:53 PM
473	Lake Country	10/22/2020 3:37 PM
474	Tandy Hills	10/22/2020 3:35 PM
475	Trinity Park	10/22/2020 3:14 PM
476	Natural Areas around Lake Worth	10/22/2020 1:37 PM
477	Mary's Creek	10/22/2020 12:52 PM
478	something in NORTH Fort Worth	10/22/2020 12:28 PM
479	back nine of abandoned golf course in lake country	10/22/2020 12:19 PM
480	The open area west of Boat Club Rd.; south of Golf Club Dr.	10/22/2020 12:02 PM
481	Boat Club Rd. "back nine"	10/22/2020 11:30 AM
482	Tandy Hills Natural Area	10/22/2020 11:27 AM
483	There are many many acres south of Heron Dr & east of Silver Creek Rd.	10/22/2020 11:02 AM
484	Tandy Hills	10/22/2020 10:52 AM
485	Trinity River	10/22/2020 10:39 AM
486	Vacant land areas adjacent to Tandy Hills Natural Area	10/22/2020 10:20 AM
487	Heavily forested areas in East FW	10/22/2020 9:38 AM
488	open space walking trails	10/22/2020 9:33 AM
489	Trinity River	10/22/2020 8:51 AM
490	Back Nine of golf course @ Lake Country Estates	10/22/2020 8:30 AM
491	Trinity river	10/22/2020 7:42 AM
492	Leroy Schuman Boy Scout Park, Lake Worth	10/22/2020 7:36 AM
493	Lake country back 9	10/22/2020 6:41 AM
494	The wooded areas around Marine Creek Lake.	10/22/2020 5:09 AM
495	Back 9 Eagle Mountain Golf Course -76179	10/22/2020 4:26 AM
496	FW nature center	10/21/2020 10:53 PM
497	Coyotes, deer, and wildlife inhabit the woods off Marine Creek Parkway at the 820 service road. The land is for sale.	10/21/2020 9:05 PM
498	save as many trees as possible	10/21/2020 7:57 PM
499	Lake Worth area	10/21/2020 7:43 PM
500	Trinity Park	10/21/2020 7:31 PM
501	Marine creek area	10/21/2020 7:25 PM
502	Trinity River	10/21/2020 7:21 PM
503	Eagle mountain lake and park	10/21/2020 7:03 PM
504	Tandy Hills Natural Area	10/21/2020 7:03 PM
505	Fort Worth Nature Center and Refuge	10/21/2020 6:23 PM
506	the buffer zones surrounding the reservoir lakes: Benbrook, Eagle Mt Lake, Lake Worth	10/21/2020 5:36 PM
507	wildlife and their habitats	10/21/2020 5:07 PM
508	Golf Course in Lake Country Subdivision	10/21/2020 4:34 PM

509	The "back nine" in the Eagle Ranch/Lake Country area 76179	10/21/2020 4:29 PM
510	The old Lake Country Golf Course 7407 Golf Club Dr.	10/21/2020 3:40 PM
511	Stockyards area	10/21/2020 3:40 PM
512	Green Space on Heron Drive 76108	10/21/2020 3:33 PM
513	River area	10/21/2020 3:29 PM
514	7407 golf club dr	10/21/2020 2:49 PM
515	Open spaces and city owned lands around lake worth	10/21/2020 2:37 PM
516	Lake Worth - Maybe Lake Diving?	10/21/2020 2:17 PM
517	Trinity River	10/21/2020 2:13 PM
518	7407 Golf Club Drive	10/21/2020 2:05 PM
519	The area just west of the Chisholm Trail Parkway, between Dirks Rd and Dutch Branch Rd. This is a non developed area (with prairie grasses and a stream) in a medical area. Having a green space would provide a great benefit for healthcare workers, patients, and the community. This would also preserve a little habitat that is being lost to big residential developments in the area.	10/21/2020 1:07 PM
520	7407 Golf Club Drive	10/21/2020 12:56 PM
521	7407 Golf Club Drive	10/21/2020 12:56 PM
522	Fort Worth Nature Center	10/21/2020 12:55 PM
523	Fort Worth Nature Refuge	10/21/2020 12:51 PM
524	FW Nature Center	10/21/2020 12:40 PM
525	Lake Worth	10/21/2020 12:13 PM
526	Old golf course off Boat Club Rd by Eagle Mountain Lake	10/21/2020 11:46 AM
527	Deserted neighborhood golf courses (Lake Country, Lost Creek)	10/21/2020 11:30 AM
528	7407 Golf Club Drive	10/21/2020 11:16 AM
529	prairies	10/21/2020 11:14 AM
530	7407 Golf Club Drive (back nine of old golf course)	10/21/2020 11:12 AM
531	The area west of Hulen behind the Oakmont Walmart down to Bellaire St	10/21/2020 10:35 AM
532	Marine Creek	10/21/2020 10:28 AM
533	Trinity River	10/21/2020 10:22 AM
534	Along Trinity River	10/21/2020 10:18 AM
535	Lake Country Back 9 Golf Course - 7407 Golf Club Drive	10/21/2020 10:04 AM
536	Riparian zones	10/21/2020 9:53 AM
537	Boat club golf nine hole	10/21/2020 9:50 AM
538	7407 Golf Club Drive	10/21/2020 9:48 AM
539	7407 Golf Club Drive	10/21/2020 9:43 AM
540	Front and Back nine of the defunct Eagle Mountain Golf Course that developer has tried to place multi and single family homes, and has been denied so far by zoning commission.	10/21/2020 9:40 AM
541	Back nine golf course (7407 Golf Club Drive)	10/21/2020 9:37 AM
542	7407 Golf Club Drive	10/21/2020 9:32 AM
543	2871 and Chapin	10/21/2020 9:27 AM

544	Trinity River/Trails	10/21/2020 9:11 AM
545	Trinity River	10/21/2020 9:07 AM
546	Trinity River	10/21/2020 9:06 AM
547	Tandy Hills/Broadcast Hill natural prairie	10/21/2020 9:01 AM
548	Prairie lands	10/21/2020 8:42 AM
549	3300 Golf Club Drive (old back Nine of Fort Worth Country Club)	10/21/2020 8:31 AM
550	Remaining Prairie habitat	10/21/2020 8:23 AM
551	3300 Golf Club Drive (old back nine)	10/21/2020 8:20 AM
552	tandy hills natural area	10/21/2020 8:13 AM
553	old growth floodplain and riparian forest	10/21/2020 8:09 AM
554	Would love to see the Trinity River cleaned up.	10/21/2020 7:52 AM
555	Trinity River acess points	10/21/2020 7:50 AM
556	Tandy Hills	10/21/2020 7:30 AM
557	All floodplains and buffers around streams and creeks	10/21/2020 7:25 AM
558	Trinity River	10/21/2020 7:19 AM
559	Trinity River Corridor	10/21/2020 6:21 AM
560	all along the trinity (trails)	10/21/2020 5:57 AM
561	Fort Worth Prairie Southwest	10/21/2020 1:33 AM
562	Open areas around Lake worth	10/20/2020 7:21 PM
563	The prairies on the north and west side of Fort Worth.	10/20/2020 2:18 PM
564	Areas around Lake Worth	10/20/2020 1:58 PM
565	Prairies and grasslands	10/19/2020 8:07 PM
566	Tandy Hills	10/19/2020 7:44 PM
567	river trails	10/19/2020 6:53 PM
568	The land between 820 and Silver Creek and south of Heron Drive	10/19/2020 6:36 PM
569	Below the Lake Worth Dam - Major Trash/Litter/Dumping Issues	10/19/2020 5:17 PM
570	east Fort Worth	10/19/2020 5:01 PM
571	South side of Lake Worth nest Heron	10/19/2020 4:02 PM
572	Large undeveloped areas in the West Fork and Clear Fork Trinity River floodplains	10/19/2020 3:38 PM
573	Area south of Heron Road near Las Vegas Trail	10/19/2020 3:05 PM
574	areas around Lake Worth	10/19/2020 2:22 PM
575	Lake Worth	10/19/2020 2:12 PM
576	Lake Worth	10/19/2020 2:04 PM
577	Tandy Hills Natural area	10/19/2020 2:01 PM
578	All green public space around Lake Worth	10/19/2020 1:58 PM
579	land between heron drive and silver creek road	10/19/2020 1:35 PM
580	Acreage just south of Heron Drive "adjacent to" Lake Worth. Bounded by Heron Dr, Silver Creek Road and 820/Las Vegas Trail. This large area is a wonderful opportunity for the future and Fort Worth.	10/19/2020 1:34 PM

581	Nance Ranch	10/19/2020 1:33 PM
582	undeveloped areas around Lake Worth	10/19/2020 1:27 PM
583	Around Lake Worth	10/19/2020 1:17 PM
584	TRINITY PARK	10/19/2020 11:57 AM
585	Property along Bonds Ranch Rd, west of Business 287, all the way to Morris Dido Newark Rd, that whole area	10/19/2020 8:21 AM
586	Trinity River	10/19/2020 8:21 AM
587	SE corner of Hulen and Bellaire	10/19/2020 6:49 AM
588	Village Creek Drying Beds	10/19/2020 4:05 AM
589	Tandy Hills	10/18/2020 7:51 PM
590	Trinity river trails	10/18/2020 7:50 PM
591	Tandy Hills	10/18/2020 7:29 PM
592	Prairies	10/18/2020 3:40 PM
593	Praries	10/18/2020 3:14 PM
594	Tandy Hills	10/18/2020 12:34 PM
595	Fort Worth Prairie (southwest side)	10/18/2020 9:46 AM
596	undeveloped area along cross timbers hiking trail between Hulen and Bryant Irvin	10/18/2020 9:37 AM
597	Tandy Hills	10/18/2020 9:03 AM
598	Fort Worth nature preserve	10/18/2020 8:26 AM
599	Nature center	10/18/2020 8:23 AM
600	Trinity River areas	10/18/2020 8:16 AM
601	Fort Worth Nature Center	10/18/2020 8:05 AM
602	Airfield falls	10/18/2020 7:22 AM
603	Tandy hills	10/18/2020 7:13 AM
604	Trinity Park	10/18/2020 7:00 AM
605	Eagle mountain	10/17/2020 8:37 PM
606	Western tarrant county — I see lots of hawks or did see, but their habitat is being converted into suburban housing	10/17/2020 8:29 PM
607	Cross Timbers post oaks	10/17/2020 8:06 PM
608	Edwards Ranch area	10/17/2020 7:09 PM
609	Trinity river banks	10/17/2020 6:18 PM
610	Some of the undeveloped land in the clear fork area	10/17/2020 4:26 PM
611	French Lake and adjacent creeks	10/17/2020 3:50 PM
612	Botanical gardens	10/17/2020 3:20 PM
613	Trinity River	10/17/2020 1:46 PM
614	Natural prairie, including Tandy Hills	10/17/2020 1:23 PM
615	Northwest FW/Tarrant County	10/17/2020 12:50 PM
616	Any wetland area	10/17/2020 11:08 AM
617	Walsh ranch prairie	10/17/2020 10:50 AM

619Prairies10/17/2020 8:23 AM620Tandy Hills10/17/2020 8:20 AM621The Trinity River10/17/2020 4:25 AM622Botanical gardens10/16/2020 10:10 PM623Mary's creek west of loop 82010/16/2020 7:32 PM624Tandy Hills10/16/2020 6:03 PM625Fort Worth Nature Center10/16/2020 5:40 PM626Trinity River/Forest Park Area10/16/2020 5:40 PM	618	Nature Center	10/17/2020 9:27 AM
620 Tandy Hills 10/17/2020 8:20 AM 621 The Trinity River 10/17/2020 4:25 AM 622 Botanical gardens 10/16/2020 10:10 PM 623 Mary's creek west of loop 820 10/16/2020 7:32 PM 624 Tandy Hills 10/16/2020 6:40 PM 625 Fort Worth Nature Center 10/16/2020 5:40 PM 626 Trinity River/Forest Park Area 10/16/2020 5:40 PM 627 Neighborhood parks 10/16/2020 5:40 PM 628 Trinity River/Forest Park Area 10/16/2020 4:23 PM 629 Botanical gardons 10/16/2020 4:32 PM 629 Botanical gardons 10/16/2020 4:32 PM 620 Trinity river 10/16/2020 3:31 PM 621 Statischer developed at Itis time because a developer needs to secure land for a second entrance and reacting a pared cart paths that can be repurposed into walking paths. Little Marys Creek antrophysics summals to do this: The closed 102 Creek galf combars summals to do this: Statischer are no parks within the Lost Creek Neighborhood. 10/16/2020 2:48 PM 631 Natural area with amenties on the Northside of Fort Worth 10/16/2020 2:48 PM 632 Vacant lots and medians should be planted with natrive te			
Ref The Trinity River 10/17/2020 4:25 AM 622 Botanical gardens 10/16/2020 10:10 PM 623 Mary's creek west of loop 820 10/16/2020 7:32 PM 624 Taruby Hills 10/16/2020 6:03 PM 625 Fort Worth Nature Center 10/16/2020 6:04 PM 626 Trinity River/Forest Park Area 10/16/2020 4:23 PM 627 Neighborhood parks 10/16/2020 4:23 PM 628 Trinity river 10/16/2020 4:23 PM 629 Botanical gardens 10/16/2020 3:35 PM 629 Botanical gardens 10/16/2020 3:35 PM 630 The Loss of part high torth optic outs a developer neclosed golf course area via the developer has been unable to do this. The closed lost Creek of course area via phas that can be requiposed lost walking phasit. Little Marys Creek runs through the golf course the probuben phas to walking phasit. Little Marys Creek runs through the golf course the probule apt AW of the west side of the city. Currently three are no parks within the Lost Creek Neighborhood. 10/16/2020 2:48 PM 631 Natural area with amenities on the Northside of Fort Worth 10/16/2020 7:08 AM 632 Vacant lots and medians should be planted with native texas plants/wildflowers to provide apt AK 10/16/2020 7:02 AM		Tandy Hills	
623Mary's creek west of loop 82010/16/2020 7:32 PM624Tandy Hills10/16/2020 6:03 PM625Fort Worth Nature Center10/16/2020 5:40 PM626Tinily RiverForest Park Area10/16/2020 5:40 PM627Neighborhood parks10/16/2020 4:23 PM628Tininiy river10/16/2020 4:22 PM629Botanical gardens10/16/2020 3:35 PM630The Lost Creek Neighborhood contains a 700 acre closed golf course. The closed golf cannot be developed at this time because a developer needs to secure land for a second entrance and be developer has been unable to do this. The closed Lost Creek golf courses already has paved cart paths that can be repurposed into walking paths. Little Marys Creek arises and could provide habitat. The closed Lost Creek golf course and would provide habitat for walding as well as a filter for stormwater entering the Tining Niver. If this land is developed, it would increase improvidue spilore options to purchase the golf course to provide a park on the west side of the city. Currently wildifferbird habitat.10/16/2020 2:48 PM631Natural area with amenities on the Northside of Fort Worth Mould increase in provide wildifferbird habitat.10/16/2020 1:59 AM633Stella Rowan praine10/16/2020 7:08 AM634Trinity riverbottoms in far east Fort Worth10/16/2020 7:08 AM635Stella Rowan praine10/16/2020 6:22 AM636Park spaces around lakes10/16/2020 6:32 AM637Fort Worth Nature Center10/16/2020 6:32 AM638City land south of heron dr between Las Vegas tr. and silver creek road.10/16/2020 6:32 AM	621		10/17/2020 4:25 AM
524Tandy Hills10/16/2020 6:03 PM625Fort Worth Nature Center10/16/2020 5:40 PM626Trinity River/Forest Park Area10/16/2020 5:40 PM627Neighborhood parks10/16/2020 4:23 PM628Trinity river10/16/2020 4:23 PM629Botanical gardens10/16/2020 3:35 PM629Botanical gardens10/16/2020 3:35 PM620Statical gardens10/16/2020 3:35 PM630The Lost Creek Neighborhood contains a 700 acre closed golf course. The closed golf cannot be developed at this time because a developer needs to secure land for a second entrance and arleady has paved cart paths that can be repurposed into walking paths. Little Marys Creek arleady has paved cart paths that can be repurposed into walking avell as a filter for stormwater entering the Tining Fiver. If this land is developed, it would increase impervious straces and called to downstream flooding issues. The City of Fort Worth Should explore options to purchase the golf course to provide a park on the west side of the city. Currently wildlife/bird habitat.10/16/2020 2:48 PM631Natural area with amenities on the Northside of Fort Worth Mold Explore option of the Walsh Ranch as it is part of a disappearing praine10/16/2020 10:59 AM633portion of the Walsh Ranch as it is part of a disappearing praine10/16/2020 7:08 AM634Trinity riverbottoms in far east Fort Worth10/16/2020 6:32 AM635Stella Rowan praine10/16/2020 6:39 AM636Park spaces around lakes10/16/2020 6:22 AM637Fort Worth Nature Center10/16/2020 6:22 AM638City land sou	622	Botanical gardens	10/16/2020 10:10 PM
E25Fort Worth Nature Center10/16/2020 5:40 PM626Trinity River/Forest Park Area10/16/2020 5:40 PM627Neighborhood parks10/16/2020 4:23 PM628Trinity river10/16/2020 3:35 PM629Botanical gardens10/16/2020 3:35 PM630The Lost Creek Neighborhood contains a 700 acre closed golf course. The closed golf cannot exit. So far the developer has been unable to do this. The closed Lost Creek Qif Course, runs through the golf course and would provide habitat for would in crease impervious surfaces and could lead to downstream flooding issues. The City of Fort Worth Should explore ortions to purchas the golf course to provide a park on the west side of the city. Currently there are no parks within the Lost Creek Neighborhood.10/16/2020 2:48 PM631Natural area with amenities on the Northside of Fort Worth10/16/2020 1:59 AM632Vacant lots and medians should be planted with native texas plants/wildflowers to provide and with Matter teres are no parks within the Lost Creek Neighborhood.10/16/2020 1:059 AM633portion of the Waish Ranch as it is part of a disappearing prairie10/16/2020 1:059 AM634Trinity riverbottons in far east Fort Worth10/16/2020 7:08 AM635Stella Rowan prairie10/16/2020 7:08 AM636Park spaces around lakes10/16/2020 6:18 AM637Fort Worth Nature Center10/16/2020 6:18 AM638City land south of heron dr between Las Vegas tr. and silver creek road.10/16/2020 6:18 AM641Continued support for Fort Worth Nature Center10/16/2020 6:18 AM642Land between For	623	Mary's creek west of loop 820	10/16/2020 7:32 PM
626Trinity River/Forest Park Area10/16/2020 5:40 PM627Neighborhood parks10/16/2020 4:23 PM628Trinity river10/16/2020 4:23 PM629Botanical gardens10/16/2020 3:35 PM630Botanical gardens10/16/2020 3:35 PM630The Lost Creek Neighborhood contains a 700 acre closed golf course. The closed golf course aready has paved cart paths that can be repurposed into walking paths. Little Marys Creek golf course aready has paved cart paths that can be repurposed into walking paths. Little Marys Creek golf course aready has paved cart paths that can be repurposed into walking paths. Little Marys Creek golf course aready be purchase the golf course to provide a park on the west side of the city. Currently utrives are not ark within the Lost Creek Neighborhodd.631Natural area with amenities on the Northside of Fort Worth10/16/2020 2:48 PM632Vacant lots and medians should be planted with native texas plants/wildflowers to provide10/16/2020 1:59 AM633portion of the Walsh Ranch as it is part of a disappearing prairie10/16/2020 1:0:59 AM634Trinity riverbottoms in far east Fort Worth10/16/2020 1:0:62 AM635Stella Rowan prairie10/16/2020 1:0:62 AM636Park spaces around lakes10/16/2020 1:0:62 AM637Fort Worth Nature Center10/16/2020 1:0:62 AM638City land south of heron of between Las Vegas tr. and silver creek road.10/16/2020 6:23 AM639Additional prairie areas around Benbrook Lake10/16/2020 6:24 AM641Continued support for Fort Worth Nature Center10/16/2020 6:23 AM642	624	Tandy Hills	10/16/2020 6:03 PM
627Neighborhood parks10/16/2020 4:23 PM628Trinity river10/16/2020 3:35 PM629Botanical gardens10/16/2020 3:35 PM630The Lost Creek Neighborhood contains a 700 acre closed golf course. The closed golf course are developed at this time because a developer needs to secure load for a second entrance and eveloped at this time because a developed at this deap because a developed at the developed at the developed at the developed at the developed at this time because a developed at the developed at t	625	Fort Worth Nature Center	10/16/2020 5:40 PM
628Trinity river10/16/2020 4:12 PM629Botanical gardens10/16/2020 3:35 PM630The Lost Creek Neighborhood contains a 700 acre closed golf course. The closed golf cannot be developed at this time because a developer needs to secure land for a second entrance and already has paved cart paths that can be repurposed into walking paths. Little Marys Creek storwater entering the Trinity River. If this land is developed, it would increase imperious surfaces and could lead to downstream flooding issues. The Clove of FOR Worth should explore options to purchase the golf course to provide a park on the west side of the city. Currently there are no parks within the Lost Creek Neighborhood.10/16/2020 2:48 PM631Natural area with amenities on the Northside of Fort Worth10/16/2020 10:59 AM632Vacant lots and medians should be planted with native texas plants/wildflowers to provide wildlife/bird habitat.10/16/2020 10:59 AM633portion of the Walsh Ranch as it is part of a disappearing prairie10/16/2020 10:69 AM634Trinity riverbottoms in far east Fort Worth10/16/2020 7:08 AM635Stella Rowan prairie10/16/2020 10:29 AM636Park spaces around lakes10/16/2020 6:13 AM637Fort Worth Nature Center10/16/2020 6:13 AM638City land south of heron dribetwen Las Vegas tr. and silver creek road.10/16/2020 6:13 AM639Additional prairie areas around Benbrook Lake10/16/2020 6:13 AM639Continued support for Fort Worth Nature Center10/16/2020 6:13 AM639Kaderen10/15/2020 6:13 PM634Continued support for Fort Worth	626	Trinity River/Forest Park Area	10/16/2020 5:40 PM
629Botanical gardens10/16/2020 3:35 PM630The Lost Creek Neighborhood contains a 700 acre closed golf course. The closed golf cannot be developed at this time because a developer needs to secure land for a second entrance and already has paved car paths that can be repurposed into walking paths. Little Marys Creek russ through the golf course and would provide habitat for villelife as well as a filter for stormwater entering the Trinity River. If this Iand is developed, it would increase impervious surfaces and could lead to downstream flooding issues. The City of Fort Worth should explore options to purchase the golf course to provide a park on the west side of the city. Currently there are no parks within the Lost Creek Neighborhood.10/16/2020 2:48 PM631Natural area with amenities on the Northside of Fort Worth10/16/2020 10:59 AM632Vacant lots and medians should be planted with native texas plants/wildflowers to provide wildlife/bird habitat.10/16/2020 7:08 AM634Trinity riverbottoms in far east Fort Worth10/16/2020 7:08 AM635Stella Rowan prairie10/16/2020 7:02 AM636Park spaces around lakes10/16/2020 6:12 AM637Fort Worth Nature Center10/16/2020 6:13 AM638City land south of heron Dr. knd Weatherford10/16/2020 6:13 AM639Additional prairie areas around Benbrook Lake10/16/2020 6:13 AM631Water garden10/15/2020 9:24 PM633Water garden10/15/2020 9:24 PM634Tandy Hills10/15/2020 9:24 PM635Lake Worth10/15/2020 9:32 PM636Additional prairie areas around Benbrook Lake <t< td=""><td>627</td><td>Neighborhood parks</td><td>10/16/2020 4:23 PM</td></t<>	627	Neighborhood parks	10/16/2020 4:23 PM
630The Lost Creek Neighborhood contains a 700 acre closed golf course. The closed golf cannot be developed at this time because a developer needs to secure land for a second entrance and exit. So far the developer has been unable to do this. The closed Lost Creek golf course already has paved can paths that can be repurposed into walking paths. Little Marys Creek nurs through the golf course and would provide habitat for wildlife as well as a filter for ouss surfaces and could lead to downstream flooding issues. The City of Fort Worth should explore points to purchase the golf course to provide pake on the west side of the city. Currently wildlife/bird habitat.10/16/2020 2.48 PM631Natural area with amenities on the Northside of Fort Worth10/16/2020 10.59 AM wildlife/bird habitat.632Vacant lots and medians should be planted with native texas plants/wildflowers to provide wildlife/bird habitat.10/16/2020 10.59 AM633portion of the Walsh Ranch as it is part of a disappearing prairie10/16/2020 7.08 AM634Trinity riverbottoms in far east Fort Worth10/16/2020 7.02 AM635Stella Rowan prairie10/16/2020 7.02 AM636Park spaces around lakes10/16/2020 7.02 AM637Fort Worth Nature Center10/16/2020 6.46 AM638City land south of heron dr between Las Vegas tr. and silver creek road.10/16/2020 6.39 AM639Additional prairie areas around Benbrook Lake10/16/2020 6.32 AM641Continued support for Fort Worth Nature Center10/16/2020 6.32 AM642Land between Fort Worth and Weatherford10/16/2020 6.32 AM643Water garden10/15/2020 6.32 AM6	628	Trinity river	10/16/2020 4:12 PM
be developed at this time because a developer needs to secure land for a second netrance and surf, so far the developer has been unable to do this. The closed Lost Creek opt courses already has paved cart paths that can be repurposed into walking paths. Little Marys Creek and the developer has been unable to do this. The closed Lost Creek opt courses surfaces and could lead to downstream flooding issues. The City of Fort Worth should explore options to purchase the golf course to provide a park on the west side of the city. Currently there are no parks within the Lost Creek Neighborhood.10/16/2020 2:48 PM63101Natural area with amenities on the Northside of Fort Worth10/16/2020 10:59 AM6322Yacant lots and medians should be planted with native texas plants/wildflowers to provide wildfle/Dird habitat.10/16/2020 10:59 AM633portion of the Walsh Ranch as it is part of a disappearing prairie10/16/2020 10:59 AM634Trinity riverbottoms in far east Fort Worth10/16/2020 7:08 AM635Stella Rowan prairie10/16/2020 7:08 AM636Park spaces around lakes10/16/2020 6:39 AM637Fort Worth Nature Center10/16/2020 6:39 AM638City land south of heron dr between Las Vegas tr. and silver creek road.10/16/2020 6:30 AM639Additional prairie areas around Benbrook Lake10/16/2020 6:32 AM640Tandy Hills10/16/2020 6:30 AM641Continued support for Fort Worth Nature Center10/16/2020 6:30 AM642Lak between Fort Worth and Weatherford10/16/2020 6:30 AM643Water garden10/15/2020 6:30 AM644Qua cres between Heron Dr. And Whi	629	Botanical gardens	10/16/2020 3:35 PM
632Vacant lots and medians should be planted with native texas plants/wildflowers to provide wildlife/bird habitat.10/16/2020 10:59 AM633portion of the Walsh Ranch as it is part of a disappearing prairie10/16/2020 7:08 AM634Trinity riverbottoms in far east Fort Worth10/16/2020 7:08 AM635Stella Rowan prairie10/16/2020 7:08 AM636Park spaces around lakes10/16/2020 7:02 AM637Fort Worth Nature Center10/16/2020 7:02 AM638City land south of heron dr between Las Vegas tr. and silver creek road.10/16/2020 6:13 AM639Additional prairie areas around Benbrook Lake10/16/2020 6:12 AM640Tandy Hills10/16/2020 6:13 AM641Continued support for Fort Worth Nature Center10/15/2020 6:01 AM642Land between Fort Worth and Weatherford10/15/2020 7:36 PM643Water garden10/15/2020 7:36 PM644200 acres between Heron Dr. And White Settlement10/15/2020 7:36 PM645Lake Worth10/15/2020 7:36 PM646Trinity River10/15/2020 7:36 PM647Trinity River10/15/2020 7:36 PM648Trinity River10/15/2020 7:36 PM648Trinity River10/15/2020 7:36 PM648Trinity River10/15/2020 7:36 PM649Yillage Creek Drying Beds10/15/2020 7:34 PM	630	be developed at this time because a developer needs to secure land for a second entrance and exit. So far the developer has been unable to do this. The closed Lost Creek golf course already has paved cart paths that can be repurposed into walking paths. Little Marys Creek runs through the golf course and would provide habitat for wildlife as well as a filter for stormwater entering the Trinity River. If this land is developed, it would increase impervious surfaces and could lead to downstream flooding issues. The City of Fort Worth should explore options to purchase the golf course to provide a park on the west side of the city. Currently	10/16/2020 3:11 PM
wildlife/bird habitat.633portion of the Walsh Ranch as it is part of a disappearing prairie10/16/2020 8:32 AM634Trinity riverbottoms in far east Fort Worth10/16/2020 7:08 AM635Stella Rowan prairie10/16/2020 7:08 AM636Park spaces around lakes10/16/2020 7:02 AM637Fort Worth Nature Center10/16/2020 6:46 AM638City land south of heron dr between Las Vegas tr. and silver creek road.10/16/2020 6:39 AM639Additional prairie areas around Benbrook Lake10/16/2020 6:22 AM640Tandy Hills10/16/2020 6:18 AM641Continued support for Fort Worth Nature Center10/15/2020 6:01 AM642Land between Fort Worth and Weatherford10/15/2020 9:24 PM643Qu acress between Heron Dr. And White Settlement10/15/2020 9:33 PM644Stelke Worth10/15/2020 7:36 PM645Lake Worth10/15/2020 7:36 PM646Trinity River10/15/2020 7:36 PM647Trinity River10/15/2020 6:05 PM648Trinity Trails10/15/2020 6:05 PM649Willage Creek Drying Beds10/15/2020 6:05 PM	631	Natural area with amenities on the Northside of Fort Worth	10/16/2020 2:48 PM
634Trinity riverbottoms in far east Fort Worth10/16/2020 7:08 AM635Stella Rowan prairie10/16/2020 7:08 AM636Park spaces around lakes10/16/2020 7:02 AM637Fort Worth Nature Center10/16/2020 6:46 AM638City land south of heron dr between Las Vegas tr. and silver creek road.10/16/2020 6:39 AM639Additional prairie areas around Benbrook Lake10/16/2020 6:22 AM640Tandy Hills10/16/2020 6:22 AM641Continued support for Fort Worth Nature Center10/16/2020 6:01 AM642Land between Fort Worth and Weatherford10/15/2020 9:24 PM643Water garden10/15/2020 8:03 PM644200 acres between Heron Dr. And White Settlement10/15/2020 7:36 PM645Lake Worth10/15/2020 7:02 PM646Trinity River10/15/2020 7:02 PM647Trinity River10/15/2020 5:20 PM648Trinity Trails10/15/2020 5:20 PM649Wilage Creek Drying Beds10/15/2020 5:20 PM	632		10/16/2020 10:59 AM
635Stella Rowan prairie10/16/2020 7:08 AM636Park spaces around lakes10/16/2020 7:02 AM637Fort Worth Nature Center10/16/2020 6:46 AM638City land south of heron dr between Las Vegas tr. and silver creek road.10/16/2020 6:39 AM639Additional prairie areas around Benbrook Lake10/16/2020 6:22 AM640Tandy Hills10/16/2020 6:18 AM641Continued support for Fort Worth Nature Center10/16/2020 6:11 AM642Land between Fort Worth and Weatherford10/15/2020 9:24 PM643Water garden10/15/2020 9:24 PM644200 acres between Heron Dr. And White Settlement10/15/2020 7:36 PM645Lake Worth10/15/2020 7:36 PM646Trinity River10/15/2020 7:04 PM647Trinity River10/15/2020 6:05 PM648Trinity River10/15/2020 5:20 PM648Vilage Creek Drying Beds10/15/2020 5:20 PM	633	portion of the Walsh Ranch as it is part of a disappearing prairie	10/16/2020 8:32 AM
636Park spaces around lakes10/16/2020 7:02 AM637Fort Worth Nature Center10/16/2020 6:46 AM638City land south of heron dr between Las Vegas tr. and silver creek road.10/16/2020 6:39 AM639Additional prairie areas around Benbrook Lake10/16/2020 6:22 AM640Tandy Hills10/16/2020 6:18 AM641Continued support for Fort Worth Nature Center10/16/2020 6:01 AM642Land between Fort Worth and Weatherford10/15/2020 9:24 PM643Water garden10/15/2020 9:24 PM644200 acres between Heron Dr. And White Settlement10/15/2020 7:36 PM645Lake Worth10/15/2020 7:18 PM646Trinity River10/15/2020 7:04 PM647Trinity River10/15/2020 6:05 PM648Trinity Trails10/15/2020 6:05 PM649Village Creek Drying Beds10/15/2020 4:37 PM	634	Trinity riverbottoms in far east Fort Worth	10/16/2020 7:08 AM
637Fort Worth Nature Center10/16/2020 6:46 AM638City land south of heron dr between Las Vegas tr. and silver creek road.10/16/2020 6:39 AM639Additional prairie areas around Benbrook Lake10/16/2020 6:22 AM640Tandy Hills10/16/2020 6:18 AM641Continued support for Fort Worth Nature Center10/16/2020 6:10 AM642Land between Fort Worth and Weatherford10/15/2020 9:24 PM643Water garden10/15/2020 8:03 PM644200 acres between Heron Dr. And White Settlement10/15/2020 7:36 PM645Lake Worth10/15/2020 7:18 PM646Trinity River10/15/2020 7:04 PM647Trinity River10/15/2020 6:05 PM648Trinity Trails10/15/2020 5:20 PM649Village Creek Drying Beds10/15/2020 4:37 PM	635	Stella Rowan prairie	10/16/2020 7:08 AM
638City land south of heron dr between Las Vegas tr. and silver creek road.10/16/2020 6:39 AM639Additional prairie areas around Benbrook Lake10/16/2020 6:22 AM640Tandy Hills10/16/2020 6:18 AM641Continued support for Fort Worth Nature Center10/16/2020 6:11 AM642Land between Fort Worth and Weatherford10/15/2020 9:24 PM643Water garden10/15/2020 9:24 PM644200 acres between Heron Dr. And White Settlement10/15/2020 7:36 PM645Lake Worth10/15/2020 7:36 PM646Trinity River10/15/2020 7:04 PM647Trinity River10/15/2020 6:05 PM648Trinity Trails10/15/2020 6:05 PM649Village Creek Drying Beds10/15/2020 4:37 PM	636	Park spaces around lakes	10/16/2020 7:02 AM
639Additional prairie areas around Benbrook Lake10/16/2020 6:22 AM640Tandy Hills10/16/2020 6:18 AM641Continued support for Fort Worth Nature Center10/16/2020 6:01 AM642Land between Fort Worth and Weatherford10/15/2020 9:24 PM643Water garden10/15/2020 9:24 PM644200 acres between Heron Dr. And White Settlement10/15/2020 7:36 PM645Lake Worth10/15/2020 7:36 PM646Trinity River10/15/2020 7:18 PM647Trinity River10/15/2020 7:04 PM648Trinity River10/15/2020 6:05 PM649Village Creek Drying Beds10/15/2020 4:37 PM	637	Fort Worth Nature Center	10/16/2020 6:46 AM
640Tandy Hills10/16/2020 6:18 AM641Continued support for Fort Worth Nature Center10/16/2020 6:01 AM642Land between Fort Worth and Weatherford10/15/2020 9:24 PM643Water garden10/15/2020 8:03 PM644200 acres between Heron Dr. And White Settlement10/15/2020 7:36 PM645Lake Worth10/15/2020 7:36 PM646Trinity River10/15/2020 7:04 PM647Trinity River10/15/2020 6:05 PM648Trinity Trails10/15/2020 6:05 PM649Village Creek Drying Beds10/15/2020 4:37 PM	638	City land south of heron dr between Las Vegas tr. and silver creek road.	10/16/2020 6:39 AM
641Continued support for Fort Worth Nature Center10/16/2020 6:01 AM642Land between Fort Worth and Weatherford10/15/2020 9:24 PM643Water garden10/15/2020 8:03 PM644200 acres between Heron Dr. And White Settlement10/15/2020 7:36 PM645Lake Worth10/15/2020 7:18 PM646Trinity River10/15/2020 7:04 PM647Trinity River10/15/2020 7:04 PM648Trinity Trails10/15/2020 5:20 PM649Village Creek Drying Beds10/15/2020 4:37 PM	639	Additional prairie areas around Benbrook Lake	10/16/2020 6:22 AM
642Land between Fort Worth and Weatherford10/15/2020 9:24 PM643Water garden10/15/2020 8:03 PM644200 acres between Heron Dr. And White Settlement10/15/2020 7:36 PM645Lake Worth10/15/2020 7:18 PM646Trinity River10/15/2020 7:04 PM647Trinity River10/15/2020 6:05 PM648Trinity Trails10/15/2020 5:20 PM649Village Creek Drying Beds10/15/2020 4:37 PM	640	Tandy Hills	10/16/2020 6:18 AM
643Water garden10/15/2020 8:03 PM644200 acres between Heron Dr. And White Settlement10/15/2020 7:36 PM645Lake Worth10/15/2020 7:18 PM646Trinity River10/15/2020 7:04 PM647Trinity River10/15/2020 6:05 PM648Trinity Trails10/15/2020 5:20 PM649Village Creek Drying Beds10/15/2020 4:37 PM	641	Continued support for Fort Worth Nature Center	10/16/2020 6:01 AM
644200 acres between Heron Dr. And White Settlement10/15/2020 7:36 PM645Lake Worth10/15/2020 7:18 PM646Trinity River10/15/2020 7:04 PM647Trinity River10/15/2020 6:05 PM648Trinity Trails10/15/2020 5:20 PM649Village Creek Drying Beds10/15/2020 4:37 PM	642	Land between Fort Worth and Weatherford	10/15/2020 9:24 PM
645 Lake Worth 10/15/2020 7:18 PM 646 Trinity River 10/15/2020 7:04 PM 647 Trinity River 10/15/2020 6:05 PM 648 Trinity Trails 10/15/2020 5:20 PM 649 Village Creek Drying Beds 10/15/2020 4:37 PM	643	Water garden	10/15/2020 8:03 PM
646 Trinity River 10/15/2020 7:04 PM 647 Trinity River 10/15/2020 6:05 PM 648 Trinity Trails 10/15/2020 5:20 PM 649 Village Creek Drying Beds 10/15/2020 4:37 PM	644	200 acres between Heron Dr. And White Settlement	10/15/2020 7:36 PM
647Trinity River10/15/2020 6:05 PM648Trinity Trails10/15/2020 5:20 PM649Village Creek Drying Beds10/15/2020 4:37 PM	645	Lake Worth	10/15/2020 7:18 PM
648Trinity Trails10/15/2020 5:20 PM649Village Creek Drying Beds10/15/2020 4:37 PM	646	Trinity River	10/15/2020 7:04 PM
649 Village Creek Drying Beds 10/15/2020 4:37 PM	647	Trinity River	10/15/2020 6:05 PM
	648	Trinity Trails	10/15/2020 5:20 PM
650 mark IV/Western Center 10/15/2020 4:21 PM	649	Village Creek Drying Beds	10/15/2020 4:37 PM
	650	mark IV/Western Center	10/15/2020 4:21 PM

651	Tandy Hills	10/15/2020 3:51 PM
652	Broadcast Hill	10/15/2020 12:59 PM
653	Expand Tandy Hills	10/15/2020 11:37 AM
654	Tandy Hills	10/15/2020 11:34 AM
655	Trinity River Trails - keep them safe with signs regarding points of interest	10/15/2020 10:21 AM
656	Foster Park	10/15/2020 10:21 AM
657	Create more green space in downtown area	10/15/2020 9:51 AM
658	Tandy Hills	10/15/2020 9:12 AM
659	Tandy	10/15/2020 8:17 AM
660	Tandy Hills	10/15/2020 7:57 AM
661	areas around Lake Worth and Eagle Mtn Lake	10/15/2020 7:50 AM
662	Trinity River	10/15/2020 7:32 AM
663	The Trinity River and surrounding floodplain	10/15/2020 6:19 AM
664	Cross timbers and prairie in west Fort Worth close to Walsh ranch	10/15/2020 12:36 AM
665	Tandy Hills	10/14/2020 10:06 PM
666	Native prairie	10/14/2020 8:58 PM
667	Trinity trails	10/14/2020 8:26 PM
668	The large stretch of the West Fork Trinity River between the two White Settlement bridges	10/14/2020 8:25 PM
669	need time to locate	10/14/2020 7:02 PM
670	Creeks, waterways, and surround greenbelts -add trails	10/14/2020 5:34 PM
671	Trinity River - West Fork	10/14/2020 4:26 PM
672	Greenbelt along the Trinity River especially in East FW	10/14/2020 5:19 AM
673	As I get older I find myself enjoying the outdoors and I feel like we do very little about this and only care for the night life which for me kind get old not much going for fort Worth	10/13/2020 9:37 PM
674	All along the branches of the Trinity River	10/13/2020 8:47 PM
675	Everything possible	10/13/2020 5:35 PM
676	Scenery Hill in East FTW	10/13/2020 5:01 PM
677	Tandy Hills Nature Preserve	10/13/2020 4:58 PM
678	Fort Worth Country Day School's "Hill"	10/12/2020 2:14 PM
679	Any remaining stands of cross timbers	10/9/2020 8:40 AM
680	Tandy nature preserve	10/8/2020 10:40 PM
681	Trinity River/Trinity Trails	10/8/2020 8:52 PM
682	The Trinity River	10/8/2020 6:35 PM
683	Tandy Hills	10/8/2020 5:05 PM
684	Atlanta, GA is a great model for green spaces and an extensive in-town trail system (especially the old railroad tracks they converted to parks and paths).	10/8/2020 2:47 PM
685	The ENTIRE trinity river	10/8/2020 2:42 PM
686	Stella Rowan	10/8/2020 2:23 PM

37	Marion Samson Park	11/23/2020 3:09 PM
38	Eagle Mountain Park	11/22/2020 5:58 PM
39	Fort Worth Nature Center & Refuge	11/22/2020 12:30 PM
40	Trinity river area	11/21/2020 4:25 PM
41	Areas around lakes	11/21/2020 8:11 AM
42	Prairie at western and southern borders	11/20/2020 4:04 PM
43	Foster park	11/20/2020 7:00 AM
44	Locations near downtown	11/19/2020 11:37 AM
45	City Parks	11/19/2020 9:34 AM
46	Fort Worth Nature Center	11/18/2020 4:20 PM
47	greenspace connection to downtown and Will Rodgers and Stockyard with Sycamore Creek	11/18/2020 11:26 AM
48	Lake Benbrook environs	11/18/2020 9:42 AM
49	Southside Neighborhood	11/18/2020 6:44 AM
50	Tandy Hills	11/17/2020 9:46 PM
51	Anything in and around the near Southside	11/17/2020 7:14 PM
52	Parks adjacent to Lake Worth	11/17/2020 2:50 PM
53	The Botanic Gardens	11/17/2020 11:38 AM
54	Botanical gardens	11/16/2020 5:29 PM
55	Prairie Park- Great Plains Restoration Council	11/16/2020 9:27 AM
56	Trinity River	11/16/2020 9:08 AM
57	Trinity River	11/16/2020 9:05 AM
58	West shore Lake Arlington	11/15/2020 5:20 PM
59	clear fork of trinity river	11/15/2020 3:29 PM
60	Safe bicycle trails in outlying areas of city-not just the central city lanes inside Loop 820	11/15/2020 2:51 PM
61	Any available lands around Gateway Park	11/15/2020 2:36 PM
62	Natural Prairie Areas	11/15/2020 1:11 PM
63	Large botanical gardens like Australia has	11/15/2020 7:03 AM
64	All parks	11/15/2020 6:42 AM
65	Lake Worth	11/14/2020 8:38 PM
66	Undeveloped land remaining on Edward's Ranch Road	11/14/2020 8:04 PM
67	Fort Worth Nature Center	11/14/2020 2:51 PM
68	North trinity river area	11/14/2020 2:45 PM
69	leave large areas of Prairie undeveloped	11/14/2020 1:31 PM
70	Some areas around lakes to establish walking and hiking paths	11/14/2020 1:01 PM
71	Separate bike paths along the Trinity	11/14/2020 9:42 AM
72	more trails, signage, access to Tandy Park	11/14/2020 7:29 AM
73	Eagle mountain park	11/14/2020 7:14 AM
74	Lake Worth	11/14/2020 6:00 AM

76 Candleridge Greenbelt 11/13/2020 8/26 PM 77 Sansom Park trails 11/13/2020 7/52 PM 78 All takes 11/13/2020 6/54 PM 79 River Legacy Park 11/13/2020 6/54 PM 79 River Legacy Park 11/13/2020 6/54 PM 81 River Inortage at Clear Fork 11/13/2020 3/37 PM 82 Natural Areas around Clear Fork 11/13/2020 3/32 PM 83 continue to develop the trails both paved and unpaved 11/13/2020 3/32 PM 84 Trinity Trails 11/13/2020 1/32 PM 84 Trinity Trails 11/13/2020 1/25 PM 85 Trinity Parks/Trails 11/13/2020 1/25 PM 86 Trinity Parks/Trails 11/13/2020 1/25 PM 87 Any available area as additions to the Fort Worth nature center. 11/13/2020 1/26 PM 88 Nature Retuge 11/13/2020 1/26 PM 89 Any available area as additions to the Fort Worth nature center. 11/13/2020 1/26 PM 80 Fort Worth Nature Center 11/13/2020 1/37 AM 81 Undeveloped lane durating fieat/way 11/13/2020 8/34 AM			
77 Sansom Park trails 11/13/2020 7:52 PM 78 All lakes 11/13/2020 6:54 PM 78 River Legacy Park 11/13/2020 6:36 PM 79 River Legacy Park 11/13/2020 3:36 PM 80 All available land behind the FVBG 11/13/2020 3:36 PM 81 River frontage at Clear Fork 11/13/2020 3:37 PM 81 Natural Areas around Clear Fork 11/13/2020 3:30 PM 83 continue to develop the trails both paved and unpaved 11/13/2020 1:48 PM 84 Trinity Trails 11/13/2020 1:25 PM 85 All existing public parks and green spaces 11/13/2020 1:25 PM 86 Trinity Parks/Trails 11/13/2020 1:25 PM 87 Nature Refuge 11/13/2020 1:25 PM 89 And available area as additions to the Fort Worth nature center. 11/13/2020 1:15 AM 91 Fort Worth Nature Center 11/13/2020 1:16 AM 92 Eagle Mountain trails 11/13/2020 10:21 AM 93 Trinity River 11/13/2020 10:21 AM 94 Undeveloped land outside the loop and land adjacent to other parks and recreational areas	75	Trinity Trail-north of TCC	11/13/2020 8:29 PM
78 All lakes 1/1/3/2020 6:54 PM 79 River Legacy Park 1/1/3/2020 6:36 PM 80 All available land behind the FWBG 1/1/3/2020 3:59 PM 81 River frontage at Clear Fork 1/1/3/2020 3:37 PM 82 Natural Areas around Clear Fork 1/1/3/2020 3:29 PM 83 continue to develop the trails both paved and unpaved 1/1/3/2020 3:20 PM 84 Trinity Trails 1/1/3/2020 1:45 PM 85 All existing public parks and green spaces 1/1/3/2020 1:25 PM 86 Trinity Parks/Trails 1/1/3/2020 1:25 PM 87 Ragle Mountain Lake 1/1/3/2020 1:25 PM 88 Nature Refuge 1/1/3/2020 1:25 PM 89 Any available area as additions to the Fort Worth nature center. 1/1/3/2020 1:25 PM 81 Any available area as additions to the Fort Worth nature center. 1/1/3/2020 1:16 AM 91 Fort Worth Nature Center 1/1/3/2020 1:16 AM 92 Eagle Mountain trails 1/1/3/2020 1:16 AM 93 Indeveloped area along Chieholm Trail Parkway 1/1/3/2020 0:57 AM 94 Undeveloped land	76	Candleridge Greenbelt	11/13/2020 8:26 PM
Pip River Legacy Park 11/13/2020 6:36 PM 80 All available land behind the FWBG 11/13/2020 3:59 PM 81 River frontage at Clear Fork 11/13/2020 3:37 PM 82 Natural Areas around Clear Fork 11/13/2020 3:39 PM 83 continue to develop the trails both paved and unpaved 11/13/2020 3:00 PM 84 Trinity Trails 11/13/2020 1:28 PM 85 All existing public parks and green spaces 11/13/2020 1:21 PM 86 Trinity Parks/Trails 11/13/2020 1:25 PM 87 Eagle Mountain Lake 11/13/2020 1:25 PM 88 Nature Refuge 11/13/2020 1:25 PM 89 Antry available area as additions to the Fort Worth nature center. 11/13/2020 1:25 PM 89 Antry available area as additions to the Fort Worth nature center. 11/13/2020 1:15 ZM 80 Fort Worth Nature Center 11/13/2020 1:0 S7 AM 81 undeveloped area along Chisholm Trail Parkway 11/13/2020 1:0 S7 AM 82 Eagle Mountain trails 11/13/2020 6:0 SAM 83 Trinity River 11/13/2020 6:0 SAM 94 Unde	77	Sansom Park trails	11/13/2020 7:52 PM
80 All available land behind the FWBG 11/13/2020 3:35 PM 81 River frontage at Clear Fork 11/13/2020 3:37 PM 82 Natural Areas around Clear Fork 11/13/2020 3:39 PM 83 continue to develop the trails both paved and unpaved 11/13/2020 3:29 PM 84 Trinity Trails 11/13/2020 1:25 PM 85 All existing public parks and green spaces 11/13/2020 1:25 PM 86 Trinity Parks/Trails 11/13/2020 1:25 PM 87 Eagle Mountain Lake 11/13/2020 1:25 PM 88 Nature Refuge 11/13/2020 1:25 PM 89 Any available area as additions to the Fort Worth nature center. 11/13/2020 1:25 PM 81 Fort Worth Nature Center 11/13/2020 1:37 AM 92 Eagle Mountain trails 11/13/2020 10:37 AM 93 undeveloped and outside the loop and land adjacent to other parks and recreational areas 11/13/2020 9:58 AM 94 Undeveloped and outside the loop and land adjacent to other parks and recreational areas 11/13/2020 9:58 AM 95 Trinity River 11/13/2020 9:58 AM 11/13/2020 9:58 AM 96 Eagle Mountain Park	78	All lakes	11/13/2020 6:54 PM
Bit River frontage at Clear Fork 11/13/2020 3:37 PM 82 Natural Areas around Clear Fork 11/13/2020 3:29 PM 83 continue to develop the trails both paved and unpaved 11/13/2020 3:20 PM 84 Trinity Trails 11/13/2020 1:24 PM 85 All existing public parks and green spaces 11/13/2020 1:24 PM 86 Trinity Parks/Trails 11/13/2020 1:25 PM 87 Eagle Mountain Lake 11/13/2020 1:21 PM 88 Nature Refuge 11/13/2020 1:21 PM 89 Any available area as additions to the Fort Worth nature center. 11/13/2020 1:21 PM 89 Any available area as additions to the Fort Worth nature center. 11/13/2020 1:15 AM 90 FW Botanic Garden 11/13/2020 1:0:37 AM 91 Fort Worth Nature Center 11/13/2020 1:0:21 AM 92 Eagle Mountain trails 11/13/2020 1:0:21 AM 93 undeveloped and autiside the loop and land adjacent to other parks and recreational areas 11/13/2020 0:0:37 AM 93 Undeveloped land outside the loop and land adjacent to other parks and recreational areas 11/13/2020 0:55 AM 94 Undeveloped	79	River Legacy Park	11/13/2020 6:36 PM
B2 Natural Areas around Clear Fork 11/13/2020 3:29 PM B3 continue to develop the trails both paved and unpaved 11/13/2020 3:00 PM B4 Trinity Trails 11/13/2020 1:48 PM B5 All existing public parks and green spaces 11/13/2020 1:25 PM B6 Trinity Parks/Trails 11/13/2020 1:26 PM B7 Eagle Mountain Lake 11/13/2020 1:26 PM B7 Ragle Aray available area as additions to the Fort Worth nature center. 11/13/2020 1:16 PM B7 FW Botanic Garden 11/13/2020 1:15 AM B9 Fort Worth Nature Center 11/13/2020 1:15 AM B1 Fort Worth Nature Center 11/13/2020 1:0:57 AM B2 Eagle Mountain trails 11/13/2020 1:0:37 AM B3 undeveloped area along Chisholm Trail Parkway 11/13/2020 9:58 AM B4 Undeveloped land outside the loop and land adjacent to other parks and recreational areas 11/13/2020 9:59 AM B5 Trinity Rver 11/13/2020 9:59 AM 11/13/2020 9:59 AM B6 Eagle Mountain Park Trails 11/13/2020 9:59 AM 11/13/2020 9:59 AM B7 park land new and old th	80	All available land behind the FWBG	11/13/2020 3:59 PM
Base continue to develop the trails both paved and unpaved 11/13/2020 3:00 PM B4 Trinity Traits 11/13/2020 1:48 PM B5 All existing public parks and green spaces 11/13/2020 1:25 PM B6 Trinity Parks/Trails 11/13/2020 1:26 PM B7 Eagle Mountain Lake 11/13/2020 1:26 PM B7 Eagle Mountain Lake 11/13/2020 1:26 PM B8 Nature Refuge 11/13/2020 1:26 PM B9 Any available area as additions to the Fort Worth nature center. 11/13/2020 1:26 PM B9 FW Botanic Garden 11/13/2020 1:27 PM B1 Fort Worth Nature Center 11/13/2020 1:0:37 AM B2 Eagle Mountain trails 11/13/2020 1:0:37 AM B3 undeveloped area along Chisholm Trail Parkway 11/13/2020 9:58 AM B4 Undeveloped land outside the loop and land adjacent to other parks and recreational areas 11/13/2020 9:58 AM B5 Trinity River 11/13/2020 9:58 AM 11/13/2020 9:58 AM B6 Eagle Mountain Park Trails 11/13/2020 7:32 AM 11/13/2020 9:58 AM B7 park land new and id th have natural features.	81	River frontage at Clear Fork	11/13/2020 3:37 PM
94Trinity Trails11/13/2020 1:48 PM85All existing public parks and green spaces11/13/2020 1:25 PM86Trinity Parks/Trails11/13/2020 1:21 PM87Eagle Mountain Lake11/13/2020 1:2:10 PM88Nature Refuge11/13/2020 1:2:10 PM89Any available area as additions to the Fort Worth nature center.11/13/2020 1:1:2: AM90FW Botanic Garden11/13/2020 1:0: TM91Fort Worth Nature Center11/13/2020 1:0: TM92Eagle Mountain trails11/13/2020 1:0: TAM93undeveloped area along Chisholm Trail Parkway11/13/2020 1:0: TAM94Undeveloped area along Chisholm Trail Parkway11/13/2020 9:54 AM95Trinity River11/13/2020 9:54 AM96Eagle Mountain trails11/13/2020 9:54 AM97park land new and old that have natural features.11/13/2020 9:54 AM98North Fort Worth11/13/2020 9:54 AM99Fort Worth Nature Center11/13/2020 8:27 AM101Chisholm Trail Parkine11/13/2020 7:32 AM102Banks of Trinity and its tributaries11/13/2020 7:32 AM103Eagle Mountain Lake Area11/13/2020 7:33 AM104area east of 820 along the Finity river11/13/2020 7:33 AM105Lake Worth11/13/2020 7:30 AM106Trinity River area with the concrete walkways11/13/2020 7:30 AM107Shorelines around local lakes11/13/2020 7:30 AM108Tandy Hills Natural Area11/13/2020 7:30 AM <t< td=""><td>82</td><td>Natural Areas around Clear Fork</td><td>11/13/2020 3:29 PM</td></t<>	82	Natural Areas around Clear Fork	11/13/2020 3:29 PM
B5All existing public parks and green spaces11/13/2020 1:25 PMB6Trinity Parks/Trails11/13/2020 1:14 PMB7Eagle Mountain Lake11/13/2020 1:25 PMB8Nature Refuge11/13/2020 1:21 PMB9Any available area as additions to the Fort Worth nature center.11/13/2020 1:22 PMB9FW Botanic Garden11/13/2020 1:57 AMB9Fort Worth Nature Center11/13/2020 1:057 AMB9Eagle Mountain trails11/13/2020 1:037 AMB9undeveloped area along Chisholm Trail Parkway11/13/2020 1:021 AMB9Undeveloped area along Chisholm Trail Parkway11/13/2020 9:58 AMB9Trinity River11/13/2020 9:54 AMB9Eagle Mountain Park Trails11/13/2020 9:54 AMB9Eagle Mountain Park Trails11/13/2020 9:54 AMB9Fort Worth Nature Center11/13/2020 9:24 AMB9Fort Worth Nature Center	83	continue to develop the trails both paved and unpaved	11/13/2020 3:00 PM
86Trinity Parks/Trails11/13/2020 1:14 PM87Eagle Mountain Lake11/13/2020 12:51 PM88Nature Refuge11/13/2020 12:10 PM89Any available area as additions to the Fort Worth nature center.11/13/2020 11:52 AM90FW Botanic Garden11/13/2020 11:52 AM91Fort Worth Nature Center11/13/2020 10:57 AM92Eagle Mountain trails11/13/2020 10:37 AM93Undeveloped area along Chisholm Trail Parkway11/13/2020 10:21 AM94Undeveloped land outside the loop and land adjacent to other parks and recreational areas11/13/2020 9:54 AM95Trinity River11/13/2020 9:54 AM96Eagle Mountain Park Trails11/13/2020 9:54 AM97park land new and old that have natural features.11/13/2020 9:54 AM98North Fort Worth11/13/2020 9:54 AM99Fort Worth Nature Center11/13/2020 9:54 AM910Banks of Trinity and its tributaries11/13/2020 9:54 AM911Undeveloped land outside the loop and land adjacent to other parks and recreational areas11/13/2020 9:54 AM912Eagle Mountain Park Trails11/13/2020 9:54 AM913Eagle Mountain Park Trails11/13/2020 9:54 AM914Land new and old that have natural features.11/13/2020 9:54 AM915Land sordering the river11/13/2020 7:32 AM1010Chisholm Trail Parine Remnants11/13/2020 7:32 AM10210Lands bordering the river11/13/2020 7:32 AM1032Lands bordering the river </td <td>84</td> <td>Trinity Trails</td> <td>11/13/2020 1:48 PM</td>	84	Trinity Trails	11/13/2020 1:48 PM
Barger Mature Refuge 11/13/2020 12:10 PM 88 Nature Refuge 11/13/2020 12:10 PM 89 Any available area as additions to the Fort Worth nature center. 11/13/2020 11:52 AM 90 FW Botanic Garden 11/13/2020 10:57 AM 91 Fort Worth Nature Center 11/13/2020 10:57 AM 92 Eagle Mountain trails 11/13/2020 10:37 AM 93 undeveloped area along Chisholm Trail Parkway 11/13/2020 10:21 AM 94 Undeveloped land outside the loop and land adjacent to other parks and recreational areas 11/13/2020 9:55 AM 95 Trinity River 11/13/2020 9:55 AM 96 Eagle Mountain Park Trails 11/13/2020 9:55 AM 97 park land new and old that have natural features. 11/13/2020 9:55 AM 98 North Fort Worth 11/13/2020 9:55 AM 99 Fort Worth Nature Center 11/13/2020 9:55 AM 101 Banks of Trinity and its tributaries 11/13/2020 9:25 AM 102 Banks of Trinity and its tributaries 11/13/2020 9:25 AM 103 Balge Mountain Lake Area 11/13/2020 9:23 AM 104 area ea	85	All existing public parks and green spaces	11/13/2020 1:25 PM
88 Nature Refuge 11/13/2020 12:10 PM 89 Any available area as additions to the Fort Worth nature center. 11/13/2020 11:52 AM 90 FW Botanic Garden 11/13/2020 11:52 AM 91 Fort Worth Nature Center 11/13/2020 10:57 AM 92 Eagle Mountain trails 11/13/2020 10:37 AM 93 undeveloped area along Chisholm Trail Parkway 11/13/2020 10:21 AM 94 Undeveloped land outside the loop and land adjacent to other parks and recreational areas 11/13/2020 9:58 AM 95 Trinity River 11/13/2020 9:54 AM 96 Eagle Mountain Park Trails 11/13/2020 9:54 AM 97 park land new and old that have natural features. 11/13/2020 9:54 AM 98 North Fort Worth 11/13/2020 9:54 AM 99 Fort Worth Nature Center 11/13/2020 9:54 AM 91 park land new and old that have natural features. 11/13/2020 9:54 AM 92 Fort Worth Nature Center 11/13/2020 9:54 AM 93 Fort Worth Nature Center 11/13/2020 9:34 AM 94 Lands bordering the river 11/13/2020 9:34 AM 95 <td>86</td> <td>Trinity Parks/Trails</td> <td>11/13/2020 1:14 PM</td>	86	Trinity Parks/Trails	11/13/2020 1:14 PM
BasAny available area as additions to the Fort Worth nature center.11/13/2020 11:52 AMB90FW Botanic Garden11/13/2020 11:16 AM901Fort Worth Nature Center11/13/2020 10:57 AM922Eagle Mountain trails11/13/2020 01:037 AM933undeveloped area along Chisholm Trail Parkway11/13/2020 01:021 AM944Undeveloped land outside the loop and land adjacent to other parks and recreational areas11/13/2020 0:58 AM955Trinity River11/13/2020 0:55 AM966Eagle Mountain Park Trails11/13/2020 0:55 AM977park land new and old that have natural features.11/13/2020 0:55 AM988North Fort Worth11/13/2020 0:55 AM999Fort Worth Nature Center11/13/2020 0:57 AM1000Banks of Trinity and its tributaries11/13/2020 0:57 AM1011Chisholm Trail Parking11/13/2020 0:57 AM1022Eagle Mountain Park Trails11/13/2020 0:57 AM1033Eagle Mountain Park Trails11/13/2020 0:57 AM104area east of North Fort Worth11/13/2020 0:52 AM105Lands bordering the rivburaires11/13/2020 0:52 AM106Trinity and its tributaries11/13/2020 0:52 AM107Shoreling the river11/13/2020 0:32 AM108Tandy Hills Natural Area11/13/2020 0:33 AM109Lake Worth11/13/2020 0:33 AM1016Trinity River area with the concrete walkways11/13/2020 0:33 AM107Shorelines around local lakes11/13/2020 0:30 AM <tr< td=""><td>87</td><td>Eagle Mountain Lake</td><td>11/13/2020 12:51 PM</td></tr<>	87	Eagle Mountain Lake	11/13/2020 12:51 PM
90FW Botanic Garden11/13/2020 11:16 AM91Fort Worth Nature Center11/13/2020 10:57 AM92Eagle Mountain trails11/13/2020 10:37 AM93undeveloped area along Chisholm Trail Parkway11/13/2020 10:21 AM94Undeveloped land outside the loop and land adjacent to other parks and recreational areas11/13/2020 9:58 AM95Trinity River11/13/2020 9:54 AM96Eagle Mountain Park Trails11/13/2020 9:56 AM97park land new and old that have natural features.11/13/2020 9:57 AM98North Fort Worth11/13/2020 8:57 AM99Fort Worth Nature Center11/13/2020 8:27 AM100Banks of Trinity and its tributaries11/13/2020 7:32 AM101Chisholm Trail Prairie Remnants11/13/2020 7:32 AM102Lands bordering the river11/13/2020 7:33 AM103Eagle Mountain Lake Area11/13/2020 7:33 AM104area east of 820 along the Trinity river11/13/2020 7:33 AM105Lake Worth11/13/2020 7:33 AM106Trinity River area with the concrete walkways11/13/2020 7:30 AM107Shorelines around local lakes11/13/2020 7:30 AM108Tandy Hills Natural Area11/13/2020 7:09 AM109Eagle Mountain Park11/13/2020 7:09 AM109Eagle Mountain Park11/13/2020 7:09 AM109Eagle Mountain Lake Area11/13/2020 7:09 AM109Eagle Mountain Park11/13/2020 7:09 AM109Eagle Mountain Park11/13/2020 7:09	88	Nature Refuge	11/13/2020 12:10 PM
PailFort Worth Nature Center11/13/2020 10:57 AM92Eagle Mountain trails11/13/2020 10:37 AM93undeveloped area along Chisholm Trail Parkway11/13/2020 10:21 AM94Undeveloped land outside the loop and land adjacent to other parks and recreational areas11/13/2020 9:58 AM95Trinity River11/13/2020 9:54 AM96Eagle Mountain Park Trails11/13/2020 9:55 AM97park land new and old that have natural features.11/13/2020 8:57 AM98North Fort Worth11/13/2020 8:27 AM99Fort Worth Nature Center11/13/2020 7:32 AM100Banks of Trinity and its tributaries11/13/2020 7:32 AM101Chisholm Trail Prairie Remnants11/13/2020 7:32 AM102Lands bordering the river11/13/2020 7:31 AM103Eagle Mountain Lake Area11/13/2020 7:30 AM104area east of 820 along the Trinity river11/13/2020 7:30 AM105Lake Worth11/13/2020 7:30 AM106Trinity River area with the concrete walkways11/13/2020 7:30 AM107Shorelines around local lakes11/13/2020 7:30 AM108Tandy Hills Natural Area11/13/2020 7:30 AM109Eagle Mountain Park11/13/2020 7:30 AM101Along the Trinity River11/13/2020 7:30 AM103Eagle Mountain Park11/13/2020 7:30 AM104area east of 820 along the Trinity river11/13/2020 7:30 AM105Lake Worth11/13/2020 7:30 AM106Trinity River area with the c	89	Any available area as additions to the Fort Worth nature center.	11/13/2020 11:52 AM
92Eagle Mountain trails11/13/2020 10:37 AM93undeveloped area along Chisholm Trail Parkway11/13/2020 10:21 AM94Undeveloped land outside the loop and land adjacent to other parks and recreational areas11/13/2020 9:58 AM95Trinity River11/13/2020 9:54 AM96Eagle Mountain Park Trails11/13/2020 9:55 AM97park land new and old that have natural features.11/13/2020 8:57 AM98North Fort Worth11/13/2020 8:27 AM99Fort Worth Nature Center11/13/2020 7:32 AM100Banks of Trinity and its tributaries11/13/2020 7:32 AM101Chisholm Trail Prairie Remnants11/13/2020 7:32 AM102Lands bordering the river11/13/2020 7:31 AM103Eagle Mountain Lake Area11/13/2020 7:30 AM104area east of 820 along the Trinity river11/13/2020 7:30 AM105Lake Worth11/13/2020 7:30 AM106Trinity River area with the concrete walkways11/13/2020 7:30 AM107Shorelines around local lakes11/13/2020 7:30 AM108Tandy Hills Natural Area11/13/2020 7:30 AM109Eagle Mountain Park11/13/2020 7:30 AM101Along the Trinity River11/13/2020 7:30 AM103Barle Mountain Park11/13/2020 7:30 AM104Along the Trinity River11/13/2020 7:30 AM105Lake Worth11/13/2020 7:30 AM106Trinity River area with the concrete walkways11/13/2020 7:30 AM107Shorelines around local lak	90	FW Botanic Garden	11/13/2020 11:16 AM
93undeveloped area along Chisholm Trail Parkway11/13/2020 10:21 AM94Undeveloped land outside the loop and land adjacent to other parks and recreational areas11/13/2020 9:58 AM95Trinity River11/13/2020 9:54 AM96Eagle Mountain Park Trails11/13/2020 9:55 AM97park land new and old that have natural features.11/13/2020 8:57 AM98North Fort Worth11/13/2020 8:27 AM99Fort Worth Nature Center11/13/2020 7:32 AM100Banks of Trinity and its tributaries11/13/2020 7:32 AM101Chisholm Trail Prairie Remnants11/13/2020 7:32 AM102Lands bordering the river11/13/2020 7:32 AM103Eagle Mountain Lake Area11/13/2020 7:31 AM104area east of 820 along the Trinity river11/13/2020 7:30 AM105Lake Worth11/13/2020 7:30 AM106Trinity River area with the concrete walkways11/13/2020 7:30 AM107Shorelines around local lakes11/13/2020 7:30 AM108Tandy Hills Natural Area11/13/2020 7:30 AM109Eagle Mountain Park11/13/2020 7:30 AM109Eagle Mountain Park11/13/2020 7:30 AM109Shorelines around local lakes11/13/2020 7:30 AM109Eagle Mountain Park11/13/2020 6:56 AM109Eagle Mountain Park11/13/2020 6:56 AM109Eagle Mountain Park11/13/2020 6:56 AM100Along the Trinity River11/13/2020 6:56 AM101Along the Trinity River11/13/20	91	Fort Worth Nature Center	11/13/2020 10:57 AM
94Undeveloped land outside the loop and land adjacent to other parks and recreational areas11/13/2020 9:58 AM95Trinity River11/13/2020 9:54 AM96Eagle Mountain Park Trails11/13/2020 9:56 AM97park land new and old that have natural features.11/13/2020 9:57 AM98North Fort Worth11/13/2020 8:57 AM99Fort Worth Nature Center11/13/2020 8:27 AM100Banks of Trinity and its tributaries11/13/2020 7:32 AM101Chisholm Trail Prairie Remnants11/13/2020 7:32 AM102Lands bordering the river11/13/2020 7:32 AM103Eagle Mountain Lake Area11/13/2020 7:31 AM104area east of 820 along the Trinity river11/13/2020 7:30 AM105Lake Worth11/13/2020 7:30 AM106Trinity River area with the concrete walkways11/13/2020 7:30 AM107Shorelines around local lakes11/13/2020 7:30 AM108Tandy Hills Natural Area11/13/2020 7:30 AM109Eagle Mountain Park11/13/2020 7:30 AM109Eagle Mountain Park11/13/2020 7:30 AM109Fort Worth Botanic Garden11/13/2020 7:09 AM	92	Eagle Mountain trails	11/13/2020 10:37 AM
95 Trinity River 11/13/2020 9:54 AM 96 Eagle Mountain Park Trails 11/13/2020 9:05 AM 97 park land new and old that have natural features. 11/13/2020 8:57 AM 98 North Fort Worth 11/13/2020 8:46 AM 99 Fort Worth Nature Center 11/13/2020 8:27 AM 100 Banks of Trinity and its tributaries 11/13/2020 7:32 AM 101 Chisholm Trail Prairie Remnants 11/13/2020 7:32 AM 102 Lands bordering the river 11/13/2020 7:31 AM 103 Eagle Mountain Lake Area 11/13/2020 7:32 AM 104 area east of 820 along the Trinity river 11/13/2020 7:31 AM 105 Lake Worth 11/13/2020 7:30 AM 106 Trinity River area with the concrete walkways 11/13/2020 7:30 AM 107 Shorelines around local lakes 11/13/2020 7:30 AM 108 Tandy Hills Natural Area 11/13/2020 7:30 AM 109 Eagle Mountain Park 11/13/2020 7:09 AM 109 Eagle Mountain Park 11/13/2020 7:09 AM 109 Eagle Mountain Park 11/13/2020 6:58 AM	93	undeveloped area along Chisholm Trail Parkway	11/13/2020 10:21 AM
P96Eagle Mountain Park Trails11/13/2020 9:05 AM997park land new and old that have natural features.11/13/2020 8:57 AM998North Fort Worth11/13/2020 8:46 AM999Fort Worth Nature Center11/13/2020 8:27 AM100Banks of Trinity and its tributaries11/13/2020 7:42 AM101Chisholm Trail Prairie Remnants11/13/2020 7:32 AM102Lands bordering the river11/13/2020 7:32 AM103Eagle Mountain Lake Area11/13/2020 7:31 AM104area east of 820 along the Trinity river11/13/2020 7:30 AM105Lake Worth11/13/2020 7:30 AM106Trinity River area with the concrete walkways11/13/2020 7:30 AM107Shorelines around local lakes11/13/2020 7:09 AM108Tandy Hills Natural Area11/13/2020 7:09 AM109Eagle Mountain Park11/13/2020 6:56 AM110Along the Trinity River11/13/2020 6:56 AM110Fort Worth Botanic Garden11/13/2020 6:56 AM	94	Undeveloped land outside the loop and land adjacent to other parks and recreational areas	11/13/2020 9:58 AM
ProcessPark land new and old that have natural features.11/13/2020 8:57 AM997park land new and old that have natural features.11/13/2020 8:57 AM998North Fort Worth11/13/2020 8:27 AM999Fort Worth Nature Center11/13/2020 8:27 AM1000Banks of Trinity and its tributaries11/13/2020 7:32 AM1011Chisholm Trail Prairie Remnants11/13/2020 7:38 AM102Lands bordering the river11/13/2020 7:32 AM103Eagle Mountain Lake Area11/13/2020 7:31 AM104area east of 820 along the Trinity river11/13/2020 7:30 AM105Lake Worth11/13/2020 7:30 AM106Trinity River area with the concrete walkways11/13/2020 7:30 AM107Shorelines around local lakes11/13/2020 7:09 AM108Tandy Hills Natural Area11/13/2020 6:58 AM110Along the Trinity River11/13/2020 6:56 AM110Along the Trinity River11/13/2020 6:56 AM	95	Trinity River	11/13/2020 9:54 AM
North Fort Worth11/13/2020 8:46 AM99Fort Worth Nature Center11/13/2020 8:27 AM100Banks of Trinity and its tributaries11/13/2020 7:42 AM101Chisholm Trail Prairie Remnants11/13/2020 7:38 AM102Lands bordering the river11/13/2020 7:32 AM103Eagle Mountain Lake Area11/13/2020 7:31 AM104area east of 820 along the Trinity river11/13/2020 7:31 AM105Lake Worth11/13/2020 7:30 AM106Trinity River area with the concrete walkways11/13/2020 7:30 AM107Shorelines around local lakes11/13/2020 7:09 AM108Tandy Hills Natural Area11/13/2020 7:09 AM109Eagle Mountain Park11/13/2020 6:56 AM110Along the Trinity River11/13/2020 6:56 AM110Fort Worth Botanic Garden11/13/2020 6:45 AM	96	Eagle Mountain Park Trails	11/13/2020 9:05 AM
P99Fort Worth Nature Center11/13/2020 8:27 AM100Banks of Trinity and its tributaries11/13/2020 7:42 AM101Chisholm Trail Prairie Remnants11/13/2020 7:38 AM102Lands bordering the river11/13/2020 7:32 AM103Eagle Mountain Lake Area11/13/2020 7:31 AM104area east of 820 along the Trinity river11/13/2020 7:31 AM105Lake Worth11/13/2020 7:30 AM106Trinity River area with the concrete walkways11/13/2020 7:30 AM107Shorelines around local lakes11/13/2020 7:09 AM108Tandy Hills Natural Area11/13/2020 7:09 AM109Eagle Mountain Park11/13/2020 6:56 AM110Along the Trinity River11/13/2020 6:56 AM111Fort Worth Botanic Garden11/13/2020 6:45 AM	97	park land new and old that have natural features.	11/13/2020 8:57 AM
100Banks of Trinity and its tributaries11/13/2020 7:42 AM101Chisholm Trail Prairie Remnants11/13/2020 7:38 AM102Lands bordering the river11/13/2020 7:32 AM103Eagle Mountain Lake Area11/13/2020 7:31 AM104area east of 820 along the Trinity river11/13/2020 7:30 AM105Lake Worth11/13/2020 7:30 AM106Trinity River area with the concrete walkways11/13/2020 7:30 AM107Shorelines around local lakes11/13/2020 7:09 AM108Tandy Hills Natural Area11/13/2020 7:09 AM109Eagle Mountain Park11/13/2020 6:56 AM110Along the Trinity River11/13/2020 6:56 AM111Fort Worth Botanic Garden11/13/2020 6:45 AM	98	North Fort Worth	11/13/2020 8:46 AM
101Chisholm Trail Prairie Remnants11/13/2020 7:38 AM102Lands bordering the river11/13/2020 7:32 AM103Eagle Mountain Lake Area11/13/2020 7:31 AM104area east of 820 along the Trinity river11/13/2020 7:31 AM105Lake Worth11/13/2020 7:30 AM106Trinity River area with the concrete walkways11/13/2020 7:30 AM107Shorelines around local lakes11/13/2020 7:09 AM108Tandy Hills Natural Area11/13/2020 7:09 AM109Eagle Mountain Park11/13/2020 6:58 AM110Along the Trinity River11/13/2020 6:56 AM111Fort Worth Botanic Garden11/13/2020 6:45 AM	99	Fort Worth Nature Center	11/13/2020 8:27 AM
102Lands bordering the river11/13/2020 7:32 AM103Eagle Mountain Lake Area11/13/2020 7:31 AM104area east of 820 along the Trinity river11/13/2020 7:31 AM105Lake Worth11/13/2020 7:30 AM106Trinity River area with the concrete walkways11/13/2020 7:30 AM107Shorelines around local lakes11/13/2020 7:09 AM108Tandy Hills Natural Area11/13/2020 7:09 AM109Eagle Mountain Park11/13/2020 6:58 AM110Along the Trinity River11/13/2020 6:58 AM111Fort Worth Botanic Garden11/13/2020 6:45 AM	100	Banks of Trinity and its tributaries	11/13/2020 7:42 AM
103Eagle Mountain Lake Area11/13/2020 7:31 AM104area east of 820 along the Trinity river11/13/2020 7:31 AM105Lake Worth11/13/2020 7:30 AM106Trinity River area with the concrete walkways11/13/2020 7:30 AM107Shorelines around local lakes11/13/2020 7:30 AM108Tandy Hills Natural Area11/13/2020 7:09 AM109Eagle Mountain Park11/13/2020 6:58 AM110Along the Trinity River11/13/2020 6:56 AM111Fort Worth Botanic Garden11/13/2020 6:45 AM	101	Chisholm Trail Prairie Remnants	11/13/2020 7:38 AM
104area east of 820 along the Trinity river11/13/2020 7:31 AM105Lake Worth11/13/2020 7:30 AM106Trinity River area with the concrete walkways11/13/2020 7:30 AM107Shorelines around local lakes11/13/2020 7:09 AM108Tandy Hills Natural Area11/13/2020 7:09 AM109Eagle Mountain Park11/13/2020 6:58 AM110Along the Trinity River11/13/2020 6:56 AM111Fort Worth Botanic Garden11/13/2020 6:45 AM	102	Lands bordering the river	11/13/2020 7:32 AM
105Lake Worth11/13/2020 7:30 AM106Trinity River area with the concrete walkways11/13/2020 7:30 AM107Shorelines around local lakes11/13/2020 7:09 AM108Tandy Hills Natural Area11/13/2020 7:09 AM109Eagle Mountain Park11/13/2020 6:58 AM110Along the Trinity River11/13/2020 6:56 AM111Fort Worth Botanic Garden11/13/2020 6:45 AM	103	Eagle Mountain Lake Area	11/13/2020 7:31 AM
106Trinity River area with the concrete walkways11/13/2020 7:30 AM107Shorelines around local lakes11/13/2020 7:09 AM108Tandy Hills Natural Area11/13/2020 7:09 AM109Eagle Mountain Park11/13/2020 6:58 AM110Along the Trinity River11/13/2020 6:56 AM111Fort Worth Botanic Garden11/13/2020 6:45 AM	104	area east of 820 along the Trinity river	11/13/2020 7:31 AM
107Shorelines around local lakes11/13/2020 7:09 AM108Tandy Hills Natural Area11/13/2020 7:09 AM109Eagle Mountain Park11/13/2020 6:58 AM110Along the Trinity River11/13/2020 6:56 AM111Fort Worth Botanic Garden11/13/2020 6:45 AM	105	Lake Worth	11/13/2020 7:30 AM
108 Tandy Hills Natural Area 11/13/2020 7:09 AM 109 Eagle Mountain Park 11/13/2020 6:58 AM 110 Along the Trinity River 11/13/2020 6:56 AM 111 Fort Worth Botanic Garden 11/13/2020 6:45 AM	106	Trinity River area with the concrete walkways	11/13/2020 7:30 AM
109Eagle Mountain Park11/13/2020 6:58 AM110Along the Trinity River11/13/2020 6:56 AM111Fort Worth Botanic Garden11/13/2020 6:45 AM	107	Shorelines around local lakes	11/13/2020 7:09 AM
110Along the Trinity River11/13/2020 6:56 AM111Fort Worth Botanic Garden11/13/2020 6:45 AM	108	Tandy Hills Natural Area	11/13/2020 7:09 AM
111Fort Worth Botanic Garden11/13/2020 6:45 AM	109	Eagle Mountain Park	11/13/2020 6:58 AM
	110	Along the Trinity River	11/13/2020 6:56 AM
112 Botanical Gardens 11/13/2020 6:40 AM	111	Fort Worth Botanic Garden	11/13/2020 6:45 AM
	112	Botanical Gardens	11/13/2020 6:40 AM

113	Fort Worh nature and refuge area	11/13/2020 6:37 AM
114	Tandy Hills Natural Area	11/13/2020 6:33 AM
115	River Legacy Parks	11/13/2020 6:31 AM
116	Trinity Trails	11/13/2020 6:22 AM
117	Trinity Park	11/13/2020 6:08 AM
118	Trinity River Walks	11/13/2020 5:42 AM
119	Tandy Hills	11/13/2020 5:37 AM
120	Trinity River trails	11/13/2020 5:14 AM
121	Prairies	11/13/2020 5:13 AM
122	Trinity Park	11/13/2020 4:34 AM
123	Trinity River Greenbelt; more trees on trail	11/13/2020 4:25 AM
124	Nature center	11/13/2020 3:37 AM
125	Marion Sansom Park	11/13/2020 1:20 AM
126	Ft W Nature Center	11/12/2020 10:39 PM
127	Sansom park area	11/12/2020 9:35 PM
128	Trinity River trails	11/12/2020 9:29 PM
129	Woodland areas such as the city park	11/12/2020 9:18 PM
130	West Fort Worth - conserve grasslands and save from development	11/12/2020 8:58 PM
131	Marion Sansom Park	11/12/2020 8:55 PM
132	Tandy	11/12/2020 8:45 PM
133	Trinity Trails	11/12/2020 8:39 PM
134	River Bend Nature Area	11/12/2020 8:36 PM
135	Eagle Mountain Lake	11/12/2020 8:36 PM
136	Trinity Trails	11/12/2020 8:35 PM
137	SW Fort Worth	11/12/2020 8:32 PM
138	Eagle Mountain Lake Trails	11/12/2020 8:29 PM
139	Fort Worth Nature Center	11/12/2020 8:17 PM
140	The entire trinity trail system	11/12/2020 8:16 PM
141	Large prairie grassland with Native Prairie an original form or re-established, representing the original Great Plains upon which we live.	11/12/2020 7:57 PM
142	Any still-open spaces within FW city limits	11/12/2020 7:55 PM
143	Samson Park	11/12/2020 7:51 PM
144	Eagle mountain park	11/12/2020 7:51 PM
145	Airfield Falls Trailhead	11/12/2020 7:49 PM
146	Botanical gardens	11/12/2020 7:49 PM
147	Nature Center	11/12/2020 7:46 PM
148	Trinity River	11/12/2020 7:44 PM
149	Tandy Hills	11/12/2020 7:43 PM
150	Limit dogs to certain places	11/12/2020 7:43 PM

151	Trinity Park area	11/12/2020 7:42 PM
152	Trinity Trails	11/12/2020 7:41 PM
153	Patches of prairie in west/southwest Fort Worth	11/12/2020 7:41 PM
154	Water falls at Carswell	11/12/2020 7:41 PM
155	FW Nature Center	11/12/2020 7:40 PM
156	Sansom Park	11/12/2020 7:38 PM
157	Eagle mountain lake	11/12/2020 7:37 PM
158	Chisholm Trail Park	11/12/2020 7:36 PM
159	Bottomlands east of 820	11/12/2020 7:33 PM
160	Marion Samson	11/12/2020 7:32 PM
161	Lake Arlington area	11/12/2020 7:30 PM
162	BRIT and Botanical Gardens of Fort Worth	11/12/2020 7:29 PM
163	Lake worth trails	11/12/2020 7:28 PM
164	Downtown / Trinity River	11/12/2020 7:28 PM
165	Botanic gardens	11/12/2020 7:25 PM
166	Trinity Trails	11/12/2020 7:23 PM
167	Trinity River Area	11/12/2020 7:22 PM
168	Trinity Trails	11/12/2020 7:21 PM
169	Fw nature center & adjacent areas	11/12/2020 7:20 PM
170	Area around Fort Worth Nature Center	11/12/2020 7:20 PM
171	Plantings that provide habitat for pollinators	11/12/2020 7:19 PM
172	South Fort Worth prairies	11/12/2020 7:18 PM
173	The Trinity River	11/12/2020 7:15 PM
174	Eagle Mountain Lake Park	11/12/2020 7:15 PM
175	Trinity river	11/12/2020 7:15 PM
176	Oakmont park	11/12/2020 7:12 PM
177	Trinity Trail	11/12/2020 7:11 PM
178	Biking/walking trails	11/12/2020 7:10 PM
179	Lake Worth park areas around lake shore	11/12/2020 7:10 PM
180	Benbrook lake	11/12/2020 7:09 PM
181	Forest park river areas	11/12/2020 7:09 PM
182	Eagle mountain park	11/12/2020 7:08 PM
183	Trinity River bottomlands	11/12/2020 7:07 PM
184	Trinity River watershed	11/12/2020 10:17 AM
185	Prairies Near Walsh Ranch	11/12/2020 9:56 AM
186	Fort Worth Nature Reserve	11/8/2020 8:45 AM
187	Trinity river	11/4/2020 2:12 PM

4.00		11/1/0000 10 10 10
189	Trinity River	11/4/2020 12:10 AM
190	Lake Como below the dam	11/3/2020 4:14 PM
191	Quanah Parker Park	11/2/2020 1:54 PM
192	Gateway Park	11/2/2020 10:45 AM
193	Gateway Park	11/2/2020 7:50 AM
194	Sansom Park	11/2/2020 6:49 AM
195	Public golf courses	11/1/2020 4:40 PM
196	Sycamore Creek	11/1/2020 4:01 PM
197	Sycamore Creek	11/1/2020 4:01 PM
198	Less building around trinity river at clearfork	11/1/2020 8:09 AM
199	Fort Worth recreational preserve	10/31/2020 9:32 PM
200	Trinity Park	10/31/2020 9:07 PM
201	a method of interconnecting parks and nature spaces	10/31/2020 4:49 PM
202	Nature reserve	10/30/2020 10:08 PM
203	Heritage Park	10/30/2020 12:20 PM
204	native prairies	10/30/2020 12:03 PM
205	Walsh Ranch area native prairie	10/29/2020 8:50 PM
206	Downtown and dense urban areas to provide green space	10/29/2020 5:15 PM
207	river banks	10/29/2020 1:01 PM
208	green space in 7th street area	10/29/2020 12:48 PM
209	Tandy Hills/Broadcast hill	10/29/2020 11:54 AM
210	Remaining acreage west of Tandy Hills, east of Ben St.	10/29/2020 11:51 AM
211	West Lake Arlington	10/29/2020 8:05 AM
212	Trinity river	10/28/2020 8:36 PM
213	Little Fossil Park	10/28/2020 8:23 PM
214	Natural stretches of creeks and waterways	10/28/2020 8:10 PM
215	Numerous green corridors that are threatened	10/28/2020 7:55 PM
216	Trinity River is such a beautiful part of what makes fort worth the city it is. Kayaking there with my friends is one of my favorite memories in college.	10/28/2020 7:20 PM
217	Broadcast Hill & Tandy	10/28/2020 3:13 PM
218	West Fork of the Trinity River	10/28/2020 2:30 PM
219	Eastern Hills area still has some endangered trees	10/28/2020 2:23 PM
220	Prairie areas	10/28/2020 2:18 PM
221	Marshes	10/28/2020 2:18 PM
222	Parks protected and added	10/28/2020 1:52 PM
223	Mosque Lake	10/28/2020 1:17 PM
224	Putting trails in Lake Como greenbelt	10/28/2020 1:07 PM
225	any prairie lands	10/28/2020 1:01 PM
226	Open land - utilize parts of city already urbanized before planning on untouched land	10/28/2020 12:49 PM

227Indep Hils Natural Area10/28/2020 11:24 AM228Clear Fork Thinly River10/28/2020 10:56 AM229Fails Area at Bomber Fails'10/28/2020 10:56 AM231R for10/28/2020 10:26 AM231R fork10/28/2020 10:26 AM232Broadcast/Tardy Hill area10/28/2020 10:36 AM233Nothwest community park10/28/2020 10:36 AM234Mostype park10/28/2020 10:36 AM235Any densely wooded or forested areas. If any.10/28/2020 8:27 AM236Any densely wooded or forested areas. If any.10/28/2020 3:28 AM237May's creek area10/28/2020 7:39 AM238Romainder of undovoloped territory around 1900 Ben St (not to Tandy Hills)10/28/2020 7:29 AM239Romainder of undovoloped territory around 1900 Ben St (not to Tandy Hills)10/28/2020 7:29 AM240Romainder of undovoloped territory around 1900 Ben St (not to Tandy Hills)10/28/2020 7:29 AM241All Parks10/28/2020 7:29 AM242Store of Lake Arlington10/28/2020 7:29 AM243Brene is property in far north twoth Westport and old Denton just past Elizabethrows fold10/28/2020 7:20 AM244Some Grassland west of the loop10/28/2020 12:52 PM245Fib dentarial Gardees/Trinity Park10/27/2020 12:52 PM246Alor rivers10/27/2020 12:52 PM247Alor givers10/27/2020 12:52 PM248Native praine10/27/2020 12:52 PM249Sig Montan area-Fort Wofth,TX10/27/2020 12:52 PM<			
229 Trails Area at "bomber Fails" 10/28/2020 10:56 AM 230 NE ftw 10/28/2020 10:28 AM 231 Northwest community park 10/28/2020 10:08 AM 232 Broadcast/Tandy Hill area 10/28/2020 10:08 AM 233 Need more hiking trails in FW 10/28/2020 9:27 AM 234 Mosque park 10/28/2020 8:27 AM 235 Any densely wooded or forested areas. If any. 10/28/2020 8:27 AM 236 Natural retures (unique water features, unique geological features etc.) 10/28/2020 7:58 AM 237 Mary's creek area 10/28/2020 7:59 AM 238 White's Estitiement beyond 820 10/28/2020 7:20 AM 240 Remainder of undevolped terntory around 1900 Ben St (next to Tandy Hills) 10/28/2020 7:32 AM 241 All Parks 10/28/2020 7:32 AM 242 West Shore of Lake Arlington 10/28/2020 7:32 AM 243 There is proper in far north fit worth Westport and old Denton just past Elizabethtown'S Odd 10/28/2020 7:32 AM 244 Some Grassland west of the loop 10/28/2020 3:35 FM 10/27/2020 3:35 FM 247 Along rivers 1	227	Tandy Hills Natural Area	10/28/2020 11:33 AM
230 NE ftw 10/28/2020 10:28 AM 231 Northwest community park 10/28/2020 10:03 AM 232 Broadcast/Tandy Hill area 10/28/2020 10:03 AM 233 Need more hiking trails in FW 10/28/2020 10:03 AM 234 Mosque park 10/28/2020 8:27 AM 235 Any densely woolde of forested areas. If any. 10/28/2020 8:27 AM 236 Natural features (unique water features, unique geological features etc.) 10/28/2020 7:58 AM 237 Mary's creek area 10/28/2020 7:51 AM 238 White Settlement beyond 820 10/28/2020 7:32 AM 240 Ranch land at 120 and Winscritt with undon 1900 Ben St (next to Tandy Hills) 10/28/2020 7:32 AM 241 All Parks 10/28/2020 7:32 AM 242 West Shore of Lake Arlington 10/28/2020 7:02 AM 243 There is property in far north fit worth Westport and old Denton just past Elizabethown's Old 10/28/2020 6:04 AM 244 Some Grassland west of the loop 10/28/2020 6:02 AM 245 FW Botanical Gardens/Trinity Park 10/28/2020 6:12 AM 246 TRINITY PARK 10/27/2020 12:12 AM </td <td>228</td> <td>Clear Fork Trinity River</td> <td>10/28/2020 11:24 AM</td>	228	Clear Fork Trinity River	10/28/2020 11:24 AM
Northwest community park Distribution 231 Northwest community park Distribution 232 Broadcast/Tandy Hill area Distribution 233 Need more hiking trails in FW Distribution 234 Mosque park Distribution 235 Any densely wooded or forested areas. If any. Distribution 236 Natural factures (unique water features, unique geological features etc.) Distribution 236 May Screek area Distribution Distribution 237 Mays creek area Distribution Distribution 238 Remainder of undeveloped territory around 1900 Ben St (next to Tandy Hills) Distribution Distribution 240 Ranch land at 120 and Winscort exit Distribution Distribution Distribution 241 All Parks Distribution Distribution Distribution Distribution 242 West Shore of Lak Arlington Distribution Distribution Distribution Distribution 243 Fw Botancia Gardens/Trinity Park Distribution Distribution Distribution Di	229	Trails Area at 'Bomber Falls'	10/28/2020 10:56 AM
Partial Broadcast/Tandy Hill area 10/28/2020 10:03 AM 233 Need more hiking trails in FW 10/28/2020 9:44 AM 234 Mosque park 10/28/2020 8:27 AM 235 Any densely wooded or forested areas. If any. 10/28/2020 8:27 AM 236 Natural features (unique vater features, unique geological features etc.) 10/28/2020 7:58 AM 237 Mary's creek area 10/28/2020 7:53 AM 238 White Settlement beyond 820 10/28/2020 7:29 AM 240 Ranch land at 120 and Winscott exit 10/28/2020 7:31 AM 241 All Parks 10/28/2020 7:32 AM 242 West Shore of Lake Arlington 10/28/2020 7:30 AM 243 Ranch land at 120 and Winscott exit 10/28/2020 7:31 AM 244 West Shore of Lake Arlington 10/28/2020 6:06 AM 243 There is property in far north tworth Westport and old Denton just past Elizabethtown's Old 10/28/2020 8:27 AM 244 Some Grassland west of the loop 10/28/2020 10:24 AM 245 FW Botanical Cardens/Trinity Park 10/27/2020 12:52 PM 246 TRINITY PARK 10/27/2020 12:52 PM	230	NE ftw	10/28/2020 10:28 AM
Need more hiking trails in FW 10/28/2020 9:44 AM 234 Mosque park 10/28/2020 8:27 AM 235 Any densely wooded or forested areas. If any. 10/28/2020 8:27 AM 236 Natural features (unique water features, unique geological features etc.) 10/28/2020 7:38 AM 237 Mary's creek area 10/28/2020 7:38 AM 238 White Settlement beyond 820 10/28/2020 7:32 AM 239 Reanch land at 120 and Winscott exit 10/28/2020 7:32 AM 240 Ranch land at 120 and Winscott exit 10/28/2020 7:32 AM 241 All Parks 10/28/2020 7:32 AM 242 West Shore of Lake Arlington 10/28/2020 7:32 AM 242 West Shore of Lake Arlington 10/28/2020 7:32 AM 244 Some Grassland west of the loop 10/28/2020 6:04 AM 245 FW Botanical Gardens/Trinity Park 10/28/2020 1:12 AM 246 TRINITY PARK 10/28/2020 1:22 PM 247 Along rivers 10/28/2020 1:22 PM 248 Native prairie 10/28/2020 1:22 PM 249 Eagle Mountain area-Fort Worth,TX 10/28/2020 1:32 PM	231	Northwest community park	10/28/2020 10:09 AM
Ave Mosque park 10/28/2020 8:27 AM 235 Any densely wooded or forested areas. If any. 10/28/2020 8:27 AM 236 Natural features (unique water features, unique geological features etc.) 10/28/2020 7:58 AM 237 Mary's creek area 10/28/2020 7:51 AM 238 White Settlement beyond 820 10/28/2020 7:32 AM 239 Remainder of undeveloped territory around 1900 Ben St (next to Tandy Hills) 10/28/2020 7:32 AM 240 Ranch land at 120 and Winscott exit 10/28/2020 7:32 AM 241 All Parks 10/28/2020 7:32 AM 242 West Shore of Lake Arlington 10/28/2020 7:30 AM 243 There is property in far north ft worth Westport and old Denton just past Elizabethtown's Old 10/28/2020 6:04 AM 244 Some Grassland west of the loop 10/28/2020 6:04 AM 245 FW Botanical Gardens/Trinity Park 10/28/2020 1:12 AM 246 TRINITY PARK 10/28/2020 1:2:52 PM 247 Along rivers 10/27/2020 1:2:44 PM 248 Native prairie 10/26/2020 7:24 AM 249 Eagle Mountain area-Ford Worth,TX 10/26/2020 7:24 PM <td>232</td> <td>Broadcast/Tandy Hill area</td> <td>10/28/2020 10:03 AM</td>	232	Broadcast/Tandy Hill area	10/28/2020 10:03 AM
235Any densely wooded or forested areas. If any.10/28/2020 8:27 AM236Natural features (unique water features, unique geological features etc.)10/28/2020 8:26 AM237Mary's creek area10/28/2020 7:58 AM238White Settlement beyond 82010/28/2020 7:32 AM239Remainder of undeveloped territory around 1900 Ben St (next to Tandy Hills)10/28/2020 7:32 AM240Ranch land at 120 and Winscott exit10/28/2020 7:29 AM241All Parks10/28/2020 7:29 AM242West Shore of Lake Arlington10/28/2020 6:20 AM243There is propery in far north tworth Westport and old Denton just past Elizabethtown's Old10/28/2020 6:06 AM244Some Grassland west of the loop10/28/2020 6:06 AM245FW Botanical Gardens/Trinity Park10/28/2020 6:04 AM246TRINITY PARK10/28/2020 6:04 AM247Along rivers10/28/2020 6:04 AM248Some Grassland west of the loop10/28/2020 6:04 AM249Eagle Mourtail area-Fort Worth,TX10/27/2020 16:24 AM240Bagle Mourtain area-Fort Worth,TX10/27/2020 12:52 PM251Nature prairie10/26/2020 12:42 PM252Natural habitats, trails10/26/2020 13:12 AM253Areas around Eagle Mourtain Lake10/26/2020 11:12 AM254Surrounding city lakes10/26/2020 11:12 AM255Thing yrak10/26/2020 12:24 PM256The grove in the Fort Worth Botanic Garden10/26/2020 0:05 AM257The Closed Fort Worth Botanic	233	Need more hiking trails in FW	10/28/2020 9:44 AM
Natural features (unique water features, unique geological features etc.) 10/28/2020 8:26 AM 237 Mary's creek area 10/28/2020 7:58 AM 238 White Settlement beyond 820 10/28/2020 7:32 AM 239 Remainder of undeveloped territory around 1900 Ben St (next to Tandy Hills) 10/28/2020 7:32 AM 240 Ranch land at 120 and Winscott exit 10/28/2020 7:32 AM 241 All Parks 10/28/2020 7:32 AM 242 West Shore of Lake Arfington 10/28/2020 7:30 AM 243 Crenetery with beautiful urban forest near a tork of Trinity River. 10/28/2020 6:04 AM 244 Some Grassland west of the loop 10/28/2020 6:04 AM 245 FW Botanical Gardens/Trinity Park 10/28/2020 6:04 AM 246 TRINITY PARK 10/27/2020 3:55 PM 247 Along rivers 10/27/2020 12:52 PM 248 Native prairie 10/27/2020 12:42 PM 249 Eagle Mountain area-Fort Worth,TX 10/27/2020 12:52 PM 249 The nature center and refuge 10/26/2020 12:42 PM 251 Remaining West Branch Trinity River floodplain between Loop 820 and SH 360 10/26/2020 13:12 AM <td>234</td> <td>Mosque park</td> <td>10/28/2020 8:27 AM</td>	234	Mosque park	10/28/2020 8:27 AM
237 Mary's creek area 10/28/2020 7:58 AM 238 White Settlement beyond 820 10/28/2020 7:51 AM 239 Remainder of undeveloped territory around 1900 Ben St (next to Tandy Hills) 10/28/2020 7:32 AM 240 Ranch land at 120 and Winscott exit 10/28/2020 7:29 AM 241 All Parks 10/28/2020 7:20 AM 242 West Shore of Lake Arlington 10/28/2020 6:20 AM 243 There is properly in far north ft worth Westport and old Denton just past Elizabethtown's Old 10/28/2020 6:06 AM 244 Some Grassland west of the loop 10/28/2020 6:04 AM 245 FW Botanical Gardens/Trinity Park 10/28/2020 6:04 AM 246 TRINITY PARK 10/27/202 0:12:52 PM 247 Along rivers 10/27/202 0:12:54 PM 248 Native prairie 10/27/202 0:12:44 PM 249 Eagle Mountain area-Fort Worth,TX 10/27/202 0:12:42 PM 250 The nature center and refuge 10/26/202 0:31 PM 251 Remaining West Branch Trinity River floodplain between Loop 820 and SH 360 10/26/202 0:32 AM 252 Natural habitats, trails 10/26/202 0:33 AM	235	Any densely wooded or forested areas. If any.	10/28/2020 8:27 AM
238White Settlement beyond 82010/28/2020 7:51 AM239Remainder of undeveloped territory around 1900 Ben St (next to Tandy Hills)10/28/2020 7:32 AM240Ranch land at 120 and Winscott exit10/28/2020 7:29 AM241All Parks10/28/2020 7:10 AM242West Shore of Lake Arlington10/28/2020 6:20 AM243There is properly in far north ft worth Westport and old Denton just past Elizabethtown's Old10/28/2020 6:06 AM244Some Grassland west of the loop10/28/2020 6:04 AM245FW Botanical Gardens/Trinity Park10/28/2020 6:04 AM246TRINITY PARK10/27/202 0:35 FM247Along rivers10/27/202 0:35 FM248Native prairie10/27/202 0:22 APM249Eagle Mountain area-Fort Worth,TX10/27/202 0:32 FM250The nature center and refuge10/28/2020 7:24 PM251Remaining West Branch Trinity River floodplain between Loop 820 and SH 36010/28/2020 7:24 FM252Natural habitats, trails10/28/2020 7:24 FM253Areas around Eagle Mountain Lake10/28/2020 7:24 FM254Surrounding city lakes10/28/2020 7:24 FM255Trinity Park10/28/2020 7:34 FM256The grove in the Fort Worth Botanic Garden10/28/2020 7:34 FM257The Closed Fort Worth Country Club Golf Course (Lake Country Estates)10/28/2020 7:34 FM258Trinity Trails/River10/28/2020 7:34 FM259Undeveloped areas around Lake Worth10/28/2020 7:34 FM259Undevel	236	Natural features (unique water features, unique geological features etc.)	10/28/2020 8:26 AM
239 Remainder of undeveloped territory around 1900 Ben St (next to Tandy Hills) 10/28/2020 7:32 AM 240 Ranch land at 120 and Winscott exit 10/28/2020 7:29 AM 241 All Parks 10/28/2020 7:10 AM 242 West Shore of Lake Arlington 10/28/2020 6:20 AM 243 There is properly in far north ft worth Westport and old Denton just past Elizabethtown's Old cemetery with beautiful urban forest near a fork of Trinity River. 10/28/2020 6:04 AM 244 Some Grassland west of the loop 10/28/2020 5:41 AM 245 FW Botanical Gardens/Trinity Park 10/27/2020 3:55 PM 246 TRINITY PARK 10/27/2020 12:52 PM 247 Along rivers 10/27/2020 12:52 PM 248 Native prairie 10/27/2020 12:42 PM 249 Eagle Mountain area-Fort Worth,TX 10/27/2020 12:42 PM 250 The nature center and refuge 10/26/2020 7:24 PM 251 Remaining West Branch Trinity River floodplain between Loop 820 and SH 360 10/26/2020 3:05 PM 252 Natural habitats, trails 10/26/2020 1:12 AM 254 Surrounding city lakes 10/26/2020 1:12 AM 255 <t< td=""><td>237</td><td>Mary's creek area</td><td>10/28/2020 7:58 AM</td></t<>	237	Mary's creek area	10/28/2020 7:58 AM
240Ranch land at 120 and Winscott exit10/28/2020 7:29 AM241All Parks10/28/2020 7:10 AM242West Shore of Lake Arlington10/28/2020 6:20 AM243There is property in far north f worth Westport and old Denton just past Elizabethtown's Old cemetery with beautiful urban forest near a fork of Trinity River.10/28/2020 6:06 AM244Some Grassland west of the loop10/28/2020 6:04 AM245FW Botanical Gardens/Trinity Park10/28/2020 5:41 AM246TRINITY PARK10/27/2020 3:55 PM247Along rivers10/27/2020 12:52 PM248Native prairie10/27/2020 12:52 PM249Eagle Mountain area-Fort Worth, TX10/27/2020 12:44 PM250The nature center and refuge10/26/2020 7:24 PM251Remaining West Branch Trinity River floodplain between Loop 820 and SH 36010/26/2020 3:15 PM253Areas around Eagle Mountain Lake10/26/2020 3:05 PM254Surrounding city lakes10/26/2020 1:12 AM255Trinity Park10/26/2020 7:20 AM256The grove in the Fort Worth Botaric Garden10/24/2020 7:20 AM257The Closed Fort Worth Country Club Golf Course (Lake Country Estates)10/24/2020 7:20 AM258Trinity Trails/River10/23/2020 5:31 PM259Undeveloped areas around Lake Worth10/23/2020 5:42 PM250The closed Fort Worth Country Club Golf Course (Lake Country Estates)10/24/2020 7:50 AM259Undeveloped areas around Lake Worth10/23/2020 5:31 PM250Trinity T	238	White Settlement beyond 820	10/28/2020 7:51 AM
241All Parks10/28/2020 7:10 AM242West Shore of Lake Arlington10/28/2020 6:20 AM243There is property in far north t worth Westport and old Denton just past Elizabethtown's Old cemetery with beautiful urban forest near a fork of Trinity River.10/28/2020 6:06 AM244Some Grassland west of the loop10/28/2020 5:04 AM245FW Botanical Gardens/Trinity Park10/28/2020 5:41 AM246TRINITY PARK10/27/2020 3:55 PM247Along rivers10/27/2020 12:52 PM248Native prairie10/27/2020 12:42 PM249Eagle Mountain area-Fort Worth,TX10/27/2020 12:42 PM250The nature center and refuge10/26/2020 7:24 PM251Remaining West Branch Trinity River floodplain between Loop 820 and SH 36010/26/2020 3:55 PM253Areas around Eagle Mountain Lake10/26/2020 3:05 PM254Surrounding city lakes10/25/2020 9:09 AM255Trinity Park10/25/2020 9:09 AM256Trinity Park10/25/2020 9:09 AM257The grove in the Fort Worth Botanic Garden10/26/2020 3:12 PM258Trinity Trails/River10/23/2020 7:24 PM259Undeveloped areas around Lake Worth10/23/2020 7:54 PM250Trinity Trails/River10/23/2020 5:54 PM251Trinity Trails/River10/23/2020 5:54 PM252Trinity Trails/River10/23/2020 5:54 PM253Trinity Trails/River10/23/2020 5:54 PM254Trinity Trails/River10/23/2020 5:54 PM255<	239	Remainder of undeveloped territory around 1900 Ben St (next to Tandy Hills)	10/28/2020 7:32 AM
242West Shore of Lake Arlington10/28/2020 6:20 AM243There is properly in far north It worth Westport and old Denton just past Elizabethtown's Old cemetery with beautiful urban forest near a fork of Trinity River.10/28/2020 6:04 AM244Some Grassland west of the loop10/28/2020 5:41 AM245FW Botanical Gardens/Trinity Park10/28/2020 5:41 AM246TRINITY PARK10/27/2020 3:55 PM247Along rivers10/27/2020 12:52 PM248Native prairie10/27/2020 12:44 PM249Eagle Mountain area-Fort Worth,TX10/27/2020 12:44 PM250The nature center and refuge10/26/2020 7:24 PM251Remaining West Branch Trinity River floodplain between Loop 820 and SH 36010/26/2020 3:5 PM253Areas around Eagle Mountain Lake10/26/2020 11:12 AM254Surrounding city lakes10/25/2020 9:09 AM255Trinity Park10/25/2020 9:09 AM256Trinity Park10/22/2020 7:20 PM257The cosed Fort Worth Botanic Garden10/24/2020 7:20 AM258Trinity Trails/River10/23/2020 7:20 AM259Undeveloped areas around Lake Worth10/23/2020 7:34 PM250Previous Lake Country Back 97617910/23/2020 5:31 PM261Trinity Trails10/23/2020 5:35 PM262Trinity river10/23/2020 5:35 PM263West FW10/23/2020 5:35 PM264Trinity river10/23/2020 5:35 PM	240	Ranch land at I20 and Winscott exit	10/28/2020 7:29 AM
243There is property in far north ft worth Westport and old Denton just past Elizabethtown's Old cemetery with beautiful urban forest near a fork of Trinity River.10/28/2020 6:06 AM244Some Grassland west of the loop10/28/2020 6:04 AM245FW Botanical Gardens/Trinity Park10/28/2020 5:41 AM246TRINITY PARK10/27/2020 3:55 PM247Along rivers10/27/2020 12:52 PM248Native prairie10/27/2020 12:44 PM249Eagle Mountain area-Fort Worth,TX10/27/2020 12:44 PM250The nature center and refuge10/26/2020 7:24 PM251Remaining West Branch Trinity River floodplain between Loop 820 and SH 36010/26/2020 3:05 PM253Areas around Eagle Mountain Lake10/26/2020 3:05 PM254Surrounding city lakes10/26/2020 3:05 PM255Trinity Park10/25/2020 9:09 AM256The grove in the Fort Worth Botanic Garden10/22/2020 3:02 PM257The Closed Fort Worth Country Club Golf Course (Lake Country Estates)10/24/2020 7:20 AM258Trinity Trails/River10/22/2020 7:20 AM259Undeveloped areas around Lake Worth10/23/2020 5:31 PM260Previous Lake Country Back 9 7617910/23/2020 5:32 PM261Trinity Trails10/23/2020 5:32 PM262Trinity Trails10/23/2020 5:33 PM263West FW10/23/2020 5:33 PM	241	All Parks	10/28/2020 7:10 AM
cemetery with beautiful urban forest near a fork of Trinity River.244Some Grassland west of the loop10/28/2020 6:04 AM245FW Botanical Gardens/Trinity Park10/28/2020 5:41 AM246TRINITY PARK10/27/2020 3:55 PM247Along rivers10/27/2020 12:52 PM248Native prairie10/27/2020 12:44 PM249Eagle Mountain area-Fort Worth,TX10/27/2020 8:12 AM250The nature center and refuge10/26/2020 7:24 PM251Remaining West Branch Trinity River floodplain between Loop 820 and SH 36010/26/2020 3:35 PM252Natural habitats, trails10/26/2020 3:05 PM253Areas around Eagle Mountain Lake10/26/2020 11:12 AM254Surrounding city lakes10/26/2020 3:05 PM255Trinity Park10/25/2020 8:29 AM256The grove in the Fort Worth Botanic Garden10/26/2020 7:20 AM257The Closed Fort Worth Country Club Golf Course (Lake Country Estates)10/23/2020 7:54 PM258Trinity Trails/River10/23/2020 7:54 PM259Undeveloped areas around Lake Worth10/23/2020 7:54 PM261Trinity Trails/River10/23/2020 7:54 PM262Trinity Trails10/23/2020 7:54 PM263Trinity Trails/River10/23/2020 7:54 PM264Trinity Trails/River10/23/2020 7:54 PM265Trinity Trails/River10/23/2020 7:54 PM266Trinity Trails/River10/23/2020 7:54 PM267Trinity Trails/River10/23/2020 7:54 PM268 </td <td>242</td> <td>West Shore of Lake Arlington</td> <td>10/28/2020 6:20 AM</td>	242	West Shore of Lake Arlington	10/28/2020 6:20 AM
245FW Botanical Gardens/Trinity Park10/28/2020 5:41 AM246TRINITY PARK10/27/2020 3:55 PM247Along rivers10/27/2020 12:52 PM248Native prairie10/27/2020 12:44 PM249Eagle Mountain area-Fort Worth,TX10/27/2020 8:12 AM250The nature center and refuge10/26/2020 7:24 PM251Remaining West Branch Trinity River floodplain between Loop 820 and SH 36010/26/2020 3:55 PM252Natural habitats, trails10/26/2020 3:05 PM253Areas around Eagle Mountain Lake10/26/2020 3:05 PM254Surrounding city lakes10/26/2020 9:09 AM255Trinity Park10/26/2020 9:09 AM256The fort Worth Botanic Garden10/26/2020 9:29 AM257The Closed Fort Worth Country Club Golf Course (Lake Country Estates)10/24/2020 6:33 AM258Trinity Trails/River10/23/2020 7:24 PM259Undeveloped areas around Lake Worth10/23/2020 7:54 PM260Previous Lake Country Back 9 7617910/23/2020 5:42 PM261Trinity Trails10/23/2020 5:42 PM262Trinity river10/23/2020 5:33 PM263West FW10/23/2020 1:35 PM	243		10/28/2020 6:06 AM
246TRINITY PARK10/27/2020 3:55 PM247Along rivers10/27/2020 12:52 PM248Native prairie10/27/2020 12:44 PM249Eagle Mountain area-Fort Worth,TX10/27/2020 8:12 AM250The nature center and refuge10/26/2020 7:24 PM251Remaining West Branch Trinity River floodplain between Loop 820 and SH 36010/26/2020 3:35 PM252Natural habitats, trails10/26/2020 3:05 PM253Areas around Eagle Mountain Lake10/26/2020 3:05 PM254Surrounding city lakes10/25/2020 9:09 AM255Trinity Park10/25/2020 8:29 AM256The grove in the Fort Worth Botanic Garden10/24/2020 7:20 AM257The Closed Fort Worth Country Club Golf Course (Lake Country Estates)10/24/2020 7:24 PM258Trinity Trails/River10/23/2020 7:24 PM259Undeveloped areas around Lake Worth10/23/2020 7:20 AM259Previous Lake Country Back 9 7617910/23/2020 7:24 PM261Trinity Trails10/23/2020 5:42 PM262Trinity Trails10/23/2020 3:53 PM263West FW10/23/2020 1:35 PM	244	Some Grassland west of the loop	10/28/2020 6:04 AM
247Along rivers10/27/2020 12:52 PM248Native prairie10/27/2020 12:44 PM249Eagle Mountain area-Fort Worth,TX10/27/2020 8:12 AM250The nature center and refuge10/26/2020 7:24 PM251Remaining West Branch Trinity River floodplain between Loop 820 and SH 36010/26/2020 5:31 PM252Natural habitats, trails10/26/2020 3:05 PM253Areas around Eagle Mountain Lake10/26/2020 9:09 AM254Surrounding city lakes10/25/2020 9:09 AM255Trinity Park10/22/2020 7:20 AM256The closed Fort Worth Botanic Garden10/24/2020 7:20 AM257The Closed Fort Worth Country Club Golf Course (Lake Country Estates)10/23/2020 7:34 PM258Trinity Trails/River10/23/2020 7:20 AM259Undeveloped areas around Lake Worth10/23/2020 7:20 AM259Previous Lake Country Back 9 7617910/23/2020 5:32 PM261Trinity Trails10/23/2020 3:53 PM262Trinity river10/23/2020 3:53 PM263West FW10/23/2020 1:35 PM	245	FW Botanical Gardens/Trinity Park	10/28/2020 5:41 AM
248Native prairie10/27/2020 12:44 PM249Eagle Mountain area-Fort Worth,TX10/27/2020 8:12 AM250The nature center and refuge10/26/2020 7:24 PM251Remaining West Branch Trinity River floodplain between Loop 820 and SH 36010/26/2020 5:31 PM252Natural habitats, trails10/26/2020 3:05 PM253Areas around Eagle Mountain Lake10/26/2020 11:12 AM254Surrounding city lakes10/26/2020 9:09 AM255Trinity Park10/25/2020 8:29 AM256The grove in the Fort Worth Botanic Garden10/24/2020 7:20 AM257The Closed Fort Worth Country Club Golf Course (Lake Country Estates)10/24/2020 6:33 AM258Trinity Trails/River10/23/2020 7:54 PM259Undeveloped areas around Lake Worth10/23/2020 6:48 PM260Previous Lake Country Back 9 7617910/23/2020 5:32 PM261Trinity Trails10/23/2020 5:32 PM262Trinity river10/23/2020 1:35 PM263West FW10/23/2020 1:35 PM	246	TRINITY PARK	10/27/2020 3:55 PM
249Eagle Mountain area-Fort Worth,TX10/27/2020 8:12 AM250The nature center and refuge10/26/2020 7:24 PM251Remaining West Branch Trinity River floodplain between Loop 820 and SH 36010/26/2020 5:31 PM252Natural habitats, trails10/26/2020 3:05 PM253Areas around Eagle Mountain Lake10/26/2020 11:12 AM254Surrounding city lakes10/25/2020 9:09 AM255Trinity Park10/25/2020 8:29 AM256The grove in the Fort Worth Botanic Garden10/24/2020 7:20 AM257The Closed Fort Worth Country Club Golf Course (Lake Country Estates)10/23/2020 7:54 PM258Trinity Trails/River10/23/2020 7:54 PM259Undeveloped areas around Lake Worth10/23/2020 5:42 PM261Trinity Trails10/23/2020 5:42 PM262Trinity Trails10/23/2020 1:35 PM263West FW10/23/2020 1:35 PM	247	Along rivers	10/27/2020 12:52 PM
250The nature center and refuge10/26/2020 7:24 PM251Remaining West Branch Trinity River floodplain between Loop 820 and SH 36010/26/2020 5:31 PM252Natural habitats, trails10/26/2020 3:05 PM253Areas around Eagle Mountain Lake10/26/2020 11:12 AM254Surrounding city lakes10/25/2020 9:09 AM255Trinity Park10/25/2020 8:29 AM256The grove in the Fort Worth Botanic Garden10/24/2020 7:20 AM257The Closed Fort Worth Country Club Golf Course (Lake Country Estates)10/23/2020 6:33 AM258Trinity Trails/River10/23/2020 7:54 PM259Undeveloped areas around Lake Worth10/23/2020 6:48 PM261Trinity Trails10/23/2020 5:42 PM262Trinity Trails10/23/2020 1:35 PM263West FW10/23/2020 1:35 PM	248	Native prairie	10/27/2020 12:44 PM
251Remaining West Branch Trinity River floodplain between Loop 820 and SH 36010/26/2020 5:31 PM252Natural habitats, trails10/26/2020 3:05 PM253Areas around Eagle Mountain Lake10/26/2020 11:12 AM254Surrounding city lakes10/25/2020 9:09 AM255Trinity Park10/25/2020 8:29 AM256The grove in the Fort Worth Botanic Garden10/24/2020 7:20 AM257The Closed Fort Worth Country Club Golf Course (Lake Country Estates)10/23/2020 6:33 AM258Trinity Trails/River10/23/2020 6:48 PM259Undeveloped areas around Lake Worth10/23/2020 5:42 PM261Trinity Trails10/23/2020 5:42 PM262Trinity river10/23/2020 5:42 PM263West FW10/23/2020 1:35 PM	249	Eagle Mountain area-Fort Worth,TX	10/27/2020 8:12 AM
252Natural habitats, trails10/26/2020 3:05 PM253Areas around Eagle Mountain Lake10/26/2020 11:12 AM254Surrounding city lakes10/25/2020 9:09 AM255Trinity Park10/25/2020 8:29 AM256The grove in the Fort Worth Botanic Garden10/24/2020 7:20 AM257The Closed Fort Worth Country Club Golf Course (Lake Country Estates)10/24/2020 6:33 AM258Trinity Trails/River10/23/2020 6:48 PM259Undeveloped areas around Lake Worth10/23/2020 6:48 PM260Previous Lake Country Back 9 7617910/23/2020 5:42 PM261Trinity Trails10/23/2020 1:35 PM262Trinity river10/23/2020 1:35 PM263West FW10/23/2020 9:50 PM	250	The nature center and refuge	10/26/2020 7:24 PM
253Areas around Eagle Mountain Lake10/26/2020 11:12 AM254Surrounding city lakes10/25/2020 9:09 AM255Trinity Park10/25/2020 8:29 AM256The grove in the Fort Worth Botanic Garden10/24/2020 7:20 AM257The Closed Fort Worth Country Club Golf Course (Lake Country Estates)10/24/2020 6:33 AM258Trinity Trails/River10/23/2020 6:48 PM259Undeveloped areas around Lake Worth10/23/2020 6:48 PM260Previous Lake Country Back 9 7617910/23/2020 5:42 PM261Trinity Trails10/23/2020 3:53 PM262Trinity river10/23/2020 1:35 PM263West FW10/22/2020 9:50 PM	251	Remaining West Branch Trinity River floodplain between Loop 820 and SH 360	10/26/2020 5:31 PM
254Surrounding city lakes10/25/2020 9:09 AM255Trinity Park10/25/2020 8:29 AM256The grove in the Fort Worth Botanic Garden10/24/2020 7:20 AM257The Closed Fort Worth Country Club Golf Course (Lake Country Estates)10/24/2020 6:33 AM258Trinity Trails/River10/23/2020 7:54 PM259Undeveloped areas around Lake Worth10/23/2020 6:48 PM260Previous Lake Country Back 9 7617910/23/2020 5:42 PM261Trinity Trails10/23/2020 3:53 PM262Trinity river10/23/2020 1:35 PM263West FW10/22/2020 9:50 PM	252	Natural habitats, trails	10/26/2020 3:05 PM
255Trinity Park10/25/2020 8:29 AM256The grove in the Fort Worth Botanic Garden10/24/2020 7:20 AM257The Closed Fort Worth Country Club Golf Course (Lake Country Estates)10/24/2020 6:33 AM258Trinity Trails/River10/23/2020 7:54 PM259Undeveloped areas around Lake Worth10/23/2020 6:48 PM260Previous Lake Country Back 9 7617910/23/2020 5:42 PM261Trinity Trails10/23/2020 3:53 PM262Trinity river10/23/2020 1:35 PM263West FW10/23/2020 1:35 PM	253	Areas around Eagle Mountain Lake	10/26/2020 11:12 AM
256The grove in the Fort Worth Botanic Garden10/24/2020 7:20 AM257The Closed Fort Worth Country Club Golf Course (Lake Country Estates)10/24/2020 6:33 AM258Trinity Trails/River10/23/2020 7:54 PM259Undeveloped areas around Lake Worth10/23/2020 6:48 PM260Previous Lake Country Back 9 7617910/23/2020 5:42 PM261Trinity Trails10/23/2020 3:53 PM262Trinity river10/23/2020 1:35 PM263West FW10/22/2020 9:50 PM	254	Surrounding city lakes	10/25/2020 9:09 AM
257The Closed Fort Worth Country Club Golf Course (Lake Country Estates)10/24/2020 6:33 AM258Trinity Trails/River10/23/2020 7:54 PM259Undeveloped areas around Lake Worth10/23/2020 6:48 PM260Previous Lake Country Back 9 7617910/23/2020 5:42 PM261Trinity Trails10/23/2020 3:53 PM262Trinity river10/23/2020 1:35 PM263West FW10/23/2020 1:35 PM	255	Trinity Park	10/25/2020 8:29 AM
258 Trinity Trails/River 10/23/2020 7:54 PM 259 Undeveloped areas around Lake Worth 10/23/2020 6:48 PM 260 Previous Lake Country Back 9 76179 10/23/2020 5:42 PM 261 Trinity Trails 10/23/2020 3:53 PM 262 Trinity river 10/23/2020 1:35 PM 263 West FW 10/22/2020 9:50 PM	256	The grove in the Fort Worth Botanic Garden	10/24/2020 7:20 AM
259Undeveloped areas around Lake Worth10/23/2020 6:48 PM260Previous Lake Country Back 9 7617910/23/2020 5:42 PM261Trinity Trails10/23/2020 3:53 PM262Trinity river10/23/2020 1:35 PM263West FW10/22/2020 9:50 PM	257	The Closed Fort Worth Country Club Golf Course (Lake Country Estates)	10/24/2020 6:33 AM
260 Previous Lake Country Back 9 76179 10/23/2020 5:42 PM 261 Trinity Trails 10/23/2020 3:53 PM 262 Trinity river 10/23/2020 1:35 PM 263 West FW 10/22/2020 9:50 PM	258	Trinity Trails/River	10/23/2020 7:54 PM
261 Trinity Trails 10/23/2020 3:53 PM 262 Trinity river 10/23/2020 1:35 PM 263 West FW 10/22/2020 9:50 PM	259	Undeveloped areas around Lake Worth	10/23/2020 6:48 PM
262 Trinity river 10/23/2020 1:35 PM 263 West FW 10/22/2020 9:50 PM	260	Previous Lake Country Back 9 76179	10/23/2020 5:42 PM
263 West FW 10/22/2020 9:50 PM	261	Trinity Trails	10/23/2020 3:53 PM
	262	Trinity river	10/23/2020 1:35 PM
264parks and paths along the Trinity River10/22/2020 6:26 PM	263	West FW	10/22/2020 9:50 PM
	264	parks and paths along the Trinity River	10/22/2020 6:26 PM

265	RiverOaks trails	10/22/2020 5:51 PM
266	Samson Park	10/22/2020 5:33 PM
267	Prairies	10/22/2020 5:01 PM
268	Samson park	10/22/2020 4:56 PM
269	Trinity River	10/22/2020 4:53 PM
270	YES! prairies along the Chisholm Trail Toll Road in Southwest FW.	10/22/2020 4:40 PM
271	Fort Worth Botanical Gardens	10/22/2020 4:13 PM
272	Fort Worth Nature Center	10/22/2020 4:11 PM
273	Around Trinity - more tree groves	10/22/2020 4:11 PM
274	wetlands	10/22/2020 4:00 PM
275	Near Greenbriar Recreation Center	10/22/2020 3:53 PM
276	areas surrounding Eagle Mountain Lake	10/22/2020 3:37 PM
277	Gateway Park South	10/22/2020 3:14 PM
278	The Trinity. Why is it so yucky!	10/22/2020 1:37 PM
279	Green spaces along the Trinity Trails	10/22/2020 12:52 PM
280	Fort Worth Nature Center & Refuge	10/22/2020 11:27 AM
281	Sycamore Creek	10/22/2020 10:20 AM
282	Old WWP sites	10/22/2020 9:38 AM
283	Mosque Point and across the road	10/22/2020 7:36 AM
284	The wooded areas in and around the inner loop of 820.	10/22/2020 5:09 AM
285	The land that is undeveloped around Marine Creek Lake, coyote and deer live there.	10/21/2020 9:05 PM
286	Trinity Trail	10/21/2020 7:43 PM
287	West Fork Trinity river	10/21/2020 7:31 PM
288	Gateway Park	10/21/2020 7:03 PM
289	Tandy Hills Natural Area	10/21/2020 6:23 PM
290	Overton woods and the area to the	10/21/2020 5:36 PM
291	FW Nature Center and Refuge	10/21/2020 5:07 PM
292	Anything along the Trinity River	10/21/2020 4:29 PM
293	Heritaga park\	10/21/2020 3:40 PM
294	Open spaces and city owned lands around the trinity	10/21/2020 2:37 PM
295	Work with Botanical Gardens & FW Library to determine Native Plant Life and Invasive species in current and future parks - Maybe every 2~5 years publish a plant guide book/pamphlet	10/21/2020 2:17 PM
296	Tandy Hills Natural Area	10/21/2020 12:55 PM
297	Trinity Trails and Parks	10/21/2020 12:51 PM
298	Trinity River	10/21/2020 12:13 PM
299	Areas around local lakes:Lake Worth, Eagle Mountain Lake, Trinity River	10/21/2020 11:30 AM
300	Eagle Ranch Subdivision	10/21/2020 11:16 AM
301	Nature Center	10/21/2020 11:14 AM

302	Bonds Ranch - north Fort Worth/Saginaw area	10/21/2020 11:12 AM
303	West Fort Worth past 820W	10/21/2020 10:35 AM
304	Trinity Park	10/21/2020 10:22 AM
305	Native habitats	10/21/2020 9:53 AM
306	Sansom Park	10/21/2020 9:27 AM
307	Fort Worth Nature Center	10/21/2020 9:11 AM
308	Fort Worth Nature Center	10/21/2020 9:07 AM
309	Unused space or abandoned buildings repurposed	10/21/2020 9:06 AM
310	Water ways	10/21/2020 8:42 AM
311	southwest nature preserve	10/21/2020 8:13 AM
312	tallgrass prairies	10/21/2020 8:09 AM
313	Z Boaz disc golf park is an excellent outdoor space.	10/21/2020 7:52 AM
314	Quanah Parker	10/21/2020 7:30 AM
315	Extensive areas around lakes	10/21/2020 7:25 AM
316	Marion Sansom Park/Lake Worth	10/21/2020 7:19 AM
317	fort worth nature center	10/21/2020 5:57 AM
318	Mosque Point Park2	10/21/2020 1:33 AM
319	The remnant Cross Timbers on the east side of Fort Worth.	10/20/2020 2:18 PM
320	Areas around Gateway park	10/20/2020 1:58 PM
321	Any native prairies	10/19/2020 7:44 PM
322	Goat Island - Lake Worth	10/19/2020 6:36 PM
323	Large undeveloped areas in the major Trinity River tributary streams	10/19/2020 3:38 PM
324	Nature Center	10/19/2020 3:05 PM
325	areas around Eagle Mountain Lake	10/19/2020 2:22 PM
326	Fort Worth Nature Center	10/19/2020 2:04 PM
327	Any prairie remnants	10/19/2020 2:01 PM
328	Lake Worth itself, maintain dredging, protect water quality. limit commercial development	10/19/2020 1:58 PM
329	other land surrounding Lake Worth	10/19/2020 1:35 PM
330	Other natural areas around Lake Worth. Continue expanding Trinity Trail access/connections around the Lake and it's multiple other small parks.	10/19/2020 1:34 PM
331	undeveloped areas along Silver Creek Road	10/19/2020 1:27 PM
332	I WISH TANDY MALL WAS STILL AROUND	10/19/2020 11:57 AM
333	Benbrook Lake	10/19/2020 8:21 AM
334	Undeveloped natural prairies	10/18/2020 7:51 PM
335	Overton park trails	10/18/2020 7:50 PM
336	Water	10/18/2020 3:40 PM
337	Forests	10/18/2020 3:14 PM
338	FW Nature Center	10/18/2020 12:34 PM
339	North Z Boaz, let it re-wild	10/18/2020 9:46 AM

340	undeveloped areas around Benbrook Lake	10/18/2020 9:37 AM
341	Nature Center	10/18/2020 9:03 AM
342	Sansom park	10/18/2020 8:26 AM
343	Eagle Mountain lake trail	10/18/2020 8:23 AM
344	Trinity Trails	10/18/2020 8:05 AM
345	Marion Samson	10/18/2020 7:13 AM
346	marine creek	10/17/2020 8:37 PM
347	Expansion of Nature Center along riparian areas	10/17/2020 8:06 PM
348	Undeveloped areas just north of downtown	10/17/2020 6:18 PM
349	Trinity trails	10/17/2020 3:20 PM
350	North Fort Worth	10/17/2020 1:46 PM
351	Walking path area beneath TCC Trinity River campus—keep it natural	10/17/2020 1:23 PM
352	Land between Bryant Irvin and Chisolm Toll Road, North of Bellaire to South of Clearfork	10/17/2020 10:50 AM
353	Tandy Hills	10/17/2020 9:27 AM
354	Nature Center	10/17/2020 8:23 AM
355	Tandy Hills	10/17/2020 4:25 AM
356	Land south of 820 and west of marine creek pkwy	10/16/2020 7:32 PM
357	Gateway Park	10/16/2020 6:03 PM
358	Areas near Gateway Park	10/16/2020 5:40 PM
359	Trinity trails	10/16/2020 3:35 PM
360	Trees in urban parks should have planted understories instead of being mowed to the trunk.	10/16/2020 10:59 AM
361	the area around the lakes (such as Lake Worth)	10/16/2020 8:32 AM
362	Tandy Hills Park	10/16/2020 7:08 AM
363	Tandy Hills	10/16/2020 7:08 AM
364	Inner city green spaces	10/16/2020 7:02 AM
365	Any remaining Eastern Cross Timbers sites	10/16/2020 6:22 AM
366	More areas in East and SE FW	10/16/2020 6:18 AM
367	Continued support for Trinity Trails & Botanical Garden	10/16/2020 6:01 AM
368	Land along the trinity River in Fort Worth	10/15/2020 9:24 PM
369	All parks	10/15/2020 8:03 PM
370	Airplane Falls	10/15/2020 7:36 PM
371	FW Nature Center	10/15/2020 7:18 PM
372	Quanah Parker Park	10/15/2020 6:05 PM
373	Basswood/35 inside loop	10/15/2020 4:21 PM
374	Expand Nature Center	10/15/2020 11:37 AM
375	Trinity River - clean the water - make is safe for fish and wildlife and for fishing and bird watching	10/15/2020 10:21 AM
376	Botanic Garden	10/15/2020 10:21 AM

377	Public spaces along Trinity River	10/15/2020 9:51 AM
378	Property northwest of Tandy Hills	10/15/2020 9:12 AM
379	Trinity River Floodway	10/15/2020 7:57 AM
380	majority low-income and minority areas	10/15/2020 7:50 AM
381	Tandy Hills	10/15/2020 7:32 AM
382	Tandy Hills	10/15/2020 6:19 AM
383	Trinity river corridor near Dfw airport all the way south towards the centerport station	10/15/2020 12:36 AM
384	The two green spaces in front of Log Cabin Village (between the village and the River)	10/14/2020 8:25 PM
385	Old growth, heavily wooded areas - add trails	10/14/2020 5:34 PM
386	Western shoreline of Lake Arlington	10/14/2020 5:19 AM
387	Trinity River	10/13/2020 4:58 PM
388	Waterfall	10/8/2020 10:40 PM
389	Lake Worth	10/8/2020 8:52 PM
390	Tandy Hills	10/8/2020 6:35 PM
391	Carter Park Area	10/8/2020 2:23 PM
392	rivers	10/8/2020 1:51 PM
#	SUGGESTION #3	DATE
1	Natural Paths	3/15/2021 1:57 PM
2	Mary's Creek and Land south of Chapin Rd west of 820W	2/23/2021 12:49 AM
3	Trinity River area	2/8/2021 1:17 PM
4	NW of 820 and 120	1/29/2021 10:40 AM
5	East Fort Worth	1/27/2021 1:42 PM
6	Forest Park, botanic gardens areas along University Drive	1/26/2021 8:24 AM
7	lake worth	1/20/2021 7:49 AM
8	La Lucha.	1/19/2021 9:45 PM
9	Fort Worth Prairie	1/19/2021 1:06 PM
10	Park near the base	1/19/2021 12:19 PM
11	Boy Scout Ranch on Lake Worth	1/19/2021 10:33 AM
12	Trinity trails expansion	1/19/2021 5:41 AM
13	Lake Como, Fort Worth	1/18/2021 12:17 PM
14		1/10/2021 12.17 1 10
	Convert City owned parks to be managed like Bluestem park = more native plants, grasses	1/16/2021 9:28 PM
15		
15 16	Convert City owned parks to be managed like Bluestem park = more native plants, grasses	1/16/2021 9:28 PM
	Convert City owned parks to be managed like Bluestem park = more native plants, grasses Expand open land along Trinity River	1/16/2021 9:28 PM 1/3/2021 9:27 AM
16	Convert City owned parks to be managed like Bluestem park = more native plants, grasses Expand open land along Trinity River Bird Prairie Wildlife areas between Johnson & Tarrant County	1/16/2021 9:28 PM 1/3/2021 9:27 AM 12/10/2020 6:09 PM
16 17	Convert City owned parks to be managed like Bluestem park = more native plants, grasses Expand open land along Trinity River Bird Prairie Wildlife areas between Johnson & Tarrant County Entire Trinity River path	1/16/2021 9:28 PM 1/3/2021 9:27 AM 12/10/2020 6:09 PM 12/10/2020 3:58 PM
16 17 18	Convert City owned parks to be managed like Bluestem park = more native plants, grasses Expand open land along Trinity River Bird Prairie Wildlife areas between Johnson & Tarrant County Entire Trinity River path Prairie	1/16/2021 9:28 PM 1/3/2021 9:27 AM 12/10/2020 6:09 PM 12/10/2020 3:58 PM 12/10/2020 12:40 PM

22	Fort Worth Nature Center	11/22/2020 5:58 PM
23	Tandy Hills	11/22/2020 12:30 PM
24	Areas near residential communities. For example, West Fork Ranch has natural area with a creek behind community that needs to be preserved	11/21/2020 8:11 AM
25	Pocket prairies remaining	11/20/2020 4:04 PM
26	Dog parks	11/20/2020 7:00 AM
27	Land adjacent to neighborhoods	11/19/2020 11:37 AM
28	invite trail sponsors and colloration with parks to manage	11/18/2020 11:26 AM
29	The pecan grove in Riverside Park	11/17/2020 9:46 PM
30	Remaining undeveloped areas along the Trinity	11/17/2020 2:50 PM
31	The woods around the Trinity Trails	11/17/2020 11:38 AM
32	Airfield Falls waterfall	11/16/2020 9:27 AM
33	Natural grassland/prairie	11/16/2020 9:08 AM
34	Natural grassland/prairie	11/16/2020 9:05 AM
35	Undeveloped land between Fort Worth and Parker county	11/15/2020 5:20 PM
36	cross timbers areas	11/15/2020 3:29 PM
37	Areas near waterways	11/15/2020 1:11 PM
38	Vertical scraping in as many places as possiblealong long, tall ugly bare walls	11/15/2020 7:03 AM
39	Trinity Park	11/14/2020 8:38 PM
40	The old fish hatchery near the joint reserve base	11/14/2020 8:04 PM
41	Airbase Waterfalls	11/14/2020 2:51 PM
42	More city parks designed like Arcadia Park with paths and no mow areas	11/14/2020 1:31 PM
43	Sansom park	11/14/2020 7:14 AM
44	Botanical Gardens	11/14/2020 6:00 AM
45	Hiking trail & biking trail w/ funding from the TX State park system	11/13/2020 6:54 PM
46	Fort Worth Trinity Trail System	11/13/2020 6:36 PM
47	Any natural open spaces near neighborhoods	11/13/2020 3:59 PM
48	South of Chisholm Trail Parkway east of Old Granbury rd.	11/13/2020 3:37 PM
49	The Nature Center and Refuge	11/13/2020 3:29 PM
50	Gateway Park	11/13/2020 1:48 PM
51	Marine creek lake trail and "park" expansion or additions	11/13/2020 11:52 AM
52	FW Nature Center	11/13/2020 11:16 AM
53	Trinity River riverbanks	11/13/2020 10:57 AM
54	along our streams and rivers throughout the city	11/13/2020 10:21 AM
55	Undeveloped land in underserved communities	11/13/2020 9:58 AM
56	Fort Worth Area in between Lakeside and I-20	11/13/2020 8:46 AM
57	Tandy Hills	11/13/2020 8:27 AM
58	area along Chislom Tr Pkwy on south side of Trinity	11/13/2020 7:31 AM
59	Trinity River	11/13/2020 7:30 AM

60	Fort Worth Nature Center & Refuse	11/13/2020 7:09 AM
61	Trinity Trails	11/13/2020 6:58 AM
62	South of 820 in Marine Creek area	11/13/2020 6:56 AM
63	Trinity and Forest Parks	11/13/2020 6:45 AM
64	Annex more land to surround the city with park area and help with ozone management	11/13/2020 6:37 AM
65	Green Belts like Buffalo Ridge Park, Cross Timbers Park	11/13/2020 6:33 AM
66	TwinPeaks boat and swim area	11/13/2020 6:22 AM
67	Somewhere Downtown	11/13/2020 6:08 AM
68	Tandy Hills	11/13/2020 5:42 AM
69	Riparian	11/13/2020 5:13 AM
70	Trinity Trails	11/13/2020 4:34 AM
71	Marion Sansom Park	11/13/2020 4:25 AM
72	Trinity River	11/13/2020 1:20 AM
73	fort worth nature center	11/12/2020 9:35 PM
74	Biking areas	11/12/2020 9:29 PM
75	Fort Worth nature center expansion	11/12/2020 9:18 PM
76	Tree conservation - limit permissible tree removal in new developments	11/12/2020 8:58 PM
77	All natural areas along Trinity River / trail system	11/12/2020 8:36 PM
78	River walk area in Arlington	11/12/2020 8:35 PM
79	Gateway Park trails and mtb area	11/12/2020 8:16 PM
80	Interaction with fauna as well as Flora, especially of native species. For example, Hawks, bats, prairie dogs, prairie chickens, Chaparral, what ever lived here before we Disturbed it.	11/12/2020 7:57 PM
81	Fort Worth natural area	11/12/2020 7:51 PM
82	Marion Samson Park	11/12/2020 7:49 PM
83	Park areas around Benbrook Lake	11/12/2020 7:44 PM
84	FW Nature Center	11/12/2020 7:43 PM
85	It is ok to charge fees.	11/12/2020 7:43 PM
86	Eastside ballpark area	11/12/2020 7:42 PM
87	Botanic Gargen	11/12/2020 7:41 PM
88	Trinity River and green space	11/12/2020 7:41 PM
89	Como Lake	11/12/2020 7:40 PM
90	Gateway Park	11/12/2020 7:38 PM
91	Benbrook Lake	11/12/2020 7:36 PM
92	Some acreage on Bonds Ranch Road	11/12/2020 7:33 PM
93	Tandy Hills	11/12/2020 7:32 PM
94	Lake Benbrook area	11/12/2020 7:30 PM
95	Possum Kingdom Lake	11/12/2020 7:29 PM
96	Botanic gardens	11/12/2020 7:28 PM
97	Trinity trails	11/12/2020 7:25 PM

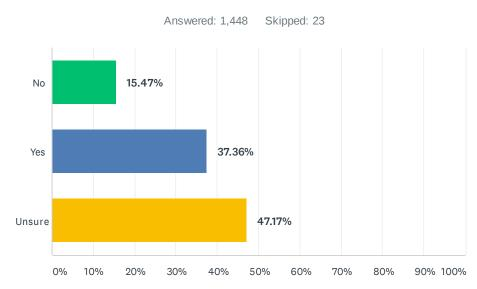
98	Eagle Mountain Lake Park	11/12/2020 7:21 PM
99	Fw parks	11/12/2020 7:20 PM
100	Area around Lake Como	11/12/2020 7:20 PM
101	Any natural areas surrounding Fort Worth area lakes.	11/12/2020 7:18 PM
102	Fort Worth Nature Center	11/12/2020 7:15 PM
103	FW botanic gardens	11/12/2020 7:15 PM
104	Botanical gardens	11/12/2020 7:12 PM
105	Nature Center	11/12/2020 7:11 PM
106	Trinity river	11/12/2020 7:08 PM
107	Cross Timbers	11/12/2020 7:07 PM
108	Mary's Creek	11/12/2020 9:56 AM
109	Lake Worth	11/8/2020 8:45 AM
110	small wild areas in the midst of older neighborhoods, which host wildlife; they could have a path and a benchand other parts left overgrown and/or native plant species encouraged	11/4/2020 8:48 AM
111	Tandy Hills Nature Area	11/4/2020 12:10 AM
112	Gateway Park	11/2/2020 1:54 PM
113	Fort Worth Nature Center and Refuge	11/2/2020 6:49 AM
114	Open spaces	11/1/2020 4:40 PM
115	Trinity Park and trails	10/31/2020 9:32 PM
116	Fort Worth Nature Reserve	10/31/2020 9:07 PM
117	emphasizing xeriscaping in support of the overall eco system	10/31/2020 4:49 PM
118	Tandy Hills	10/30/2020 10:08 PM
119	I'd like to see more done to encourage fishing as it has become a popular form of recreation around bodies of water.	10/30/2020 12:20 PM
120	cross timbers woodlands	10/30/2020 12:03 PM
121	Native prairies near benbrook lake	10/29/2020 8:50 PM
122	Far East and far north areas before it is built out	10/29/2020 5:15 PM
123	Land along the Trinity River where it passes through Tarrant County	10/29/2020 8:05 AM
124	Lake worth	10/28/2020 8:36 PM
125	Moss Point	10/28/2020 8:23 PM
126	Large tracts of mature hardwoods	10/28/2020 8:10 PM
127	Trinity River	10/28/2020 7:55 PM
128	As much of the hardwood forest as possible.	10/28/2020 3:13 PM
129	Clear Fork of the Trinity River	10/28/2020 2:30 PM
130	Rope laddered trails might be nice in above for viewing	10/28/2020 2:23 PM
131	Forested/tree habitats	10/28/2020 2:18 PM
132	Land for inner city parks	10/28/2020 1:17 PM
133	Sycamore Creek	10/28/2020 1:07 PM
134	Open prairie in Far West Fort Worth, open land in East Fort Worth	10/28/2020 11:24 AM

135	Along mass train transit	10/28/2020 10:28 AM
136	Trinity river	10/28/2020 10:09 AM
137	Mary's Creek watershed	10/28/2020 10:03 AM
138	More frisbee golf locations	10/28/2020 9:44 AM
139	Nature center	10/28/2020 8:27 AM
140	Be conscious of the wildlife, give them spaces to live freely.	10/28/2020 8:27 AM
141	Historical spaces. Expand land area to include open space	10/28/2020 8:26 AM
142	Sycamore creek area	10/28/2020 7:58 AM
143	Any unspoiled areas (if any) adjacent to the Trinity River	10/28/2020 7:32 AM
144	Prairie lands between FM 1187 and Benbrook Lake	10/28/2020 7:29 AM
145	Natural hillsides/high points/vistas	10/27/2020 12:52 PM
146	Native prairie	10/27/2020 12:44 PM
147	Eagle Mt Park	10/26/2020 7:24 PM
148	Little Fossil Creek in Mercantile Center	10/26/2020 5:31 PM
149	Water fratures	10/26/2020 3:05 PM
150	City parks	10/25/2020 9:09 AM
151	Forrest Park	10/25/2020 8:29 AM
152	Limit development next to all the city parks with zoning	10/24/2020 7:20 AM
153	Nature center and refuge	10/23/2020 7:54 PM
154	All along Boat Club Road	10/23/2020 5:42 PM
155	Gateway Park	10/23/2020 3:53 PM
156	All current green spaces plus more	10/23/2020 1:35 PM
157	North FW	10/22/2020 9:50 PM
158	Trinity trails	10/22/2020 5:33 PM
159	Prairies!!	10/22/2020 5:01 PM
160	Diamond hill Jarvis area	10/22/2020 4:56 PM
161	YES! prairies along the Chisholm Trail Toll Road in Southwest FW.	10/22/2020 4:40 PM
162	Clean up Lake Worth	10/22/2020 4:13 PM
163	Trinity river areas	10/22/2020 4:11 PM
164	prairies	10/22/2020 4:00 PM
165	Rockwood Golf Course river area	10/22/2020 3:53 PM
166	Fort Worth Nature Center and Preserve	10/22/2020 3:37 PM
167	Titus Paulsel Park	10/22/2020 3:14 PM
168	Any abandoned golf courses	10/22/2020 12:52 PM
169	Village Creek Drying Flats	10/22/2020 11:27 AM
170	Lake areas	10/22/2020 9:38 AM
171	Large tree ordinance	10/21/2020 7:43 PM
172	Sansom Park	10/21/2020 7:31 PM

173	City parks system along the Trinity	10/21/2020 6:23 PM
174	Areas to the south of the Forest Park Medical Center on the south side of the Clear Fork of the Trinity River	10/21/2020 5:36 PM
175	Tandy Hills	10/21/2020 5:07 PM
176	Grove street area \	10/21/2020 3:40 PM
177	Better understanding of Suburban wildlife ie. opossums, racoons, deer, etc. How to respect the creatures, and the positive sides they offer in our neighborhoods	10/21/2020 2:17 PM
178	Expand the Fort Worth Nature Prserve	10/21/2020 11:30 AM
179	Lake Country Estates	10/21/2020 11:16 AM
180	watershed areas threatened by housing/retail "development"	10/21/2020 11:12 AM
181	South 377	10/21/2020 10:35 AM
182	Fort Worth Nature Center	10/21/2020 10:22 AM
183	Outdoor skills education- These areas will be critical habitat for future stewards of natural places.	10/21/2020 9:53 AM
184	Lake Worth	10/21/2020 9:07 AM
185	land N of basswood between Riverside/I35- keep creek natural	10/21/2020 8:13 AM
186	mature trees!!	10/21/2020 8:09 AM
187	The Trinity Trails are an awesome part of the city. Keep updating and maintaining them.	10/21/2020 7:52 AM
188	Gateway	10/21/2020 7:30 AM
189	Undeveloped areas along the north part of I35W	10/21/2020 7:25 AM
190	Forth Worth Nature Center & Refuge	10/21/2020 7:19 AM
191	All creeks and the Trinity river edge.	10/20/2020 2:18 PM
192	Areas along the Trinity Trails	10/20/2020 1:58 PM
193	Maintain the Nature Preserve off HWY. 199 just west of Lake Worth	10/19/2020 6:36 PM
194	Undeveloped prairie lands	10/19/2020 3:38 PM
195	BSA Camp Leroy Schuman	10/19/2020 2:22 PM
196	Tandy Hills	10/19/2020 2:04 PM
197	Fort Worth Nature Centrr	10/19/2020 2:01 PM
198	City ETJ and watershed relative to Lake Worth	10/19/2020 1:58 PM
199	Tandy Hills	10/19/2020 1:34 PM
200	Trinity river duck pond	10/18/2020 7:50 PM
201	Historic	10/18/2020 3:40 PM
202	Hiking areas	10/18/2020 3:14 PM
203	Benbrook lake	10/18/2020 12:34 PM
204	Marys Creek corridor	10/18/2020 9:46 AM
205	Benbrook Lake	10/18/2020 9:03 AM
206	Gateway park	10/18/2020 8:26 AM
207	Trinity river trails	10/18/2020 8:23 AM
208	Chisholm Trail Park	10/18/2020 8:05 AM
209	Riparian areas leading into Lake Benbrook	10/17/2020 8:06 PM

210	Lake	10/17/2020 6:18 PM
211	Lakes	10/17/2020 3:20 PM
212	Preserve historic Steel's Grove	10/17/2020 1:23 PM
213	Prairie between Oakmont Tr and Overton. West of Hulen to Bryant Irvin	10/17/2020 10:50 AM
214	Parks and botanic gardens	10/17/2020 9:27 AM
215	Fort Worth Nature Center	10/17/2020 4:25 AM
216	Fort Worth Nature Center	10/16/2020 6:03 PM
217	more of the prairie areas around the SW and W of town. Towards Cresson, benbrook (Bass Ranches)	10/16/2020 8:32 AM
218	Native prairies throughout Fort Worth	10/16/2020 7:08 AM
219	Any additional area abutting the Fort Worth Nature Center	10/16/2020 6:22 AM
220	Near Benbrook lake	10/15/2020 9:24 PM
221	All water parks	10/15/2020 8:03 PM
222	Drainage into Lake Worth and Trinity River	10/15/2020 7:36 PM
223	Oakland Lake Park	10/15/2020 6:05 PM
224	Cantrell Samson Rd/Old Denton Rd	10/15/2020 4:21 PM
225	Parks along the River need to be better developed with signs, etc - making these parks a safe place for families and visitors to the area to visit.	10/15/2020 10:21 AM
226	Overton Park	10/15/2020 10:21 AM
227	Area woodlands, prairies, and wetlands	10/15/2020 9:51 AM
228	Prairie at the Tarrant County Resource Connection	10/15/2020 7:57 AM
229	areas that will expand current open space like the FW Nature Center and Tandy Hills	10/15/2020 7:50 AM
230	All existing green spaces	10/15/2020 7:32 AM
231	Mallard Cove Park - expand natural areas	10/15/2020 6:19 AM
232	Intact biological corridors that exist	10/15/2020 12:36 AM
233	Lake Como is an interesting area that could be really great if some attention was given to the space between the lake and Vickery. Potential trails and hiking, like over around Oakmont park	10/14/2020 8:25 PM
234	Cobb Park	10/13/2020 4:58 PM
235	Cobb Park	10/8/2020 2:23 PM
236	woodlands	10/8/2020 1:51 PM

Q8 Would you be interested in volunteering with the Open Space Conservation Program in Fort Worth?



ANSWER CHOICES	RESPONSES	
No	15.47%	224
Yes	37.36%	541
Unsure	47.17%	683
TOTAL		1,448

Q9 What is your zip code?

Answered: 1,379 Skipped: 92

#	RESPONSES	DATE
1	76119	3/15/2021 2:09 PM
2	76119	3/15/2021 2:00 PM
3	76133	3/15/2021 1:42 PM
4	76119	3/15/2021 1:36 PM
5	76119	3/15/2021 1:30 PM
6	76134	3/15/2021 1:23 PM
7	76010	3/15/2021 1:16 PM
8	70108	3/15/2021 1:11 PM
9	76123	3/15/2021 12:50 PM
10	75206	3/15/2021 12:42 PM
11	76131	3/15/2021 12:35 PM
12	76110	3/15/2021 12:25 PM
13	76132	2/23/2021 12:49 AM
14	76110	2/22/2021 7:01 AM
15	76115	2/16/2021 9:06 AM
16	76102	2/15/2021 11:41 AM
17	76107	2/15/2021 11:06 AM
18	76137	2/13/2021 9:03 PM
19	76115	2/13/2021 3:26 PM
20	76134	2/12/2021 9:47 PM
21	76110	2/12/2021 10:22 AM
22	76109	2/11/2021 7:34 PM
23	76110	2/11/2021 6:07 PM
24	76105	2/11/2021 12:07 PM
25	76104	2/11/2021 11:15 AM
26	76134	2/11/2021 10:59 AM
27	76102	2/11/2021 10:56 AM
28	76116	2/10/2021 2:11 PM
29	76179	2/10/2021 10:40 AM
30	76179	2/10/2021 7:06 AM
31	76179	2/8/2021 6:44 PM
32	76179	2/8/2021 6:03 PM
33	76179	2/8/2021 3:33 PM

34	76179	2/8/2021 2:35 PM
35	76179	2/8/2021 1:48 PM
36	76179	2/8/2021 1:17 PM
37	76179	2/8/2021 12:41 PM
38	76036	1/30/2021 7:28 PM
39	76110	1/30/2021 4:14 PM
40	76109	1/29/2021 10:34 PM
41	76109	1/29/2021 11:50 AM
42	76133	1/29/2021 10:41 AM
43	76109	1/29/2021 6:26 AM
44	76179	1/28/2021 6:39 PM
45	76112	1/28/2021 5:39 PM
46	76112	1/27/2021 1:42 PM
47	76126	1/26/2021 5:46 PM
48	76107	1/26/2021 8:24 AM
49	76131	1/24/2021 11:00 PM
50	76133	1/23/2021 12:46 PM
51	76036	1/22/2021 3:29 PM
52	76120	1/22/2021 12:17 PM
53	76164	1/21/2021 3:27 PM
54	76104	1/20/2021 3:54 PM
55	76135	1/20/2021 10:39 AM
56	76135	1/20/2021 7:50 AM
57	76005	1/19/2021 9:46 PM
58	76135	1/19/2021 6:59 PM
59	76112	1/19/2021 5:11 PM
60	76117	1/19/2021 4:06 PM
61	76133	1/19/2021 3:48 PM
62	76111	1/19/2021 2:31 PM
63	76135	1/19/2021 1:57 PM
64	76110	1/19/2021 1:06 PM
65	76135	1/19/2021 12:19 PM
66	76135	1/19/2021 10:53 AM
67	76135	1/19/2021 10:47 AM
68	76135	1/19/2021 10:37 AM
69	76135	1/19/2021 10:33 AM
70	76135	1/19/2021 10:33 AM
71	96201	1/19/2021 9:22 AM

73 21202 1/19/2021 311 AM 74 60614 1/18/2021 32 PM 75 76006 1/18/2021 32 PM 76 21202 1/18/2021 620 PM 77 75117 1/18/2021 620 PM 78 76051 1/18/2021 220 PM 79 76052 1/18/2021 23 PM 80 76135 1/18/2021 23 PM 81 76107 1/18/2021 23 PM 82 76016 1/18/2021 23 PM 83 76036 1/18/2021 23 PM 84 76137 1/18/2021 23 PM 85 76106 1/12/2021 24.1 PM 84 76132 1/12/2021 23.2 PM 84 76132 1/12/2021 92.4 PM 85 76109 1/12/2020 6.1 PM 86 76100 1/12/2020 6.1 PM 87 76112 1/12/2020 7.3 PM 88 76110 1/12/2020 6.1 PM 91 76112 1/12/2020 8.1 PM 92 76110 1/12/2020 8.1 PM 93 76100 1/12/2020 8.1 PM 94 76110 1	72	76039	1/19/2021 5:42 AM
76 1/19/2021 8:05 PM 76 21202 1/18/2021 6:20 PM 77 76117 1/18/2021 2:37 PM 78 76051 1/18/2021 12:48 PM 79 76052 1/18/2021 12:38 PM 80 76135 1/18/2021 12:38 PM 81 76107 1/18/2021 12:23 PM 82 76036 1/18/2021 12:23 PM 83 76036 1/18/2021 12:23 PM 84 76132 1/18/2021 12:23 PM 85 76109 1/18/2021 12:23 PM 84 76132 1/18/2021 02:08 AM 85 76109 1/18/2020 7:19 AM 86 76112 1/18/2020 7:19 AM 87 76112 1/18/2020 7:19 AM 88 76110 1/18/2020 7:19 AM 89 76112 1/18/2020 7:19 AM 90 76112 1/18/2020 7:19 AM 91 76112 1/18/2020 7:19 AM 92 76110 1/18/2020 7:19 AM 93 76036 1/18/2020 7:19 AM 94 76110 1/11/2020 9:41 AM 95 76110 </td <td>73</td> <td>21202</td> <td>1/19/2021 3:11 AM</td>	73	21202	1/19/2021 3:11 AM
76 21202 1/19/2021 6.20 PM 77 76117 1/18/2021 2.07 PM 78 76051 1/18/2021 12.48 PM 79 76052 1/18/2021 12.48 PM 80 76135 1/18/2021 12.18 PM 81 76107 1/18/2021 12.18 PM 82 76016 1/12/2021 12.41 PM 83 76036 1/12/2021 12.23 PM 84 76132 1/18/2021 12.23 PM 85 76106 1/12/2021 12.24 PM 84 76132 1/18/2021 12.23 PM 85 76108 1/18/2021 7.19 AM 86 76085 1/11/18/202 7.19 AM 87 76110 1/13/2020 5.55 PM 88 76110 1/13/2020 7.39 PM 89 76112 1/13/2020 9.64 AM 91 76110 1/11/2020 9.41 AM 92 76110 1/11/2020 9.41 AM 93 76036 1/11/12/02 0.02 PM 94 76110 1/11/12/02 0.02 PM 95 76110 1/11/12/02 0.02 PM 96 76110 1/11/12/02 0.02 PM <t< td=""><td>74</td><td>60614</td><td>1/18/2021 9:27 PM</td></t<>	74	60614	1/18/2021 9:27 PM
77 76117 1/19/2021 2.07 PM 78 76051 1/18/2021 12.48 PM 79 76052 1/18/2021 12.38 PM 80 76135 1/18/2021 12.38 PM 81 76107 1/18/2021 12.38 PM 82 76016 1/18/2021 12.38 PM 83 76107 1/18/2021 9.29 PM 84 76132 1/18/2021 9.28 PM 85 76106 1/19/2021 9.28 AM 85 76109 1/19/2020 6.01 PM 86 76036 1/19/2020 7.19 AM 87 76112 1/11/2020 7.19 PM 88 76110 1/11/2020 5.56 PM 89 76112 1/11/2020 3.04 PM 90 76117 1/11/2020 9.16 AM 91 76110 1/11/2020 9.16 AM 92 76110 1/11/2020 9.16 AM 93 76036 1/11/2020 9.16 AM 94 76110 1/11/2020 9.16 AM 95 76110 1/11/2020 0.20 PM 96 76110 1/11/2020 0.20 PM 97 76110 1/11/10/2020 0.23 PM 98 <td>75</td> <td>76006</td> <td>1/18/2021 8:05 PM</td>	75	76006	1/18/2021 8:05 PM
78 76051 JJB/2021 12:45 PM 79 76052 JJB/2021 12:35 PM 80 76135 JJB/2021 12:15 PM 81 76107 JJB/2021 12:14 PM 82 76016 JJB/2021 12:23 PM 83 76036 JJB/2021 12:23 PM 84 76132 JJB/2021 12:23 PM 85 76109 JJB/2021 12:23 PM 86 76085 JJB/2020 6:01 PM 87 76112 JJB/2020 7:19 AM 88 76110 I2/19/2020 7:19 AM 89 76112 I2/13/202 5:56 PM 89 76112 I2/13/202 0:55 PM 89 76117 I2/13/202 0:56 PM 91 76110 I2/11/202 0:44 AM 92 76110 I2/11/202 0:44 AM 93 76036 I2/10/202 0:40 PM 94 76100 I2/10/202 0:44 AM 95 76110 I2/10/202 0:44 AM 96 76110 I2/10/202 0:44 PM 97 76110 I2/10/202 0:44 AM 98 76110 I2/10/202 0:43 AM 99 76110 I2/10/202 0:43 AM 91 76110 I2/10/202 0:43 AM 92 76110 I2/10/202 0:44 AM 93 <td>76</td> <td>21202</td> <td>1/18/2021 6:20 PM</td>	76	21202	1/18/2021 6:20 PM
79 76052 JJB/2021 12:35 PM 80 76135 JJB/2021 12:18 PM 81 76107 JJB/2021 12:32 PM 82 76016 JJB/2021 12:32 PM 83 76036 JJB/2021 12:32 PM 84 76132 JJB/2021 12:32 PM 85 76109 JJB/2021 9:28 AM 85 76109 JJB/2020 1:01 PM 86 76055 JJB/2020 7:19 AM 87 76112 JJJB/2020 5:56 PM 88 76110 JJJJ/2020 5:56 PM 89 76112 JJJB/2020 9:16 AM 91 76112 JJJJJ/2020 9:16 AM 92 76110 JJJJJ/2020 9:16 AM 93 76036 JJJJJ/2020 9:14 AM 94 76103 JJJJJ/2020 9:14 AM 95 76110 JJJJJ/2020 9:14 AM 96 76110 JJJJ/2020 9:14 AM 97 76110 JJJJ/2020 9:04 PM 98 76110 JJJJ/2020 9:04 PM 99 76110 JJJJ/2020 9:04 AM 100 76117 JJJJ/2020 9:04 AM 101 76110 JJJJ/2020 9:04 AM 102 76110 JJJJ/2020 9:04 AM 103 76110 JJJJ/2020 9:04 AM <t< td=""><td>77</td><td>76117</td><td>1/18/2021 2:07 PM</td></t<>	77	76117	1/18/2021 2:07 PM
80 76135 1/18/2021 12:18 PM 81 76107 1/16/2021 9:29 PM 82 76016 1/12/2021 12:41 PM 83 76036 1/8/2021 12:23 PM 84 76132 1/3/2021 9:28 AM 85 76109 1/19/2020 6:01 PM 86 76085 1/19/2020 7:19 AM 87 76112 1/13/2020 7:39 PM 88 76110 1/21/3/2020 3:56 PM 89 76112 1/21/3/2020 3:04 PM 90 76117 1/21/3/2020 9:16 AM 91 76110 1/21/3/2020 9:41 AM 92 76110 1/21/0/202 9:44 PM 93 76036 1/21/0/202 0:40 PM 94 76103 1/21/0/202 0:44 PM 95 76110 1/21/0/202 0:44 PM 96 76110 1/21/0/202 0:26 AM 98 76110 1/21/0/202 0:26 AM 99 76110 1/21/0/202 0:26 AM 91 76110 1/21/0/202 0:26 AM 92 76110 1/21/0/202 0:26 AM	78	76051	1/18/2021 12:48 PM
81 76107 1/16/2021 9:29 PM 82 76016 1/12/2021 12:41 PM 83 76036 1/8/2021 12:23 PM 84 76132 1/3/2021 9:28 AM 85 76109 1/21/9/2020 6:01 PM 86 76055 1/21/8/2020 7:19 AM 87 76112 1/21/3/2020 7:39 PM 88 76110 1/21/3/2020 5:56 PM 89 76112 1/21/3/2020 3:04 PM 90 76117 1/21/2/2020 9:16 AM 91 76110 1/21/9/2020 4:02 PM 92 76110 1/21/9/2020 9:04 AM 93 76036 1/21/0/202 0:04 PM 94 76103 1/21/0/202 0:04 PM 95 76110 1/21/0/202 0:04 PM 96 76110 1/21/0/202 0:04 PM 97 76110 1/21/0/202 0:04 PM 98 76110 1/21/0/202 0:02 AM 98 76110 1/21/0/202 0:02 AM 99 76110 1/21/0/202 0:02 AM 100 76110 1/21/0/202 0:02	79	76052	1/18/2021 12:35 PM
82 76016 J12/2021 12:41 PM 83 76036 J8/2021 12:23 PM 84 76132 J3/2021 9:28 AM 85 76109 J2/19/202 6:01 PM 86 76085 J2/18/2020 7:19 AM 87 76112 J2/13/2020 7:39 PM 88 76110 J2/13/2020 7:39 PM 89 76112 J2/13/2020 7:39 PM 89 76112 J2/13/2020 7:39 PM 90 76117 J2/12/202 9:16 AM 91 76110 J2/12/2020 9:16 AM 92 76110 J2/12/2020 9:16 AM 93 76036 J2/10/2020 9:41 AM 94 76103 J2/10/2020 9:41 AM 95 76110 J2/10/2020 9:41 AM 96 76110 J2/10/2020 9:41 AM 97 76130 J2/10/2020 1:42 PM 97 76110 J2/10/2020 1:42 PM 97 76110 J2/10/2020 1:43 PM 98 76110 J2/10/2020 1:43 PM 100 76119 J2/0/2020 1:44 PM	80	76135	1/18/2021 12:18 PM
83 76036 1/9/2021 12:23 PM 84 76132 1/9/2021 9:28 AM 85 76109 12/19/202 0:01 PM 86 76085 12/19/202 0:01 PM 87 76112 12/13/202 7:39 PM 88 76110 12/13/202 5:56 PM 89 76112 12/13/202 0:04 PM 90 76117 12/13/202 0:04 PM 91 76110 12/11/202 0:9.16 AM 92 76110 12/11/202 0:9.14 AM 93 76036 12/10/202 0:9.04 PM 94 76103 12/10/202 0:9.04 PM 95 76110 12/10/202 0:4.02 PM 96 76110 12/10/202 0:4.02 PM 97 76103 12/10/202 0:4.02 PM 98 76110 12/10/202 0:2.64 AM 99 76110 12/10/202 0:2.64 AM 90 76110 12/10/202 0:2.64 AM 100 76110 12/10/202 0:2.38 PM 101 76110 12/10/202 0:2.34 PM 102 76135 12/10/202 0:2.	81	76107	1/16/2021 9:29 PM
84 76132 1/3/2021 9:28 AM 85 76109 12/19/2020 6:01 PM 86 76095 12/19/2020 7:19 AM 87 76112 12/13/2020 7:39 PM 88 76110 12/13/2020 5:56 PM 89 76112 12/13/2020 3:04 PM 90 76117 12/13/2020 9:16 AM 91 76100 12/11/2020 9:14 AM 92 76110 12/10/2020 9:04 PM 93 76036 12/10/2020 9:04 PM 94 76103 12/10/2020 9:04 PM 95 76110 12/10/2020 9:04 PM 96 76110 12/10/2020 9:04 PM 97 76103 12/10/2020 9:04 PM 98 76110 12/10/2020 9:06 AM 99 76110 12/10/2020 9:06 AM 98 76110 12/10/2020 9:06 AM 99 76110 12/10/2020 9:06 AM 9100 76119 12/10/2020 9:06 AM 1011 76104 12/9/2020 1:14 PM 1022 76135 12/9/2020 1:14 PM	82	76016	1/12/2021 12:41 PM
85 76109 2/19/202 0:01 PM 86 76085 2/18/202 7:19 AM 87 76112 1/13/202 0:35 PM 88 76110 1/13/202 0:30 PM 89 76112 1/13/202 0:30 PM 90 76117 1/11/202 0:30 PM 91 76110 1/11/202 0:41 AM 92 76110 1/11/202 0:40 PM 93 76036 1/11/202 0:40 PM 94 76103 1/11/202 0:40 PM 95 76110 1/11/202 0:40 PM 96 76110 1/11/202 0:40 PM 97 76110 1/11/202 0:40 PM 98 76110 1/11/2020 0:40 PM 97 76110 1/11/2020 1:41 PM 98 76110 1/11/2020 0:20 AM 100 76119 1/11/2020 0:23 PM 101 7610 1/11/2020 0:23 PM 101 76110 1/11/2020 0:23 PM 102 76135 1/11/11 AM 103 76109 1/11/12020 0:23 PM 1	83	76036	1/8/2021 12:23 PM
86 76085 12/18/202 7:19 AM 87 76112 12/13/202 7:39 PM 88 76110 12/13/202 5:56 PM 89 76112 12/13/202 0:04 PM 90 76117 12/12/202 9:16 AM 91 76110 12/11/202 9:41 AM 92 76110 12/10/202 9:04 PM 93 76036 12/10/202 0:04 PM 94 76103 12/10/202 0:04 PM 95 76110 12/10/202 0:04 PM 96 76110 12/10/202 0:04 PM 97 76110 12/10/202 0:02 M 98 76110 12/10/202 0:14 PM 99 76110 12/10/202 0:26 AM 99 76110 12/10/202 0:26 AM 90 76110 12/10/202 0:23 PM 101 76119 12/10/202 0:23 PM 102 76135 12/8/202 0:11:14 AM 102 76135 12/8/202 0:128 PM 103 76109 12/7/202 1:25 PM 104 76036 12/7/202 1:25 PM	84	76132	1/3/2021 9:28 AM
87 76112 12/13/2020 7:39 PM 88 76110 12/13/2020 5:56 PM 89 76112 12/13/2020 3:04 PM 90 76117 12/12/2020 9:16 AM 91 76110 12/11/2020 9:41 AM 92 76110 12/10/2020 9:04 PM 93 76036 12/10/2020 9:04 PM 94 76103 12/10/2020 9:04 PM 95 76110 12/10/2020 9:04 PM 96 76110 12/10/2020 9:04 PM 97 76103 12/10/2020 9:04 PM 98 76103 12/10/2020 9:04 PM 97 76110 12/10/2020 9:04 PM 98 76110 12/10/2020 9:04 PM 99 76110 12/10/2020 9:26 AM 99 76110 12/10/2020 9:26 AM 91 76110 12/10/2020 9:26 AM 92 76110 12/10/2020 9:26 AM 93 76110 12/10/2020 9:26 AM 94 76110 12/10/2020 9:26 AM 95 76110 12/10/2020 9:26 AM 96 76110 12/10/2020 9:26 AM 97 76110 12/10/2020 9:26 AM 98 76110 12/10/2020 9:26 AM 99 76110 12/10/202 0:27 01 AM	85	76109	12/19/2020 6:01 PM
88 76110 12/13/2020 5:56 PM 89 76112 12/13/2020 3:04 PM 90 76117 12/12/2020 9:16 AM 91 76110 12/11/2020 9:41 AM 92 76110 12/10/2020 9:04 PM 93 76036 12/10/2020 0:04 PM 94 76103 12/10/2020 0:04 PM 95 76110 12/10/2020 0:02 PM 96 76110 12/10/2020 1:48 PM 96 76110 12/10/2020 9:56 AM 97 76110 12/10/2020 9:26 AM 98 76110 12/10/2020 9:26 AM 99 76110 12/10/2020 9:26 AM 91 76110 12/10/2020 9:26 AM 91 76110 12/10/2020 9:26 AM 92 76110 12/10/2020 9:26 AM 100 76119 12/10/2020 9:26 AM 101 76110 12/10/2020 9:26 AM 102 76135 12/10/2020 9:26 AM 103 7610 12/10/2020 9:26 AM 104 76036 12/10/2020 1:24	86	76085	12/18/2020 7:19 AM
89 76112 12/13/2020 3:04 PM 90 76117 12/12/2020 9:16 AM 91 76110 12/11/2020 9:41 AM 92 76110 12/10/2020 9:04 PM 93 76036 12/10/2020 6:09 PM 94 76103 12/10/2020 1:09 PM 95 76110 12/10/2020 1:24 PM 96 76110 12/10/2020 1:48 PM 96 76110 12/10/2020 1:24 PM 97 76110 12/10/2020 1:24 PM 98 76110 12/10/2020 9:26 AM 99 76110 12/10/2020 9:26 AM 91 76110 12/10/2020 9:26 AM 92 76110 12/10/2020 9:26 AM 93 76110 12/10/2020 9:26 AM 94 76110 12/10/2020 9:26 AM 105 76110 12/10/2020 9:26 AM 106 76119 12/10/2020 9:26 AM 107 76109 12/10/202 0:29 PM 105 76036 12/17/202 0:29 PM 106 76112 12/17/202 0:29 PM	87	76112	12/13/2020 7:39 PM
90 76117 12/12/2020 9:16 AM 91 76110 12/11/2020 9:41 AM 92 76110 12/10/2020 9:04 PM 93 76036 12/10/2020 6:09 PM 94 76103 12/10/2020 1:04 PM 95 76110 12/10/2020 1:02 PM 95 76110 12/10/2020 1:48 PM 96 76110 12/10/2020 1:241 PM 97 76110 12/10/2020 9:56 AM 98 76110 12/10/2020 9:26 AM 99 76110 12/10/2020 9:26 AM 91 76110 12/10/2020 9:26 AM 99 76110 12/10/2020 9:26 AM 100 76119 12/10/2020 9:26 AM 101 76110 12/10/2020 9:26 AM 102 76110 12/10/2020 9:26 AM 103 76110 12/10/2020 9:26 AM 104 76110 12/10/202 0:23 PM 105 76135 12/10/202 1:14 AM 104 76036 12/17/202 0:23 PM 105 76036 12/17/202 0:1:	88	76110	12/13/2020 5:56 PM
91 76110 12/11/2020 9:41 AM 92 76110 12/10/2020 9:04 PM 93 76036 12/10/2020 6:09 PM 94 76103 12/10/2020 1:42 PM 95 76110 12/10/2020 1:48 PM 96 76110 12/10/2020 1:241 PM 97 76100 12/10/2020 9:56 AM 98 76110 12/10/2020 9:26 AM 99 76110 12/10/2020 9:26 AM 91 76110 12/10/2020 9:26 AM 92 76110 12/10/2020 9:26 AM 93 76110 12/10/2020 9:26 AM 94 76110 12/10/2020 9:26 AM 95 76110 12/10/2020 9:26 AM 96 76110 12/10/2020 9:26 AM 100 76119 12/10/2020 9:26 AM 101 76110 12/10/2020 9:26 AM 102 76135 12/10/2020 1:14 AM 103 76109 12/10/202 1:25 PM 104 76036 12/7/2020 1:25 PM 105 76036 12/7/2020 1:25 PM 106 76119 12/7/2020 1:24 AM <t< td=""><td>89</td><td>76112</td><td>12/13/2020 3:04 PM</td></t<>	89	76112	12/13/2020 3:04 PM
92 76110 12/10/2020 9:04 PM 93 76036 12/10/2020 6:09 PM 94 76103 12/10/2020 1:02 PM 95 76110 12/10/2020 1:48 PM 96 76110 12/10/2020 1:241 PM 97 76110 12/10/2020 9:26 AM 98 76110 12/10/2020 9:26 AM 99 76110 12/10/2020 9:26 AM 99 76110 12/10/2020 9:26 AM 910 76110 12/10/2020 9:26 AM 92 76110 12/10/2020 9:26 AM 93 76110 12/10/2020 9:26 AM 94 76110 12/10/2020 9:26 AM 100 76119 12/10/2020 9:26 AM 101 76110 12/10/2020 9:26 AM 102 76110 12/10/2020 9:26 AM 103 76109 12/10/2020 1:11 4A M 104 76036 12/17/2020 1:25 PM 105 76036 12/17/2020 1:25 PM 106 76112 12/17/2020 10:29 AM 107 76109 12/17/2	90	76117	12/12/2020 9:16 AM
93 76036 12/10/2020 6:09 PM 94 76103 12/10/2020 4:02 PM 95 76110 12/10/2020 1:48 PM 96 76110 12/10/2020 1:41 PM 97 76110 12/10/2020 9:56 AM 98 76110 12/10/2020 9:26 AM 98 76110 12/10/2020 9:26 AM 99 76110 12/10/2020 9:26 AM 100 76119 12/10/2020 9:26 AM 101 76110 12/10/2020 9:26 AM 102 76110 12/10/2020 9:26 AM 103 76110 12/10/2020 9:26 AM 104 76103 12/9/2020 1:34 PM 103 76109 12/8/2020 1:48 PM 104 76036 12/7/2020 1:25 PM 105 76036 12/7/2020 1:25 PM 106 76112 12/7/2020 1:29 AM 107 76109 12/7/2020 10:14 AM 108 76137 12/7/2020 10:14 AM	91	76110	12/11/2020 9:41 AM
947610312/10/2020 4:02 PM957611012/10/2020 1:48 PM967611012/10/2020 1:241 PM977611012/10/2020 9:56 AM987611012/10/2020 9:26 AM997611012/10/2020 9:04 AM1007611912/9/2020 2:38 PM1017611012/9/2020 1:14 AM1027613512/8/2020 1:48 PM1037610912/8/2020 7:01 AM1047603612/7/2020 1:25 PM1057603612/7/2020 1:25 PM1067611212/7/2020 1:29 AM1077610912/7/2020 1:0:14 AM1087613712/7/2020 1:0:17 AM	92	76110	12/10/2020 9:04 PM
95 76110 12/10/2020 1:48 PM 96 76110 12/10/2020 12:41 PM 97 76110 12/10/2020 9:56 AM 98 76110 12/10/2020 9:26 AM 99 76110 12/10/2020 9:26 AM 99 76110 12/10/2020 9:26 AM 100 76119 12/10/2020 9:04 AM 101 76110 12/9/2020 1:14 AM 102 76130 12/9/2020 1:14 AM 103 76109 12/8/2020 1:14 PM 104 76036 12/8/2020 7:01 AM 105 76036 12/7/2020 1:25 PM 106 76112 12/7/2020 1:25 PM 107 76109 12/7/2020 1:25 PM 108 76137 12/7/2020 1:25 PM	93	76036	12/10/2020 6:09 PM
96 76110 12/10/2020 12:41 PM 97 76110 12/10/2020 9:56 AM 98 76110 12/10/2020 9:26 AM 99 76110 12/10/2020 9:26 AM 100 76110 12/10/2020 9:26 AM 101 76110 12/10/2020 9:26 AM 102 76110 12/10/2020 9:04 AM 101 76110 12/9/2020 1:34 PM 102 76135 12/8/2020 1:34 PM 103 76109 12/8/2020 1:48 PM 104 76036 12/7/2020 1:25 PM 105 76036 12/7/2020 1:25 PM 106 76112 12/7/2020 1:25 PM 107 76109 12/7/2020 1:25 PM 108 76137 12/7/2020 1:25 PM	94	76103	12/10/2020 4:02 PM
977611012/10/2020 9:56 AM987611012/10/2020 9:26 AM997611012/10/2020 9:04 AM1007611912/9/2020 2:38 PM1017611012/9/2020 1:14 AM1027613512/8/2020 1:48 PM1037610912/8/2020 7:01 AM1047603612/7/2020 2:29 PM1057603612/7/2020 1:25 PM1067611212/7/2020 1:25 PM1077610912/7/2020 1:0:14 AM1087613712/7/2020 1:0:07 AM	95	76110	12/10/2020 1:48 PM
98 76110 12/10/2020 9:26 AM 99 76110 12/10/2020 9:04 AM 100 76119 12/9/2020 2:38 PM 101 76110 12/9/2020 1:14 AM 102 76135 12/8/2020 1:48 PM 103 76109 12/8/2020 1:04 AM 104 76036 12/7/2020 2:29 PM 105 76036 12/7/2020 1:25 PM 106 76112 12/7/2020 10:29 AM 107 76109 12/7/2020 10:14 AM 108 76137 12/7/2020 10:07 AM	96	76110	12/10/2020 12:41 PM
99 76110 12/10/2020 9:04 AM 100 76119 12/9/2020 2:38 PM 101 76110 12/9/2020 11:14 AM 102 76135 12/8/2020 1:48 PM 103 76109 12/8/2020 7:01 AM 104 76036 12/7/2020 2:29 PM 105 76036 12/7/2020 1:25 PM 106 76112 12/7/2020 1:29 AM 107 76109 12/7/2020 10:29 AM 108 76137 12/7/2020 10:14 AM	97	76110	12/10/2020 9:56 AM
100 76119 12/9/2020 2:38 PM 101 76110 12/9/2020 11:14 AM 102 76135 12/8/2020 1:48 PM 103 76109 12/8/2020 7:01 AM 104 76036 12/7/2020 2:29 PM 105 76036 12/7/2020 1:25 PM 106 76112 12/7/2020 10:29 AM 107 76109 12/7/2020 10:29 AM 108 76137 12/7/2020 10:14 AM	98	76110	12/10/2020 9:26 AM
101 76110 12/9/2020 11:14 AM 102 76135 12/8/2020 1:48 PM 103 76109 12/8/2020 7:01 AM 104 76036 12/7/2020 2:29 PM 105 76036 12/7/2020 1:25 PM 106 76112 12/7/2020 1:29 AM 107 76109 12/7/2020 10:29 AM 108 76137 12/7/2020 10:14 AM	99	76110	12/10/2020 9:04 AM
1027613512/8/2020 1:48 PM1037610912/8/2020 7:01 AM1047603612/7/2020 2:29 PM1057603612/7/2020 1:25 PM1067611212/7/2020 10:29 AM1077610912/7/2020 10:14 AM1087613712/7/2020 10:07 AM	100	76119	12/9/2020 2:38 PM
1037610912/8/2020 7:01 AM1047603612/7/2020 2:29 PM1057603612/7/2020 1:25 PM1067611212/7/2020 10:29 AM1077610912/7/2020 10:14 AM1087613712/7/2020 10:07 AM	101	76110	12/9/2020 11:14 AM
1047603612/7/2020 2:29 PM1057603612/7/2020 1:25 PM1067611212/7/2020 10:29 AM1077610912/7/2020 10:14 AM1087613712/7/2020 10:07 AM	102	76135	12/8/2020 1:48 PM
105 76036 12/7/2020 1:25 PM 106 76112 12/7/2020 10:29 AM 107 76109 12/7/2020 10:14 AM 108 76137 12/7/2020 10:07 AM	103	76109	12/8/2020 7:01 AM
106 76112 12/7/2020 10:29 AM 107 76109 12/7/2020 10:14 AM 108 76137 12/7/2020 10:07 AM	104	76036	12/7/2020 2:29 PM
107 76109 12/7/2020 10:14 AM 108 76137 12/7/2020 10:07 AM	105	76036	12/7/2020 1:25 PM
108 76137 12/7/2020 10:07 AM	106	76112	12/7/2020 10:29 AM
	107	76109	12/7/2020 10:14 AM
109 76036 12/6/2020 7:22 PM	108	76137	12/7/2020 10:07 AM
	109	76036	12/6/2020 7:22 PM

110	76036	12/6/2020 5:14 PM
111	76123	12/6/2020 12:59 PM
112	76036	12/5/2020 9:30 AM
113	76036	12/5/2020 9:15 AM
114	76036	12/5/2020 12:41 AM
115	76036	12/4/2020 7:08 PM
116	76131	12/4/2020 6:07 PM
117	76036	12/4/2020 6:02 PM
118	76036	12/4/2020 3:59 PM
119	76036	12/4/2020 3:33 PM
120	76036	12/4/2020 3:28 PM
121	76036	12/4/2020 3:22 PM
122	76036	12/4/2020 3:15 PM
123	76036	12/4/2020 3:13 PM
124	76036	12/4/2020 3:00 PM
125	76036	12/4/2020 2:56 PM
126	76036	12/4/2020 2:46 PM
127	76036	12/4/2020 2:44 PM
128	76114	12/4/2020 2:12 PM
129	76103	12/4/2020 1:59 PM
130	76112	12/4/2020 10:50 AM
131	76112	12/4/2020 8:10 AM
132	76134	12/4/2020 6:50 AM
133	76120	12/3/2020 8:53 PM
134	76102	12/3/2020 8:22 PM
135	76107	12/3/2020 8:16 PM
136	76103	12/3/2020 7:44 PM
137	76108	12/3/2020 7:37 PM
138	76111	12/3/2020 5:22 PM
139	76132	12/3/2020 8:51 AM
140	76111	12/2/2020 7:35 AM
141	76137	12/1/2020 2:13 PM
142	76107	11/30/2020 7:01 PM
143	76244	11/30/2020 2:32 PM
144	76244	11/30/2020 2:11 PM
145	76131	11/30/2020 7:21 AM
146	76131	11/29/2020 8:20 PM
147	76008	11/29/2020 4:26 PM

149 76133	11/28/2020 9:44 AM
150 76133	11/28/2020 9:30 AM
151 76131	11/27/2020 5:18 PM
152 76110	11/26/2020 7:32 PM
153 76107	11/25/2020 11:48 AM
154 76133	11/24/2020 8:38 PM
155 76036	11/24/2020 7:39 PM
156 76104	11/24/2020 4:37 PM
157 76087	11/24/2020 4:32 PM
158 76135	11/24/2020 12:19 PM
159 76179	11/24/2020 12:16 PM
160 76107	11/24/2020 9:56 AM
161 76107	11/24/2020 9:21 AM
162 76104	11/24/2020 9:21 AM
163 76131	11/24/2020 5:20 AM
164 76179	11/24/2020 4:36 AM
165 76131	11/23/2020 3:56 PM
166 76105	11/23/2020 3:49 PM
167 76082	11/23/2020 1:00 PM
168 76131	11/23/2020 11:42 AM
169 76131	11/23/2020 11:39 AM
170 76087	11/23/2020 11:35 AM
171 76116	11/23/2020 6:59 AM
172 76131	11/23/2020 6:39 AM
173 76131	11/23/2020 6:23 AM
174 76103	11/23/2020 4:06 AM
175 76104	11/22/2020 10:02 PM
176 76102	11/22/2020 7:56 PM
177 76119	11/22/2020 7:19 PM
178 76131	11/22/2020 7:02 PM
179 76179	11/22/2020 5:59 PM
180 76104	11/22/2020 5:03 PM
181 76104	11/22/2020 3:04 PM
182 76104	11/22/2020 1:17 PM
183 76109	11/22/2020 12:30 PM
184 76008	11/22/2020 10:51 AM
185 76107	11/22/2020 10:42 AM

186	73131	11/22/2020 10:30 AM
187	76104	11/22/2020 10:24 AM
188	76131	11/22/2020 9:24 AM
189	76107	11/22/2020 7:48 AM
190	76104	11/22/2020 7:05 AM
191	76111	11/22/2020 6:48 AM
192	76104	11/22/2020 6:34 AM
193	76131	11/21/2020 6:26 PM
194	76132	11/21/2020 4:26 PM
195	76020	11/21/2020 1:06 PM
196	76131	11/21/2020 11:45 AM
197	76131	11/21/2020 9:58 AM
198	76131	11/21/2020 8:46 AM
199	76131	11/21/2020 8:11 AM
200	76131	11/21/2020 7:55 AM
201	76131	11/21/2020 6:59 AM
202	76131	11/21/2020 6:02 AM
203	76131	11/21/2020 6:02 AM
204	76131	11/20/2020 8:41 PM
205	76131	11/20/2020 8:00 PM
206	76131	11/20/2020 7:12 PM
207	76131	11/20/2020 6:11 PM
208	76131	11/20/2020 5:39 PM
209	76131	11/20/2020 5:20 PM
210	76131	11/20/2020 5:04 PM
211	76131	11/20/2020 4:53 PM
212	76131	11/20/2020 4:44 PM
213	76248	11/20/2020 4:43 PM
214	76131	11/20/2020 4:33 PM
215	76131	11/20/2020 4:33 PM
216	76131	11/20/2020 4:30 PM
217	76131	11/20/2020 4:30 PM
218	76131	11/20/2020 4:12 PM
219	76131	11/20/2020 4:05 PM
220	76133	11/20/2020 4:04 PM
221	76131	11/20/2020 4:01 PM
222	76131	11/20/2020 3:55 PM
223	76116-8156	11/20/2020 3:50 PM

225 76131 11/20/2020 3.38 PM 226 76131 11/20/2020 3.38 PM 227 76131 11/20/2020 3.38 PM 228 76131 11/20/2020 3.28 PM 229 76131 11/20/2020 3.28 PM 230 76131 11/20/2020 3.18 PM 231 76131 11/20/2020 3.18 PM 232 76131 11/20/2020 3.18 PM 233 76131 11/20/2020 3.18 PM 234 76131 11/20/2020 3.18 PM 235 76131 11/20/2020 3.08 PM 236 76131 11/20/2020 3.08 PM 237 76131 11/20/2020 3.04 PM 238 76131 11/20/2020 3.04 PM 239 76111 11/20/2020 3.04 PM 240 76131 11/20/2020 3.04 PM 241 70008 11/20/2020 3.04 PM 242 76131 11/20/2020 3.04 PM 243 76131 11/20/2020 3.04 PM 244 76130 11/20/2020 3.04 PM 244 76130 11/20/2020 0.70 AM 245 76114 11/19/2020 0.94 PM <th>224</th> <th>76131</th> <th>11/20/2020 3:43 PM</th>	224	76131	11/20/2020 3:43 PM
227 76131 11/20/202 3:33 PM 228 76131 11/20/202 3:28 PM 229 76131 11/20/202 3:26 PM 230 76131 11/20/202 3:16 PM 231 76131 11/20/202 3:16 PM 232 76131 11/20/202 3:16 PM 233 76131 11/20/202 3:16 PM 234 76131 11/20/202 3:04 PM 235 76131 11/20/202 3:04 PM 236 76131 11/20/202 3:04 PM 237 76131 11/20/202 3:04 PM 238 76131 11/20/202 3:04 PM 239 7614 11/20/202 3:04 PM 240 76110 11/20/202 0:25 PM 241 76006 11/20/202 0:24 PM 242 76133 11/20/202 0:24 PM 244 76119 11/20/202 0:24 PM 244 76119 11/20/202 0:24 PM 244 76119 11/19/202 0:24 PM 244 76119 11/19/202 0:20 PM 245 76116 11/19/202 0:20 PM 246 76114 11/19/202 0:20 PM	225	76131	11/20/2020 3:38 PM
228 76131 11/20/202 3:28 PM 229 76131 11/20/202 3:28 PM 230 76131 11/20/202 3:16 PM 231 76131 11/20/202 3:16 PM 232 76131 11/20/202 3:16 PM 233 76131 11/20/202 3:06 PM 234 76131 11/20/202 3:06 PM 235 76131 11/20/202 3:06 PM 236 76131 11/20/202 3:06 PM 237 76131 11/20/202 3:02 PM 238 76131 11/20/202 3:02 PM 239 76114 11/20/202 3:02 PM 239 76114 11/20/202 0:24 PM 240 76110 11/20/202 0:24 PM 241 76008 11/20/202 0:24 PM 242 76133 11/20/202 0:24 PM 244 76119 11/19/202 0:25 PM 245 76116 11/19/202 0:24 PM 246 76111 11/19/202 0:24 PM 247 76104 11/19/202 0:25 PM 250 7624 11/19/202 0:25 PM 251 76112 11/18/202 0:15 PM	226	76131	11/20/2020 3:36 PM
229 76131 11/20/202 3:28 PM 230 76131 11/20/202 3:16 PM 231 76131 11/20/202 3:15 PM 232 76131 11/20/202 3:19 PM 233 76131 11/20/202 3:09 PM 234 76131 11/20/202 3:09 PM 235 76131 11/20/202 3:09 PM 236 76131 11/20/202 3:00 PM 237 76131 11/20/202 3:00 PM 238 76131 11/20/202 3:00 PM 239 76114 11/20/202 3:00 PM 239 76114 11/20/202 0:22 PM 240 7610 11/20/202 0:24 PM 241 76008 11/20/202 0:24 PM 242 76133 11/20/202 0:24 PM 243 76119 11/20/202 0:24 PM 244 76119 11/19/202 0:20 7:00 AM 245 76116 11/19/202 0:20 7:00 AM 246 76116 11/19/202 0:20 7:00 AM 247 76104 11/19/202 0:20 7:00 AM 248 7624 11/19/202 0:20 7:00 AM 250 7612 11/18/202 0:20 7:00 A	227	76131	11/20/2020 3:33 PM
230 76131 11/20/202 03 16 PM 231 76131 11/20/202 03 11 PM 232 76131 11/20/202 03 09 PM 233 76131 11/20/202 03 06 PM 234 76131 11/20/202 03 06 PM 235 76131 11/20/202 03 06 PM 236 76131 11/20/202 03 00 PM 237 76131 11/20/202 03 00 PM 238 76131 11/20/202 03 00 PM 239 76114 11/20/202 03 00 PM 239 76114 11/20/202 03 00 PM 240 76110 11/20/202 02 124 PM 241 76008 11/20/202 03 124 PM 242 76133 11/20/202 03 70 PM 243 76119 11/20/202 03 70 PM 244 76119 11/20/202 07 70 AM 245 76116 11/19/202 01 128 AM 244 76131 11/19/202 02 07 PM 245 76116 11/19/202 01 138 AM 246 76114 11/19/202 01 138 AM 247 7612 11/18/202 03 58 PM 250 7624 11/18/202 03 36 PM<	228	76131	11/20/2020 3:28 PM
231 76131 11/20/202 03.15 PM 232 76131 11/20/202 03.09 PM 233 76131 11/20/202 03.06 PM 234 76131 11/20/202 03.06 PM 235 76131 11/20/202 03.06 PM 236 76131 11/20/202 03.06 PM 237 76131 11/20/202 03.00 PM 238 76131 11/20/202 03.00 PM 239 76114 11/20/202 03.00 PM 239 76114 11/20/202 03.11 PM 240 76110 11/20/202 03.12 PM 241 76008 11/20/202 01.24 PM 242 76133 11/20/202 03.10 PM 243 76119 11/19/202 03.10 PM 244 76104 11/20/202 04.24 PM 245 76116 11/19/202 06.47 PM 246 76111 11/19/202 0.11.38 AM 247 76120 11/18/202 0.36 PM 248 76244 11/19/202 0.11.38 AM 249 76012 11/18/202 0.36 PM 250 76240 11/18/202 0.35 PM 251 76112 11/18/202 0.35 PM <td>229</td> <td>76131</td> <td>11/20/2020 3:28 PM</td>	229	76131	11/20/2020 3:28 PM
232 76131 11/20/2020 3:11 PM 233 76131 11/20/2020 3:06 PM 234 76131 11/20/2020 3:06 PM 235 76131 11/20/2020 3:04 PM 236 76131 11/20/2020 3:02 PM 237 76131 11/20/2020 3:02 PM 238 76131 11/20/2020 3:02 PM 239 76114 11/20/2020 2:59 PM 240 76130 11/20/2020 2:41 PM 241 76008 11/20/2020 9:58 AM 242 76133 11/20/2020 9:05 PM 243 76119 11/19/2020 8:42 PM 244 76119 11/19/2020 1:38 AM 245 76116 11/19/2020 1:38 AM 246 76111 11/19/2020 9:36 PM 247 76104 11/19/2020 9:36 PM 258 7612 11/18/2020 1:26 PM 254 76020	230	76131	11/20/2020 3:16 PM
233 76131 11/20/2020 3:09 PM 234 76131 11/20/2020 3:04 PM 235 76131 11/20/2020 3:02 PM 236 76131 11/20/2020 3:02 PM 237 76131 11/20/2020 3:02 PM 238 76131 11/20/2020 3:02 PM 239 76131 11/20/2020 2:25 P PM 240 76110 11/20/2020 1:24 PM 241 76008 11/20/2020 1:24 PM 242 76133 11/20/2020 0:25 RAM 243 76119 11/19/2020 0:20 PM 244 76119 11/19/2020 0:20 PM 245 76116 11/19/2020 0:47 PM 246 76111 11/19/2020 0:47 PM 247 76104 11/19/2020 1:38 AM 248 7624 11/19/2020 1:38 PM 250 76244 11/19/2020 9:36 PM 251 76112 11/18/2020 7:16 PM 252 76112 11/18/2020 1:36 PM 253 7614 11/18/2020 1:36 PM 254 76020 11/18/2020 1:36 PM 255 76135 11/18/2020 1:35 PM <td>231</td> <td>76131</td> <td>11/20/2020 3:15 PM</td>	231	76131	11/20/2020 3:15 PM
234 76131 11/20/2020 3.06 PM 235 76131 11/20/2020 3.02 PM 236 76131 11/20/2020 3.02 PM 237 76131 11/20/2020 3.00 PM 238 76131 11/20/2020 2.59 PM 239 76110 11/20/2020 2.41 PM 240 76110 11/20/2020 2.41 PM 241 76008 11/20/2020 2.41 PM 242 76133 11/20/2020 7.00 AM 243 76119 11/20/2020 7.00 AM 244 76119 11/10/2020 8.42 PM 245 76116 11/19/2020 8.42 PM 246 76111 11/19/2020 1.53 AM 247 76104 11/19/2020 1.54 PM 248 7624 11/19/2020 1.54 PM 249 76020 11/19/2020 1.54 PM 250 76244 11/19/2020 1.54 PM 251 76112 11/18/2020 3.31 PM 254 76020 11/18/2020 3.31 PM 255 76135 11/18/2020 3.31 PM 254 76020 11/18/2020 3.31 PM 255 76135 11/18/2020 3.31 PM	232	76131	11/20/2020 3:11 PM
235 76131 11/20/2020 3.02 PM 236 76131 11/20/2020 3.00 PM 237 76131 11/20/2020 3.00 PM 238 76131 11/20/2020 2.59 PM 239 76114 11/20/2020 2.41 PM 240 76110 11/20/2020 2.42 PM 241 76008 11/20/2020 1.24 PM 242 76133 11/20/2020 9.58 AM 243 76119 11/19/2020 6.47 PM 244 76119 11/19/2020 0.70 PM 245 76116 11/19/2020 0.70 PM 246 76111 11/19/2020 0.70 PM 247 76104 11/19/2020 0.70 PM 248 76244 11/19/2020 0.71 PM 249 76020 11/18/2020 7.16 PM 250 76244 11/19/2020 0.452 PM 251 76112 11/18/2020 4.25 PM 252 76112 11/18/2020 4.25 PM 253 76114 11/18/2020 4.25 PM 254 76020 11/18/2020 4.25 PM 255 76135 11/18/2020 1.55 PM 256 76116 11/18/2020 1.55 PM <td>233</td> <td>76131</td> <td>11/20/2020 3:09 PM</td>	233	76131	11/20/2020 3:09 PM
236 76131 11/20/2020 3:02 PM 237 76131 11/20/2020 3:00 PM 238 76131 11/20/2020 2:59 PM 239 76114 11/20/2020 2:41 PM 240 76110 11/20/2020 1:24 PM 241 76008 11/20/2020 9:58 AM 242 76133 11/20/2020 9:58 AM 243 76119 11/19/2020 8:42 PM 244 76119 11/19/2020 6:47 PM 245 76116 11/19/2020 0:07 PM 246 76111 11/19/2020 9:36 AM 247 76104 11/19/2020 9:36 PM 248 76244 11/19/2020 9:36 PM 249 76020 11/18/2020 9:36 PM 250 76244 11/18/2020 4:52 PM 251 76112 11/18/2020 4:52 PM 252 76112 11/18/2020 4:52 PM 254 76020 11/18/2020 4:52 PM 255 76135 11/18/2020 1:55 PM 255 76135 11/18/2020 1:55 PM 256 76112 11/18/2020 1:55 PM 257 76112 11/18/2020 1:55 PM <td>234</td> <td>76131</td> <td>11/20/2020 3:06 PM</td>	234	76131	11/20/2020 3:06 PM
237 76131 11/20/2020 3:00 PM 238 76131 11/20/2020 2:59 PM 239 76114 11/20/2020 2:41 PM 240 76110 11/20/2020 1:24 PM 241 76008 11/20/2020 9:58 AM 242 76133 11/20/2020 7:00 AM 243 76119 11/19/2020 6:42 PM 244 76116 11/19/2020 2:07 PM 245 76116 11/19/2020 2:07 PM 246 76111 11/19/2020 0:36 AP 247 76104 11/19/2020 0:37 PM 248 76244 11/19/2020 9:34 AM 249 76020 11/18/2020 9:36 PM 250 76244 11/18/2020 9:36 PM 251 76112 11/18/2020 4:52 PM 252 76112 11/18/2020 4:52 PM 253 76114 11/18/2020 3:31 PM 254 76020 11/18/2020 3:31 PM 255 76135 11/18/2020 1:55 PM 255 76135 11/18/2020 1:55 PM 256 76112 11/18/2020 1:55 PM 257 76112 11/18/2020 1:55 PM <td>235</td> <td>76131</td> <td>11/20/2020 3:04 PM</td>	235	76131	11/20/2020 3:04 PM
238 76131 11/20/2020 2:59 PM 239 76114 11/20/2020 2:41 PM 240 76110 11/20/2020 1:24 PM 241 76008 11/20/2020 9:58 AM 242 76133 11/20/2020 7:00 AM 243 76119 11/19/2020 8:42 PM 244 76116 11/19/2020 6:47 PM 245 76116 11/19/2020 0:70 PM 246 76111 11/19/2020 0:70 PM 247 76104 11/19/2020 0:70 PM 248 76244 11/19/2020 9:34 AM 249 76020 11/18/2020 9:36 PM 250 76244 11/18/2020 4:52 PM 251 76112 11/18/2020 4:52 PM 252 76112 11/18/2020 4:52 PM 253 7614 11/18/2020 4:25 PM 254 76020 11/18/2020 3:31 PM 255 76135 11/18/2020 1:35 PM 256 76116 11/18/2020 1:30 PM 256 76112 11/18/2020 1:30 PM 257 76112 11/18/2020 1:30 PM 258 76119 11/18/2020 1:30 PM	236	76131	11/20/2020 3:02 PM
239 76114 11/20/202 2:41 PM 240 76110 11/20/202 0:24 PM 241 76008 11/20/202 0:58 AM 242 76133 11/20/202 0:58 AM 243 76119 11/19/202 0:42 PM 244 76119 11/19/202 0:42 PM 245 76116 11/19/202 0:70 PM 246 76111 11/19/202 0:70 PM 247 76104 11/19/202 0:70 PM 248 7624 11/19/202 0:70 PM 249 7600 11/19/202 0:70 PM 249 76104 11/19/202 0:70 PM 249 76104 11/19/202 0:70 PM 249 76104 11/19/202 0:70 PM 249 76020 11/19/202 0:71 B PM 250 76244 11/19/202 0:51 PA 251 76112 11/18/202 0:452 PM 252 76114 11/18/202 0:425 PM 253 76114 11/18/202 0:57 PM 254 76020 11/18/202 0:58 PM 255 76135 11/18/202 0:57 SPM 256 76116 11/18/202 0:155 PM <t< td=""><td>237</td><td>76131</td><td>11/20/2020 3:00 PM</td></t<>	237	76131	11/20/2020 3:00 PM
2407611011/20/2020 1:24 PM2417600811/20/2020 9:58 AM2427613311/20/2020 7:00 AM2437611911/19/2020 8:42 PM2447611911/19/2020 6:47 PM2457611611/19/2020 2:07 PM2467611111/19/2020 11:38 AM2477610411/19/2020 9:34 AM2487624411/19/2020 9:36 PM2497602011/18/2020 9:36 PM2507624411/18/2020 1:16 PM2517611211/18/2020 4:52 PM2527611211/18/2020 4:52 PM2537611411/18/2020 3:58 PM2547602011/18/2020 3:58 PM2557613511/18/2020 3:31 PM2567611611/18/2020 1:55 PM2577611211/18/2020 1:26 AM2587611911/18/2020 1:26 AM2597611611/18/2020 9:57 AM2507611211/18/2020 9:57 AM2507611211/18/2020 9:57 AM	238	76131	11/20/2020 2:59 PM
2417600811/20/2020 9:58 AM2427613311/20/2020 7:00 AM2437611911/19/2020 8:42 PM2447611911/19/2020 6:47 PM2457611611/19/2020 2:07 PM2467611111/19/2020 11:38 AM2477610411/19/2020 9:34 AM2487624411/19/2020 8:19 AM2497602011/18/2020 9:36 PM2507624411/18/2020 7:16 PM2517611211/18/2020 4:52 PM2527611411/19/2020 3:38 PM2537611411/18/2020 3:38 PM2547602011/18/2020 3:31 PM2557613511/18/2020 1:55 PM2567611611/18/2020 1:30 PM2577611211/18/2020 1:30 PM2587611911/18/2020 1:30 PM2597611611/18/2020 3:31 PM2597611611/18/2020 3:57 AM2507611211/18/2020 1:30 PM	239	76114	11/20/2020 2:41 PM
2427613311/20/202 0 :00 AM2437611911/19/202 0 8:42 PM2447611911/19/202 0 6:47 PM2457611611/19/202 0 :07 PM2467611111/19/202 0 :07 PM2477610411/19/202 0 :34 AM2487624411/19/202 0 :34 PM2497602011/18/202 0 :36 PM2507624411/18/202 0 :36 PM2517611211/18/202 0 :25 PM2527611211/18/202 0 :25 PM2537611411/18/202 0 :25 PM2547602011/18/202 0 :33 PM2557613511/18/202 0 :33 PM2567611611/18/202 0 :23 PM2577611211/18/202 0 :23 PM2587611911/18/202 0 :23 PM2597611611/18/202 0 :23 PM2507611611/18/202 0 :23 PM	240	76110	11/20/2020 1:24 PM
2437611911/19/2020 8:42 PM2447611911/19/2020 6:47 PM2457611611/19/2020 2:07 PM2467611111/19/2020 11:38 AM2477610411/19/2020 9:34 AM2487624411/19/2020 8:19 AM2497602011/18/2020 9:36 PM2507624411/18/2020 7:16 PM2517611211/18/2020 4:52 PM2527611211/18/2020 4:52 PM2537611411/18/2020 4:52 PM2547602011/18/2020 3:58 PM2557613511/18/2020 3:31 PM2567611611/18/2020 1:55 PM2577611211/18/2020 1:23 OPM2587611911/18/2020 11:26 AM2597611611/18/2020 11:26 AM2607611211/18/2020 9:57 AM2607611211/18/2020 9:43 AM	241	76008	11/20/2020 9:58 AM
2447611911/19/2020 6:47 PM2457611611/19/2020 2:07 PM2467611111/19/2020 11:38 AM2477610411/19/2020 9:34 AM2487624411/19/2020 8:19 AM2497602011/18/2020 9:36 PM2507624411/18/2020 7:16 PM2517611211/18/2020 4:52 PM2527611211/18/2020 4:52 PM2537611411/18/2020 4:52 PM2547602011/18/2020 4:52 PM2557613511/18/2020 3:31 PM2567611611/18/2020 1:55 PM2577611211/18/2020 1:230 PM2587611911/18/2020 11:26 AM2597611611/18/2020 11:26 AM2607611211/18/2020 9:57 AM2607611211/18/2020 9:43 AM	242	76133	11/20/2020 7:00 AM
2457611611/19/2020 2:07 PM2467611111/19/2020 11:38 AM2477610411/19/2020 9:34 AM2487624411/19/2020 8:19 AM2497602011/18/2020 9:36 PM2507624411/18/2020 9:36 PM2517611211/18/2020 7:16 PM2527611211/18/2020 4:52 PM2537611411/18/2020 4:25 PM2547602011/18/2020 3:38 PM2557613511/18/2020 3:31 PM2567611611/18/2020 1:55 PM2577611211/18/2020 1:30 PM2587611911/18/2020 1:26 AM2597611611/18/2020 9:57 AM2607611211/18/2020 9:57 AM	243	76119	11/19/2020 8:42 PM
2467611111/19/2020 11:38 AM2477610411/19/2020 9:34 AM2487624411/19/2020 8:19 AM2497602011/18/2020 9:36 PM2507624411/18/2020 7:16 PM2517611211/18/2020 7:16 PM2527611211/18/2020 4:52 PM2537611411/18/2020 4:20 PM2547602011/18/2020 4:20 PM2557613511/18/2020 3:38 PM2567611611/18/2020 3:31 PM2577611211/18/2020 1:55 PM2587611911/18/2020 1:23 OPM2597611611/18/2020 1:26 AM2607611211/18/2020 9:57 AM2607611211/18/2020 9:57 AM	244	76119	11/19/2020 6:47 PM
2477610411/19/2020 9:34 AM2487624411/19/2020 8:19 AM2497602011/18/2020 9:36 PM2507624411/18/2020 7:16 PM2517611211/18/2020 4:52 PM2527611211/18/2020 4:52 PM2537611411/18/2020 4:25 PM2547602011/18/2020 3:38 PM2557613511/18/2020 3:31 PM2567611611/18/2020 1:25 PM2577611211/18/2020 1:25 PM2587611911/18/2020 1:26 AM2597611611/18/2020 1:26 AM2607611211/18/2020 9:57 AM2607611211/18/2020 9:57 AM	245	76116	11/19/2020 2:07 PM
2487624411/19/2020 8:19 AM2497602011/18/2020 9:36 PM2507624411/18/2020 7:16 PM2517611211/18/2020 4:52 PM2527611211/18/2020 4:52 PM2537611411/18/2020 4:20 PM2547602011/18/2020 3:58 PM2557613511/18/2020 3:31 PM2567611611/18/2020 1:55 PM2577611211/18/2020 1:55 PM2587611911/18/2020 1:23 PM2597611611/18/2020 1:26 AM2597611611/18/2020 9:57 AM2607611211/18/2020 9:43 AM	246	76111	11/19/2020 11:38 AM
2497602011/18/2020 9:36 PM2507624411/18/2020 7:16 PM2517611211/18/2020 4:52 PM2527611211/18/2020 4:25 PM2537611411/18/2020 4:20 PM2547602011/18/2020 3:58 PM2557613511/18/2020 3:58 PM2567611611/18/2020 1:55 PM2577611211/18/2020 1:55 PM2587611911/18/2020 1:230 PM2597611611/18/2020 1:26 AM2607611211/18/2020 9:57 AM	247	76104	11/19/2020 9:34 AM
2507624411/18/2020 7:16 PM2517611211/18/2020 4:52 PM2527611211/18/2020 4:25 PM2537611411/18/2020 4:20 PM2547602011/18/2020 3:58 PM2557613511/18/2020 3:31 PM2567611611/18/2020 1:55 PM2577611211/18/2020 1:230 PM2587611911/18/2020 1:230 PM2597611611/18/2020 1:230 PM2597611611/18/2020 1:230 PM2607611211/18/2020 1:230 PM	248	76244	11/19/2020 8:19 AM
2517611211/18/2020 4:52 PM2527611211/18/2020 4:25 PM2537611411/18/2020 4:20 PM2547602011/18/2020 3:58 PM2557613511/18/2020 3:58 PM2567611611/18/2020 1:55 PM2577611211/18/2020 1:55 PM2587611911/18/2020 1:230 PM2597611611/18/2020 1:26 AM2607611211/18/2020 1:26 AM	249	76020	11/18/2020 9:36 PM
2527611211/18/2020 4:25 PM2537611411/18/2020 4:20 PM2547602011/18/2020 3:58 PM2557613511/18/2020 3:31 PM2567611611/18/2020 1:55 PM2577611211/18/2020 1:30 PM2587611911/18/2020 11:26 AM2597611611/18/2020 9:57 AM2607611211/18/2020 9:43 AM	250	76244	11/18/2020 7:16 PM
2537611411/18/2020 4:20 PM2547602011/18/2020 3:58 PM2557613511/18/2020 3:31 PM2567611611/18/2020 1:55 PM2577611211/18/2020 1:230 PM2587611911/18/2020 11:26 AM2597611611/18/2020 9:57 AM2607611211/18/2020 9:43 AM	251	76112	11/18/2020 4:52 PM
2547602011/18/2020 3:58 PM2557613511/18/2020 3:31 PM2567611611/18/2020 1:55 PM2577611211/18/2020 12:30 PM2587611911/18/2020 11:26 AM2597611611/18/2020 9:57 AM2607611211/18/2020 9:43 AM	252	76112	11/18/2020 4:25 PM
255 76135 11/18/2020 3:31 PM 256 76116 11/18/2020 1:55 PM 257 76112 11/18/2020 12:30 PM 258 76119 11/18/2020 11:26 AM 259 76116 11/18/2020 9:57 AM 260 76112 11/18/2020 9:43 AM	253	76114	11/18/2020 4:20 PM
256 76116 11/18/2020 1:55 PM 257 76112 11/18/2020 12:30 PM 258 76119 11/18/2020 11:26 AM 259 76116 11/18/2020 9:57 AM 260 76112 11/18/2020 9:43 AM	254	76020	11/18/2020 3:58 PM
257 76112 11/18/2020 12:30 PM 258 76119 11/18/2020 11:26 AM 259 76116 11/18/2020 9:57 AM 260 76112 11/18/2020 9:43 AM	255	76135	11/18/2020 3:31 PM
258 76119 11/18/2020 11:26 AM 259 76116 11/18/2020 9:57 AM 260 76112 11/18/2020 9:43 AM	256	76116	11/18/2020 1:55 PM
259 76116 11/18/2020 9:57 AM 260 76112 11/18/2020 9:43 AM	257	76112	11/18/2020 12:30 PM
260 76112 11/18/2020 9:43 AM	258	76119	11/18/2020 11:26 AM
	259	76116	11/18/2020 9:57 AM
261 76107 11/18/2020 9:21 AM	260	76112	11/18/2020 9:43 AM
	261	76107	11/18/2020 9:21 AM

262 76117 11118/2020 7.45 AM 263 76017 11118/2020 6.45 AM 264 76051 11118/2020 6.45 AM 265 76109 11117/2020 9.27 PM 266 76133 11117/2020 9.57 PM 267 76112 11117/2020 9.57 PM 268 76120 11117/2020 9.57 PM 269 76120 11117/2020 9.58 PM 270 76137 11117/2020 3.59 PM 271 76160 11117/2020 3.59 PM 272 76107 11117/2020 3.50 PM 273 76107 11117/2020 3.50 PM 274 76107 11117/2020 3.50 PM 275 76104 11117/2020 3.50 PM 276 76107 11117/2020 3.50 PM 277 76107 11117/2020 3.50 PM 278 76107 11117/2020 3.50 PM 278 76104 11117/2020 3.50 PM 279 76123 11117/2020 1.21 PM 281 7624 11117/2020 1.21 PM 281 76179	262	70117	11/10/2020 7:45 AM
24 76051 11/18/2020 4/20 AM 265 76109 11/17/2020 9/57 PM 266 76133 11/17/2020 9/57 PM 267 76111 11/17/2020 9/57 PM 268 76123 11/17/2020 9/57 PM 268 76126 11/17/2020 9/56 PM 270 76137 11/17/2020 3/56 PM 271 76166 11/17/2020 3/56 PM 272 76107 11/17/2020 3/56 PM 273 76109 11/17/2020 3/57 PM 274 76107 11/17/2020 3/57 PM 275 76104 11/17/2020 3/57 PM 276 76107 11/17/2020 3/57 PM 277 76107 11/17/2020 3/57 PM 278 76107 11/17/2020 3/57 PM 279 76126 11/17/2020 3/57 PM 271 76107 11/17/2020 3/57 PM 272 76107 11/17/2020 1/2 PM 273 76126 11/17/2020 1/2 PM 274 76179 11/17/2020 1/2 PM 281 7617 11/1			
2657610911/17/2020 10.49 PM2667613311/17/2020 9.57 PM2677611111/17/2020 9.47 PM2687612211/17/2020 9.50 PM2697612611/17/2020 9.50 PM2707613711/17/2020 9.50 PM2717616111/17/2020 9.50 PM2727610711/17/2020 9.50 PM2737610911/17/2020 9.50 PM2747610711/17/2020 9.50 PM2757610411/17/2020 9.50 PM2767610411/17/2020 9.50 PM2777610511/17/2020 9.50 PM2787610411/17/2020 9.50 PM2797610411/17/2020 9.50 PM2767610411/17/2020 9.50 PM2777612611/17/2020 9.50 PM2787521911/17/2020 9.70 PM2797612311/17/2020 1.21 PM2817612411/17/2020 1.23 OPM2827617911/17/2020 1.23 OPM283930711/17/2020 1.23 OPM284761311/17/2020 1.24 PM2857610711/17/2020 1.24 PM2867611411/17/2020 1.24 PM2877610711/17/2020 1.24 PM2887610711/17/2020 1.24 PM2897610711/17/2020 1.24 PM2807610711/17/2020 1.24 PM2817610711/17/2020 1.24 PM2827610711/17/2020 1.24 PM2847610711/17/2020 1.24 PM2857610711/17/2020 1.24 PM			
264 76133 11/17/2020 9.57 PM 267 76111 11/17/2020 9.64 PM 268 76112 11/17/2020 9.66 PM 269 76167 11/17/2020 9.66 PM 270 76137 11/17/2020 9.66 PM 271 76167 11/17/2020 9.56 PM 272 76107 11/17/2020 3.56 PM 273 76107 11/17/2020 3.56 PM 274 76107 11/17/2020 3.56 PM 275 76104 11/17/2020 3.56 PM 276 76107 11/17/2020 3.57 PM 277 76107 11/17/2020 3.50 PM 278 76107 11/17/2020 3.50 PM 279 76116 11/17/2020 3.51 PM 271 76126 11/17/2020 1.21 PM 272 76130 11/17/2020 1.22 PM 273 76120 11/17/2020 1.22 PM 274 76120 11/17/2020 1.22 PM 275 76130 11/17/2020 1.22 PM 276 76130 11/17/2020 1.22 PM 277 76120 11/17/2020 1.22 PM 278 76130 11/17/2020 1.22 PM <td></td> <td></td> <td></td>			
267 76111 11/17/2020 9.47 PM 268 76112 11/17/2020 9.68 PM 269 76126 11/17/2020 5.65 PM 270 76137 11/17/2020 3.58 PM 271 76116 11/17/2020 3.59 PM 271 76107 11/17/2020 3.59 PM 273 76109 11/17/2020 3.50 PM 274 76107 11/17/2020 3.50 PM 275 76104 11/17/2020 3.50 PM 276 76107 11/17/2020 3.50 PM 277 76107 11/17/2020 3.50 PM 278 76107 11/17/2020 3.50 PM 274 76107 11/17/2020 3.50 PM 275 76104 11/17/2020 3.50 PM 276 76107 11/17/2020 3.50 PM 277 76126 11/17/2020 3.50 PM 278 76130 11/17/2020 1.21 PM 279 76123 11/17/2020 1.22 PM 280 76110 11/17/2020 1.22 PM 281 7613 11/17/2020 1.23 PM 282 7617 11/17/2020 1.23 PM 284 76107 11/17/2020 1.23 PM 285 76107 11/17/2020 1.23 PM 286 76110 11/17/2020 1.02 PM 287 76110 11/			
288 76112 11/17/2020 9.08 PM 289 76126 11/17/2020 5.65 PM 271 76137 11/17/2020 3.58 PM 271 76107 11/17/2020 3.58 PM 272 76107 11/17/2020 3.58 PM 273 76109 11/17/2020 3.58 PM 274 76107 11/17/2020 3.56 PM 275 76104 11/17/2020 3.57 PM 276 76107 11/17/2020 3.57 PM 277 76107 11/17/2020 3.50 PM 278 76107 11/17/2020 3.50 PM 279 76128 11/17/2020 3.50 PM 276 76140 11/17/2020 3.50 PM 277 76128 11/17/2020 3.50 PM 278 7519 11/17/2020 1.12 PM 280 76110 11/17/2020 1.21 PM 281 7613 11/17/2020 1.22 PM 282 76179 11/17/2020 1.22 PM 284 7613 11/17/2020 1.22 PM 285 76107 11/17/2020 1.12 PM 286 76107 11/17/2020 1.12 PM 287 76130 11/17/2020 1.12 PM	266	76133	11/17/2020 9:57 PM
2997612611/17/2020 5/45 PM27107613711/17/2020 3/56 PM27147611611/17/2020 3/56 PM27247610711/17/2020 3/56 PM2737610911/17/2020 3/56 PM2747610711/17/2020 3/56 PM2757610411/17/2020 3/56 PM2767610711/17/2020 3/56 PM2777610411/17/2020 3/56 PM2787610411/17/2020 3/50 PM2797612611/17/2020 2/51 PM2797612611/17/2020 1/21 PM2807611011/17/2020 1/22 PM2817624811/17/2020 1/22 PM2827617911/17/2020 1/22 PM2847613311/17/2020 1/22 PM2847613311/17/2020 1/22 PM2847613211/17/2020 1/22 PM2847613211/17/2020 1/22 PM2847613211/17/2020 1/22 PM2847613211/17/2020 1/22 PM2857616711/17/2020 1/22 PM2867613211/17/2020 1/22 PM2877613311/17/2020 1/22 PM2887613211/17/2020 1/22 PM2897616411/17/2020 1/22 PM2807616411/17/2020 1/22 PM2817612611/17/2020 1/22 PM2827613311/17/2020 1/22 PM2847613211/17/2020 1/22 PM285762611/17/2020 1/22 PM286762811/17/2020 1/22 PM2877613311/17/2020 1/22 PM<	267	76111	
270761377117/2020.503 PM2717611611/17/2020.355 PM2727610711/17/2020.355 PM2737610911/17/2020.315 PM2747610711/17/2020.315 PM2757610411/17/2020.312 PM2767611011/17/2020.212 PM2777612611/17/2020.121 PM2787612711/17/2020.121 PM2797612311/17/2020.121 PM2807611011/17/2020.122 PM2817612911/17/2020.122 PM2827617911/17/2020.122 PM2837617911/17/2020.122 PM2847613011/17/2020.122 PM2857617911/17/2020.122 PM2867617911/17/2020.122 PM2877613011/17/2020.122 PM2887613011/17/2020.122 PM2897613011/17/2020.122 PM2807613011/17/2020.122 PM2817613011/17/2020.122 PM2827613011/17/2020.122 PM2847613011/17/2020.122 PM285762611/17/2020.122 PM2847613011/17/2020.122 PM285761411/17/2020.122 PM2867612611/17/2020.122 PM2877613011/17/2020.122 PM2887612611/17/2020.122 PM2997613011/17/2020.122 PM294761411/17/2020.122 PM295761511/17/2020.122 PM2967616<	268	76112	11/17/2020 9:08 PM
2717611611/17/202 3:58 PM2727610711/17/202 3:55 PM2737610911/17/202 3:55 PM2747610711/17/202 3:57 PM2757610411/17/202 3:07 PM2767611011/17/202 2:51 PM2777612811/17/202 1:29 PM2787521911/17/202 1:25 PM2797612311/17/202 1:25 PM2797612311/17/202 1:25 PM2807611011/17/202 1:25 PM2817624811/17/202 1:25 PM2827617911/17/202 1:2:30 PM2847613311/17/202 1:2:30 PM2857610111/17/202 1:2:30 PM2867611011/17/202 1:2:30 PM2877613211/17/202 1:2:30 PM2887613111/17/202 1:2:30 PM2897616711/17/202 1:2:30 PM2817613211/17/202 1:2:30 PM2827613211/17/202 1:0:2:30 PM2837616711/17/202 1:0:2:30 PM2847613211/17/202 1:0:2:30 PM2857616211/17/202 1:0:2:30 PM2847616411/17/202 1:0:2:30 PM2857612611/17/202 1:0:2:30 PM2867612611/17/202 1:0:2:30 PM2877613311/17/202 1:0:2:30 PM2887612611/17/202 1:0:2:30 PM2897612611/17/202 1:0:2:30 PM2847613311/17/202 1:0:2:30 PM2857612611/17/202 1:0:2:30 PM28676	269	76126	11/17/2020 5:45 PM
2727610711/17/202 3:55 PM2737610911/17/202 3:50 PM2747610711/17/202 3:57 PM2757610411/17/202 3:07 PM2767611011/17/202 0:25 PM2777612611/17/202 0:25 PM2787521911/17/202 0:25 PM2797612311/17/202 0:25 PM2807611011/17/202 0:25 PM2817624811/17/202 0:25 PM2827617911/17/202 0:2:0 PM283030711/17/202 0:2:0 PM2847613311/17/202 0:2:0 PM2857610711/17/202 0:2:0 PM2867611011/17/202 0:2:0 PM2877610711/17/202 0:2:0 PM2887613211/17/202 0:0:2 AM2897610711/17/202 0:0:2 AM2807610911/17/202 0:0:2 AM2817613211/17/202 0:0:2 AM2827613311/17/202 0:0:2 AM293760511/17/202 0:0:2 AM294761411/17/202 0:0:2 AM2957612611/17/202 0:0:2 AM2967624811/17/202 0:0:2 AM2977613311/17/202 0:0:2 AM298761411/17/202 0:0:2 AM2997612611/17/202 0:0:2 AM2947613611/17/202 0:0:2 AM2957612611/17/202 0:0:2 AM2967624811/16/202 0:0 PM2977613311/16/202 0:0 PM298761411/16/202 0:0 PM299 </td <td>270</td> <td>76137</td> <td>11/17/2020 5:03 PM</td>	270	76137	11/17/2020 5:03 PM
730 76109 1/1/7/202 0.3:5 P.M. 741 76107 1/1/7/202 0.3:5 P.M. 752 76104 1/1/7/202 0.3:7 P.M. 754 7610 1/1/7/202 0.2:5 P.M. 757 7612 1/1/7/202 0.1:2 P.M. 758 75219 1/1/7/202 0.1:2 P.M. 759 76123 1/1/7/202 0.1:2 P.M. 7610 1/1/7/202 0.1:2 P.M. 1/1/7/202 0.1:2 P.M. 780 76123 1/1/7/202 0.1:2 P.M. 781 7613 1/1/7/202 0.1:2 P.M. 781 76149 1/1/7/202 0.1:2 P.M. 782 7617 1/1/7/202 0.1:2 P.M. 783 7610 1/1/7/202 0.1:2 P.M. 784 7613 1/1/7/202 0.1:2 P.M. 785 76107 1/1/7/202 0.1:3 P.M. 786 76110 1/1/7/202 0.1:14 M.M. 786 76110 1/1/7/202 0.1:14 M.M. 787 76107 1/1/1/202 0.1:14 M.M. 788 76107 1/1/1/202 0.1:14 M.M. 789 76107 1/1/1/202 0.1:14 M.M. 794 76103 1/1/1/202 0.1:14 M.M. 795<	271	76116	11/17/2020 3:58 PM
2747610711/17/202 3:15 PM2757610411/17/202 3:07 PM2767611011/17/202 2:51 PM2777612611/17/202 1:12 PM2787521911/17/202 1:12 PM2797612311/17/202 1:2:0 PM2807611011/17/202 1:2:0 PM2817624811/17/202 1:2:0 PM2827617911/17/202 1:2:0 PM2847613311/17/202 1:2:0 PM2857610711/17/202 1:2:0 PM2867611011/17/202 1:2:0 PM287761311/17/202 1:2:0 PM2887610711/17/202 1:2:0 PM2897610711/17/202 1:2:0 PM2817610711/17/202 1:2:0 PM2827610711/17/202 1:2:0 PM2847611011/17/202 1:2:0 PM2857610711/17/202 1:2:0 PM2867610711/17/202 1:2:0 PM2877610711/17/202 1:2:0 PM2897610711/17/202 1:2:0 PM291761311/17/202 9:5:0 AM292761611/17/202 9:5:0 PM293762611/17/202 9:10 PM294761611/16/202 2:2 PM295761211/16/202 2:2 PM296762811/16/202 1:0 PM297761311/16/202 1:0 PM298762911/16/202 1:0 PM299761311/16/202 1:0 PM291761311/16/202 1:0 PM292761311/16/202 1:0 PM2937628 </td <td>272</td> <td>76107</td> <td>11/17/2020 3:55 PM</td>	272	76107	11/17/2020 3:55 PM
750 76104 11/17/202 0: 30 P M 7610 76110 11/17/202 0: 21 P M 777 76126 11/17/202 0: 12 P M 7780 75219 11/17/202 0: 12 P M 7790 76123 11/17/202 0: 12 P M 7810 7112 11/17/202 0: 12 P M 7810 76123 11/17/202 0: 2: 50 P M 7811 76248 11/17/202 0: 2: 30 P M 7812 76179 11/17/202 0: 2: 0 P M 7813 30307 11/17/202 0: 1: 0 P M 7814 76133 11/17/202 0: 0: 25 A M 7815 76107 11/17/202 0: 0: 25 A M 7814 76132 11/17/202 0: 0: 25 A M 7915 76163 11/17/202 0: 0: 25 A M 7916 76143 11/17/202 0: 0: 24 M 7917 76133 11/17/202 0: 0: 24 M 7918 76163 11/17/202 0: 0: 24 M 7919 76146 11/17/202 0: 0: 24 M 7914 76163 11/17/202 0: 0: 24 M 7914 76163 11/16/202 0: 0: 24 M	273	76109	11/17/2020 3:50 PM
76110 1/117/2020 2:51 PM 7770 76126 1/117/2020 2:19 PM 2780 75219 1/117/2020 1:2 PM 2790 76123 1/117/2020 1:2:0 PM 2800 76110 1/117/2020 1:2:0 PM 2810 76248 1/117/2020 1:2:0 PM 2820 76179 1/117/2020 1:2:0 PM 2830 30307 1/117/2020 1:3:0 AM 2840 76133 1/117/2020 1:3:0 AM 2850 76107 1/117/2020 1:3:0 AM 2860 76110 1/117/2020 1:3:0 AM 2870 76130 1/117/2020 1:3:0 AM 2880 76132 1/117/2020 1:3:0 AM 2910 7605 1/117/2020 1:3:1 AM 2921 76133 1/117/2020 1:3:1 AM 2932 76107 1/117/2020 1:3:1 AM 2943 76104 1/117/2020 1:3:1 AM 2944 7613 1/117/2020 9:2:0 AM 2955 76126 1/116/2020 1:3:0 PM 2954 76126 1/116/2020 1:0:0 AM 2954 76133 1/116/2020 1:0:0 PM 2954 76148 1/116	274	76107	11/17/2020 3:15 PM
277 76126 11/17/2020 2:19 PM 278 75219 11/17/2020 1:12 PM 279 76123 11/17/2020 1:250 PM 280 76110 11/17/2020 1:2:0 PM 281 76248 11/17/2020 1:2:0 PM 282 76179 11/17/2020 1:2:0 PM 283 30307 11/17/2020 1:1:3 PM 284 76133 11/17/2020 1:1:3 PM 285 76107 11/17/2020 1:1:4 AM 286 76110 11/17/2020 1:0:25 AM 287 76110 11/17/2020 1:0:25 AM 288 76132 11/17/2020 1:0:12 AM 289 76161 11/17/2020 1:0:12 AM 289 76107 11/17/2020 1:0:12 AM 289 76162 11/17/2020 1:0:12 AM 289 76163 11/17/2020 1:0:12 AM 290 7605 11/17/2020 1:0:12 AM 291 76163 11/17/2020 1:0:12 AM 292 76133 11/17/2020 1:0:12 AM 293 76203 11/17/2020 1:0:13 AM 294 76164 11/17/2020 1:0:14 AM 295 76126 11/17/2020 1:0:25 AM 296 76126 11/16/2020 5:30 PM 297 76133 11/16/2020 1:0:29 AM 298	275	76104	11/17/2020 3:07 PM
75219 1/17/2020 1:32 PM 279 76123 1/17/2020 12:30 PM 280 76110 1/17/2020 12:30 PM 281 76248 1/17/2020 12:30 PM 282 76179 1/17/2020 12:30 PM 283 30307 1/17/2020 12:30 PM 284 76139 1/17/2020 12:30 PM 285 76167 1/17/2020 12:30 PM 286 76133 1/17/2020 12:30 PM 286 76107 1/17/2020 12:30 PM 287 76107 1/17/2020 10:45 AM 288 7613 1/17/2020 10:25 AM 289 76107 1/1/17/2020 10:12 AM 289 76107 1/1/17/2020 10:12 AM 280 76107 1/1/17/2020 10:12 AM 291 76163 1/1/17/2020 9:16 AM 292 76133 1/1/17/2020 9:18 AM 293 76020 1/1/17/2020 9:18 AM 294 7616 1/1/17/2020 9:18 AM 295 76126 1/1/16/2020 9:26 PM 294 76163 1/1/16/2020	276	76110	11/17/2020 2:51 PM
2797612311/17/2020 12:50 PM2807611011/17/2020 12:30 PM2817624811/17/2020 12:17 PM2827617911/17/2020 12:09 PM2833030711/17/2020 11:39 AM2847613311/17/2020 11:14 AM2857610711/17/2020 10:25 AM2867611011/17/2020 10:15 AM2877613011/17/2020 10:15 AM2887613211/17/2020 10:12 AM290760511/17/2020 10:12 AM2917610411/17/2020 10:12 AM2927613311/17/2020 9:50 AM293761611/17/2020 9:50 AM294761611/17/2020 9:29 AM2957612611/17/2020 9:20 AM296761311/16/2020 5:30 PM2977612611/16/2020 5:30 PM2987624811/16/2020 1:29 AM2957612611/16/2020 1:20 PM2967624811/16/2020 1:20 PM2977613311/16/2020 1:20 PM2987613311/16/2020 1:20 PM2987613411/16/2020 1:20 PM2987613411/16/2020 1:20 PM2987613311/16/2020 1:20 PM2987613311/16/2020 1:20 PM2997613411/16/2020 1:20 PM2997613411/16/2020 1:20 PM2997613411/16/2020 1:20 PM2997613411/16/2020 1:20 PM2997613411/16/2020 1:20 PM2997613411/16/2020 1	277	76126	11/17/2020 2:19 PM
2807611011/17/2020 12:30 PM2817624811/17/2020 12:17 PM2827617911/17/2020 12:09 PM2833030711/17/2020 12:09 PM2847613311/17/2020 11:39 AM2857610711/17/2020 11:14 AM2867611111/17/2020 10:15 AM2877610711/17/2020 10:15 AM2887613211/17/2020 10:12 AM2897610711/17/2020 10:12 AM290760511/17/2020 10:12 AM2917610411/17/2020 10:12 AM292761311/17/2020 10:12 AM293761611/17/2020 10:12 AM294761611/17/2020 10:12 AM2957612611/17/2020 10:12 AM296761311/17/2020 10:12 AM297761611/17/2020 10:12 AM2987612611/16/2020 2:26 PM294761311/16/2020 2:26 PM2957612611/16/2020 10:10 PM2967624811/16/2020 10:02 PM297761311/16/2020 10:02 PM298761911/16/2020 10:02 PM297761311/16/2020 10:02 PM298761311/16/2020 10:02 PM299761311/16/2020 10:02 PM294761311/16/2020 10:02 PM295761311/16/2020 10:02 PM296764811/16/2020 10:02 PM297761311/16/2020 10:02 PM298761411/16/2020 10:02 PM299761311/16/20	278	75219	11/17/2020 1:12 PM
281 76248 11/17/2020 12:17 PM 282 76179 11/17/2020 12:09 PM 283 30307 11/17/2020 11:39 AM 284 76133 11/17/2020 11:14 AM 285 76107 11/17/2020 10:15 AM 286 76110 11/17/2020 10:15 AM 287 76107 11/17/2020 10:15 AM 288 76132 11/17/2020 10:15 AM 289 76107 11/17/2020 10:17 AM 289 76107 11/17/2020 10:12 AM 289 76107 11/17/2020 10:12 AM 290 7605 11/17/2020 10:12 AM 291 76104 11/17/2020 10:12 AM 292 76133 11/17/2020 9:50 AM 293 76020 11/17/2020 9:18 AM 294 76104 11/17/2020 9:07 AM 295 76126 11/16/2020 5:30 PM 294 76126 11/16/2020 1:09 PM 295 76126 11/16/2020 1:09 PM 296 76248 11/16/2020 1:09 PM 297 76133	279	76123	11/17/2020 12:50 PM
282 76179 11/17/202 12:09 PM 283 30307 11/17/202 11:39 AM 284 76133 11/17/202 11:14 AM 285 76107 11/17/202 10:15 AM 286 76110 11/17/202 10:25 AM 287 76130 11/17/202 10:25 AM 288 76132 11/17/202 10:12 AM 289 76107 11/17/202 10:12 AM 290 7605 11/17/202 9:50 AM 291 76104 11/17/202 9:29 AM 292 76133 11/17/202 9:18 AM 293 76020 11/17/202 9:18 AM 294 76103 11/17/202 9:07 AM 295 76126 11/17/202 9:07 AM 296 76248 11/16/202 1:09 PM 297 76133 11/16/202 1:09 PM 298 7617 11/16/202 1:02 PM	280	76110	11/17/2020 12:30 PM
283 30307 11/17/2020 11:39 AM 284 76133 11/17/2020 11:34 AM 285 76107 11/17/2020 10:45 AM 286 76110 11/17/2020 10:25 AM 287 76130 11/17/2020 10:25 AM 288 76130 11/17/2020 10:25 AM 289 76130 11/17/2020 10:17 AM 289 76050 11/17/2020 10:12 AM 291 76040 11/17/2020 9:29 AM 292 76133 11/17/2020 9:29 AM 293 76020 11/17/2020 9:29 AM 294 76130 11/17/2020 9:29 AM 295 76126 11/17/2020 9:29 AM 295 76126 11/16/2020 9:26 PM 296 76248 11/16/2020 1:09 PM 297 76133 11/16/2020 1:09 PM 298 76133 11/16/2020 1:09 PM 297 76133 11/16/2020 1:09 PM 298 76179 11/16/2020 1:02 PM	281	76248	11/17/2020 12:17 PM
284 76133 11/17/2020 11:14 AM 285 76107 11/17/2020 10:45 AM 286 76111 11/17/2020 10:25 AM 287 76100 11/17/2020 10:18 AM 288 76132 11/17/2020 10:17 AM 289 76107 11/17/2020 10:17 AM 289 76107 11/17/2020 10:12 AM 290 76055 11/17/2020 10:12 AM 291 76104 11/17/2020 9:50 AM 292 76133 11/17/2020 9:18 AM 293 76020 11/17/2020 9:18 AM 294 76126 11/17/2020 9:29 AM 295 76126 11/17/2020 9:20 FM 295 76126 11/16/2020 9:20 FM 296 76248 11/16/2020 1:09 PM 297 76133 11/16/2020 1:09 PM 298 76179 11/16/2020 1:02 AM	282	76179	11/17/2020 12:09 PM
285 76107 11/17/2020 10:25 AM 286 76111 11/17/2020 10:25 AM 287 76110 11/17/2020 10:18 AM 288 76132 11/17/2020 10:17 AM 289 76107 11/17/2020 10:12 AM 290 76065 11/17/2020 10:12 AM 291 76104 11/17/2020 9:29 AM 292 76133 11/17/2020 9:29 AM 293 76126 11/17/2020 9:29 AM 294 76116 11/17/2020 9:29 AM 295 76126 11/16/2020 9:29 AM 294 76116 11/16/2020 9:27 AM 295 76126 11/16/2020 9:26 PM 296 76248 11/16/2020 9:26 PM 297 76133 11/16/2020 1:09 PM 298 76179 11/16/2020 1:02 PM	283	30307	11/17/2020 11:39 AM
286 76111 11/17/2020 10:25 AM 287 76110 11/17/2020 10:18 AM 288 76132 11/17/2020 10:17 AM 289 76107 11/17/2020 10:12 AM 290 76065 11/17/2020 9:50 AM 291 76104 11/17/2020 9:29 AM 292 76133 11/17/2020 9:18 AM 293 76020 11/17/2020 9:29 AM 294 76116 11/17/2020 9:27 AM 295 76126 11/16/2020 5:30 PM 296 76248 11/16/2020 1:29 AM 297 76133 11/16/2020 1:29 AM 298 76179 11/16/2020 1:29 AM	284	76133	11/17/2020 11:14 AM
287 76110 11/17/2020 10:18 AM 288 76132 11/17/2020 10:17 AM 289 76107 11/17/2020 10:12 AM 290 76065 11/17/2020 9:50 AM 291 76104 11/17/2020 9:29 AM 292 76133 11/17/2020 9:18 AM 293 76020 11/17/2020 9:18 AM 294 76164 11/17/2020 9:07 AM 295 76126 11/16/2020 9:07 AM 294 76104 11/16/2020 9:07 AM 295 76126 11/16/2020 9:07 AM 294 7613 11/16/2020 10:29 AM 295 76126 11/16/2020 10:29 CM 296 76248 11/16/2020 10:29 AM 297 76133 11/16/2020 10:29 AM 298 76179 11/16/2020 10:29 AM	285	76107	11/17/2020 10:45 AM
288 76132 11/17/2020 10:17 AM 289 76107 11/17/2020 10:12 AM 290 76065 11/17/2020 9:50 AM 291 76104 11/17/2020 9:29 AM 292 76133 11/17/2020 9:18 AM 293 76020 11/17/2020 9:07 AM 294 76116 11/16/2020 9:07 AM 295 76126 11/16/2020 9:07 AM 296 76248 11/16/2020 10:09 PM 297 76133 11/16/2020 10:09 PM 298 76179 11/16/2020 10:29 AM	286	76111	11/17/2020 10:25 AM
289 76107 11/17/2020 10:12 AM 290 76065 11/17/2020 9:50 AM 291 76104 11/17/2020 9:29 AM 292 76133 11/17/2020 9:18 AM 293 76020 11/17/2020 9:07 AM 294 76116 11/16/2020 9:07 AM 295 76126 11/16/2020 5:30 PM 295 76126 11/16/2020 2:26 PM 296 76248 11/16/2020 1:09 PM 297 76133 11/16/2020 1:09 PM 298 76179 11/16/2020 1:02 AM	287	76110	11/17/2020 10:18 AM
290 76065 11/17/2020 9:50 AM 291 76104 11/17/2020 9:29 AM 292 76133 11/17/2020 9:18 AM 293 76020 11/17/2020 9:07 AM 294 76116 11/16/2020 5:30 PM 295 76126 11/16/2020 5:30 PM 296 76248 11/16/2020 1:09 PM 297 76133 11/16/2020 1:09 PM 297 76133 11/16/2020 1:02 PM 298 7619 11/16/2020 1:02 PM	288	76132	11/17/2020 10:17 AM
291 76104 11/17/2020 9:29 AM 292 76133 11/17/2020 9:18 AM 293 76020 11/17/2020 9:07 AM 294 76116 11/16/2020 5:30 PM 295 76126 11/16/2020 2:26 PM 296 76248 11/16/2020 1:09 PM 297 76133 11/16/2020 1:029 AM 298 76179 11/16/2020 1:029 AM	289	76107	11/17/2020 10:12 AM
292 76133 11/17/2020 9:18 AM 293 76020 11/17/2020 9:07 AM 294 76116 11/16/2020 5:30 PM 295 76126 11/16/2020 2:26 PM 296 76248 11/16/2020 1:09 PM 297 76133 11/16/2020 1:029 AM 298 76179 11/16/2020 1:01 AM	290	76065	11/17/2020 9:50 AM
293 76020 11/17/2020 9:07 AM 294 76116 11/16/2020 5:30 PM 295 76126 11/16/2020 2:26 PM 296 76248 11/16/2020 1:09 PM 297 76133 11/16/2020 10:29 AM 298 76179 11/16/2020 10:01 AM	291	76104	11/17/2020 9:29 AM
294 76116 11/16/2020 5:30 PM 295 76126 11/16/2020 2:26 PM 296 76248 11/16/2020 1:09 PM 297 76133 11/16/2020 10:29 AM 298 76179 11/16/2020 10:01 AM	292	76133	11/17/2020 9:18 AM
295 76126 11/16/2020 2:26 PM 296 76248 11/16/2020 1:09 PM 297 76133 11/16/2020 10:29 AM 298 76179 11/16/2020 10:01 AM	293	76020	11/17/2020 9:07 AM
296 76248 11/16/2020 1:09 PM 297 76133 11/16/2020 10:29 AM 298 76179 11/16/2020 10:01 AM	294	76116	11/16/2020 5:30 PM
297 76133 11/16/2020 10:29 AM 298 76179 11/16/2020 10:01 AM	295	76126	11/16/2020 2:26 PM
298 76179 11/16/2020 10:01 AM	296	76248	11/16/2020 1:09 PM
	297	76133	11/16/2020 10:29 AM
299 76107 11/16/2020 9:28 AM	298	76179	11/16/2020 10:01 AM
	299	76107	11/16/2020 9:28 AM

300	75150	11/16/2020 9:09 AM
301	75150	11/16/2020 9:06 AM
302	75068	11/16/2020 8:31 AM
303	76135	11/15/2020 9:58 PM
304	76179	11/15/2020 8:16 PM
305	76021	11/15/2020 7:20 PM
306	76109	11/15/2020 5:20 PM
307	76107	11/15/2020 4:40 PM
308	76126	11/15/2020 3:29 PM
309	76134	11/15/2020 2:51 PM
310	76103	11/15/2020 2:36 PM
311	76108	11/15/2020 2:31 PM
312	76012	11/15/2020 1:48 PM
313	76020	11/15/2020 1:14 PM
314	76133	11/15/2020 1:11 PM
315	76020	11/15/2020 11:27 AM
316	76131	11/15/2020 10:20 AM
317	76111	11/15/2020 9:17 AM
318	76137	11/15/2020 7:04 AM
319	76126	11/15/2020 6:42 AM
320	76109	11/14/2020 8:38 PM
321	76116	11/14/2020 8:05 PM
322	76108	11/14/2020 6:01 PM
323	76108	11/14/2020 5:01 PM
324	76109	11/14/2020 3:49 PM
325	76132	11/14/2020 2:52 PM
326	76248	11/14/2020 2:45 PM
327	76137	11/14/2020 1:32 PM
328	76051	11/14/2020 1:32 PM
329	76137	11/14/2020 1:13 PM
330	76044	11/14/2020 1:01 PM
331	76109	11/14/2020 11:54 AM
332	76182	11/14/2020 10:26 AM
333	76126	11/14/2020 10:20 AM
334	76114	11/14/2020 9:00 AM
335	76133	11/14/2020 7:40 AM
336	76133	11/14/2020 7:37 AM

338	76086	11/14/2020 7:20 AM
339	76180	11/14/2020 7:17 AM
340	76137	11/14/2020 7:14 AM
341	76060	11/14/2020 7:13 AM
342	76052	11/14/2020 6:00 AM
343	76020	11/14/2020 5:45 AM
344	76012	11/13/2020 8:40 PM
345	76133	11/13/2020 8:29 PM
346	76133	11/13/2020 8:26 PM
347	76135	11/13/2020 8:19 PM
348	76180	11/13/2020 7:52 PM
349	76133	11/13/2020 7:19 PM
350	76123	11/13/2020 6:55 PM
351	76020	11/13/2020 6:36 PM
352	76116	11/13/2020 6:33 PM
353	76087	11/13/2020 6:17 PM
354	76133	11/13/2020 6:13 PM
355	76109	11/13/2020 5:41 PM
356	76020	11/13/2020 5:21 PM
357	76135	11/13/2020 4:58 PM
358	76182	11/13/2020 4:54 PM
359	76112	11/13/2020 4:44 PM
360	76107	11/13/2020 4:00 PM
361	76107	11/13/2020 3:37 PM
362	76126	11/13/2020 3:36 PM
363	76107	11/13/2020 3:30 PM
364	76135	11/13/2020 3:29 PM
365	76107	11/13/2020 3:01 PM
366	76137	11/13/2020 2:34 PM
367	76179	11/13/2020 2:33 PM
368	76179	11/13/2020 2:32 PM
369	76179	11/13/2020 2:26 PM
370	76108	11/13/2020 2:24 PM
371	76013	11/13/2020 2:19 PM
372	76116	11/13/2020 1:52 PM
373	76182	11/13/2020 1:49 PM
374	76109	11/13/2020 1:27 PM
375	76108	11/13/2020 1:25 PM

377 76118 11/13/2020 1.25 I PM 378 76130 11/13/2020 1.25 I PM 379 76131 11/13/2020 1.23 PM 380 76110 11/13/2020 1.22 PM 381 76108 11/13/2020 1.22 PM 382 76116 11/13/2020 1.22 PM 383 76120 11/13/2020 1.22 PM 384 76020 11/13/2020 1.22 PM 385 76129 11/13/2020 1.22 PM 386 76053 11/13/2020 1.25 AM 387 76129 11/13/2020 1.15 AM 388 76116 11/13/2020 1.15 AM 388 76116 11/13/2020 1.15 AM 389 76137 11/13/2020 1.05 AM 380 76107 11/13/2020 1.03 AM 391 76148 11/13/2020 1.03 AM 392 76135 11/13/2020 1.02 AM 394 76109 11/13/2020 1.02 AM 395 76110 11/13/2020 1.02 AM 396 76123 11/13/2020 1.02 AM 397 76116 11/13/2020 1.02 AM 398 76020 11/13/2020 1.02 AM	376	76107	11/13/2020 1:14 PM
379 76131 11/13/2020 12:39 PM 380 76110 11/13/2020 12:39 PM 381 76108 11/13/2020 12:37 PM 382 76116 11/13/2020 12:37 PM 383 76129 11/13/2020 12:37 PM 384 76020 11/13/2020 12:30 PM 385 76129 11/13/2020 11:22 AM 386 76053 11/13/2020 11:22 AM 387 76120 11/13/2020 11:22 AM 388 76116 11/13/2020 11:22 AM 389 76137 11/13/2020 10:58 AM 389 76137 11/13/2020 10:38 AM 391 76148 11/13/2020 10:38 AM 392 76135 11/13/2020 10:38 AM 393 76126 11/13/2020 10:23 AM 394 76109 11/13/2020 10:23 AM 395 76110 11/13/2020 10:23 AM 396 76120 11/13/2020 10:24 AM 396 76120 11/13/2020 10:24 AM 396 76120 11/13/2020 10:24 AM 397 76116 11/13/2020 10:24 AM 398 76102 1	377	76118	11/13/2020 1:06 PM
380 76110 11/13/2020 12:39 PM 381 76108 11/13/2020 12:36 PM 382 76116 11/13/2020 12:36 PM 383 76132 11/13/2020 12:30 PM 384 76020 11/13/2020 12:30 PM 385 76129 11/13/2020 11:56 AM 386 76053 11/13/2020 11:56 AM 387 76120 11/13/2020 11:56 AM 388 76116 11/13/2020 10:58 AM 399 76137 11/13/2020 10:58 AM 399 76137 11/13/2020 10:58 AM 391 76107 11/13/2020 10:38 AM 392 76135 11/13/2020 10:33 AM 393 76126 11/13/2020 10:38 AM 394 76109 11/13/2020 10:34 AM 395 76110 11/13/2020 10:24 AM 396 76123 20 11/13/2020 10:24 AM 395 76110 11/13/2020 10:24 AM 396 76120 11/13/2020 10:24 AM 397 76116 11/13/2020 10:24 AM 398 <td< td=""><td>378</td><td>76179</td><td>11/13/2020 12:51 PM</td></td<>	378	76179	11/13/2020 12:51 PM
381 76108 11/13/2020 12:26 PM 382 76116 11/13/2020 12:17 PM 383 76132 11/13/2020 12:03 PM 384 76020 11/13/2020 12:26 PM 385 76129 11/13/2020 11:25 AM 386 76620 11/13/2020 11:25 AM 387 76120 11/13/2020 11:26 AM 388 76161 11/13/2020 11:26 AM 389 76137 11/13/2020 10:32 AM 389 76137 11/13/2020 10:38 AM 391 76148 11/13/2020 10:38 AM 392 76135 11/13/2020 10:38 AM 393 76126 11/13/2020 10:37 AM 394 76109 11/13/2020 10:25 AM 395 76110 11/13/2020 10:21 AM 396 76123 522 11/13/2020 10:21 AM 397 76116 11/13/2020 10:24 AM 398 76020 11/13/2020 10:24 AM 399 76135 11/13/2020 10:26 AM 394 76130 11/13/2020 10:26 AM 395 76110 11/13/2020 9:36 AM 396 76020 <t< td=""><td>379</td><td>76131</td><td>11/13/2020 12:39 PM</td></t<>	379	76131	11/13/2020 12:39 PM
382 76116 11/13/2020 12:17 PM 383 76132 11/13/2020 12:03 PM 384 76020 11/13/2020 12:03 PM 385 76129 11/13/2020 11:55 AM 386 76053 11/13/2020 11:55 AM 387 76120 11/13/2020 11:55 AM 388 76016 11/13/2020 11:16 AM 389 76137 11/13/2020 10:28 AM 390 76107 11/13/2020 10:38 AM 391 76148 11/13/2020 10:38 AM 392 76135 11/13/2020 10:38 AM 393 76126 11/13/2020 10:38 AM 394 76109 11/13/2020 10:24 AM 395 76110 11/13/2020 10:38 AM 394 76109 11/13/2020 10:25 AM 395 76110 11/13/2020 10:16 AM 396 76123 11/13/2020 10:16 AM 397 76116 11/13/2020 10:26 AM 398 76020 11/13/2020 9:36 AM 400 7603 11/13/2020 9:36 AM 401 76132 11/13/2020 9:36 AM 402 76123 11/13	380	76110	11/13/2020 12:39 PM
383 76132 11/13/2020 12:10 PM 384 76020 11/13/2020 12:03 PM 385 76129 11/13/2020 11:55 AM 386 76053 11/13/2020 11:22 AM 387 76120 11/13/2020 11:22 AM 388 76116 11/13/2020 11:22 AM 389 76116 11/13/2020 10:28 AM 399 76137 11/13/2020 10:38 AM 391 76148 11/13/2020 10:38 AM 392 76135 11/13/2020 10:38 AM 393 76126 11/13/2020 10:38 AM 394 76100 11/13/2020 10:25 AM 395 76113 11/13/2020 10:26 AM 396 76120 11/13/2020 10:26 AM 397 76160 11/13/2020 10:06 AM 398 76100 11/13/2020 10:06 AM 397 76116 11/13/2020 10:06 AM 398 76020 11/13/2020 9:06 AM 400 7603 11/13/2020 9:35 AM 401 76132 11/13/2020 9:35 AM 402 76123<	381	76108	11/13/2020 12:26 PM
384 76020 1/13/2020 12:03 PM 385 76129 11/13/2020 11:25 AM 386 76053 11/13/2020 11:26 AM 387 76120 11/13/2020 11:16 AM 388 76116 11/13/2020 10:58 AM 389 76137 11/13/2020 10:38 AM 390 76107 11/13/2020 10:38 AM 391 76148 11/13/2020 10:38 AM 392 76135 11/13/2020 10:38 AM 393 76126 11/13/2020 10:38 AM 394 76135 11/13/2020 10:38 AM 393 76126 11/13/2020 10:38 AM 394 76109 11/13/2020 10:34 AM 395 76110 11/13/2020 10:26 AM 396 76123 11/13/2020 10:26 AM 397 76116 11/13/2020 10:26 AM 400 7603 11/13/2020 9:36 AM 401 76132 11/13/2020 9:36 AM 402 76123 11/13/2020 9:36 AM 403 76123 11/13/2020 9:36 AM 404 76110 <td>382</td> <td>76116</td> <td>11/13/2020 12:17 PM</td>	382	76116	11/13/2020 12:17 PM
385 76129 1/13/2020 11:55 AM 386 76053 11/13/2020 11:26 AM 387 76120 11/13/2020 11:16 AM 388 76116 11/13/2020 10:58 AM 389 76137 11/13/2020 10:38 AM 390 76107 11/13/2020 10:38 AM 391 76148 11/13/2020 10:38 AM 392 76135 11/13/2020 10:32 AM 393 76126 11/13/2020 10:25 AM 394 76109 11/13/2020 10:21 AM 395 76110 11/13/2020 10:26 AM 396 76123-3522 11/13/2020 9:59 AM 397 76116 11/13/2020 9:54 AM 399 76103 11/13/2020 9:54 AM 400 76034 11/13/2020 9:54 AM 401 76132 11/13/2020 9:54 AM 402 76133 11/13/2020 9:54 AM 403 76123 11/13/2020 9:54 AM 404 76103 11/13/2020 9:54 AM 405 76135 11/13/2020 9:54 AM 406 76020 </td <td>383</td> <td>76132</td> <td>11/13/2020 12:10 PM</td>	383	76132	11/13/2020 12:10 PM
386 76053 11/13/2020 11:22 AM 387 76120 11/13/2020 11:16 AM 388 76116 11/13/2020 10:58 AM 389 76137 11/13/2020 10:42 AM 390 76107 11/13/2020 10:38 AM 391 76148 11/13/2020 10:33 AM 392 76135 11/13/2020 10:32 AM 393 76126 11/13/2020 10:32 AM 394 76109 11/13/2020 10:25 AM 395 76110 11/13/2020 10:21 AM 396 76128 11/13/2020 10:21 AM 395 76110 11/13/2020 10:21 AM 396 76120 11/13/2020 10:21 AM 397 76116 11/13/2020 9:54 AM 398 76020 11/13/2020 9:54 AM 400 76034 11/13/2020 9:35 AM 401 76132 11/13/2020 9:35 AM 402 76135 11/13/2020 9:36 AM 403 76123 11/13/2020 9:06 AM 404 76135 11/13/2020 9:06 AM 405 76135 <td>384</td> <td>76020</td> <td>11/13/2020 12:03 PM</td>	384	76020	11/13/2020 12:03 PM
387 76120 11/13/2020 11:16 AM 388 76116 11/13/2020 10:58 AM 389 76137 11/13/2020 10:42 AM 390 76107 11/13/2020 10:38 AM 391 76148 11/13/2020 10:38 AM 392 76135 11/13/2020 10:33 AM 393 76126 11/13/2020 10:25 AM 394 76109 11/13/2020 10:25 AM 395 76110 11/13/2020 10:26 AM 396 76123-3522 11/13/2020 10:16 AM 397 76116 11/13/2020 10:00 AM 398 76020 11/13/2020 9:59 AM 400 76034 11/13/2020 9:54 AM 401 76132 11/13/2020 9:54 AM 402 76133 11/13/2020 9:54 AM 403 76123 11/13/2020 9:35 AM 404 76132 11/13/2020 9:35 AM 405 76135 11/13/2020 9:35 AM 404 76130 11/13/2020 9:36 AM 405 76135 11/13/2020 9:06 AM 406 76078<	385	76129	11/13/2020 11:55 AM
388 76116 11/13/2020 10:58 AM 389 76137 11/13/2020 10:42 AM 390 76107 11/13/2020 10:38 AM 391 76148 11/13/2020 10:38 AM 392 76135 11/13/2020 10:33 AM 393 76126 11/13/2020 10:25 AM 394 76109 11/13/2020 10:25 AM 395 76110 11/13/2020 10:26 AM 396 76123-3522 11/13/2020 10:06 AM 397 76116 11/13/2020 9:59 AM 398 76020 11/13/2020 9:59 AM 399 76103 11/13/2020 9:54 AM 400 76034 11/13/2020 9:54 AM 401 76132 11/13/2020 9:54 AM 402 76133 11/13/2020 9:54 AM 403 76020 11/13/2020 9:54 AM 404 76132 11/13/2020 9:35 AM 405 76123 11/13/2020 9:35 AM 404 76110 11/13/2020 9:40 AM 405 76135 11/13/2020 9:06 AM 406 76020 <td>386</td> <td>76053</td> <td>11/13/2020 11:22 AM</td>	386	76053	11/13/2020 11:22 AM
389 76137 11/13/2020 10.42 AM 390 76107 11/13/2020 10.38 AM 391 76148 11/13/2020 10.38 AM 392 76135 11/13/2020 10.33 AM 393 76126 11/13/2020 10.25 AM 394 76109 11/13/2020 10.25 AM 395 76110 11/13/2020 10.21 AM 396 76123-3522 11/13/2020 10.02 AM 397 76116 11/13/2020 9.59 AM 398 76020 11/13/2020 9.54 AM 399 76103 11/13/2020 9.54 AM 400 76034 11/13/2020 9.54 AM 401 76123 11/13/2020 9.35 AM 402 76123 11/13/2020 9.35 AM 403 76123 11/13/2020 9.36 AM 404 76110 11/13/2020 9.06 AM 405 76135 11/13/2020 9.06 AM 406 76078 11/13/2020 9.06 AM 407 76020 11/13/2020 8.46 AM 408 76020 11/13/2020 8.46 AM 409 76135 11/13/2020 8.41 AM 410 76107 11/13/202	387	76120	11/13/2020 11:16 AM
980 76107 11/13/2020 10.38 AM 991 76148 11/13/2020 10.33 AM 992 76135 11/13/2020 10.33 AM 993 76126 11/13/2020 10.25 AM 394 76109 11/13/2020 10.25 AM 395 76110 11/13/2020 10.25 AM 396 76123-3522 11/13/2020 10.16 AM 397 76116 11/13/2020 9.59 AM 398 76020 11/13/2020 9.59 AM 399 76103 11/13/2020 9.54 AM 400 76034 11/13/2020 9.54 AM 401 76132 11/13/2020 9.35 AM 402 76123 11/13/2020 9.35 AM 403 76123 11/13/2020 9.35 AM 404 76110 11/13/2020 9.35 AM 405 76135 11/13/2020 9.15 AM 406 76078 11/13/2020 9.06 AM 407 76020 11/13/2020 9.06 AM 408 76020 11/13/2020 8.45 AM 409 76135 11/13/2020 8.45 AM 409 76135 11/13/2020 8.41 AM 4100 76107 11/13/202	388	76116	11/13/2020 10:58 AM
9917614811/13/2020 10:38 AM3927613511/13/2020 10:33 AM3937612611/13/2020 10:25 AM3947610911/13/2020 10:21 AM3957611011/13/2020 10:21 AM39676123-352211/13/2020 10:00 AM3977611611/13/2020 9:59 AM3987602011/13/2020 9:54 AM3997610311/13/2020 9:54 AM4007603411/13/2020 9:38 AM4017613211/13/2020 9:35 AM4027612311/13/2020 9:36 AM4037612311/13/2020 9:36 AM4047611011/13/2020 9:06 AM4057613511/13/2020 9:06 AM4067607811/13/2020 9:06 AM4077602011/13/2020 8:88 AM4087602011/13/2020 8:84 AM4097613511/13/2020 8:84 AM4107610711/13/2020 8:84 AM4117611611/13/2020 8:27 AM412760811/13/2020 8:12 AM	389	76137	11/13/2020 10:42 AM
392 76135 11/13/2020 10:33 AM 393 76126 11/13/2020 10:25 AM 394 76109 11/13/2020 10:21 AM 395 76110 11/13/2020 10:21 AM 396 76123-3522 11/13/2020 10:00 AM 397 76116 11/13/2020 9:59 AM 398 76020 11/13/2020 9:54 AM 399 76103 11/13/2020 9:36 AM 400 76034 11/13/2020 9:35 AM 401 76132 11/13/2020 9:35 AM 402 76123 11/13/2020 9:36 AM 403 76123 11/13/2020 9:36 AM 404 76110 11/13/2020 9:36 AM 405 76135 11/13/2020 9:06 AM 406 76078 11/13/2020 9:06 AM 407 76020 11/13/2020 9:06 AM 408 76020 11/13/2020 9:06 AM 409 76135 11/13/2020 9:06 AM 409 76135 11/13/2020 8:64 AM 409 76135 11/13/2020 8:64 AM 409 76135	390	76107	11/13/2020 10:38 AM
3937612611/13/2020 10:25 AM3947610911/13/2020 10:21 AM3957611011/13/2020 10:16 AM39676123-352211/13/2020 10:00 AM3977611611/13/2020 9:59 AM3987602011/13/2020 9:54 AM3997610311/13/2020 9:54 AM4007603411/13/2020 9:38 AM4017613211/13/2020 9:35 AM4027612311/13/2020 9:54 AM4037612311/13/2020 9:54 AM4047611011/13/2020 9:56 AM4057613511/13/2020 9:06 AM4067607811/13/2020 9:06 AM4087602011/13/2020 8:68 AM4097613511/13/2020 8:46 AM4107610711/13/2020 8:40 AM4117611611/13/2020 8:40 AM4127600811/13/2020 8:27 AM	391	76148	11/13/2020 10:38 AM
3947610911/13/2020 10:21 AM3957611011/13/2020 10:16 AM39676123-352211/13/2020 10:00 AM3977611611/13/2020 9:59 AM3987602011/13/2020 9:54 AM3997610311/13/2020 9:49 AM4007603411/13/2020 9:38 AM4017613211/13/2020 9:35 AM4027612311/13/2020 9:35 AM4037612311/13/2020 9:24 AM4047611011/13/2020 9:26 AM4057607811/13/2020 9:06 AM4067607811/13/2020 9:06 AM4077602011/13/2020 9:06 AM4087602011/13/2020 8:46 AM4097613511/13/2020 8:46 AM4107610711/13/2020 8:40 AM4117611611/13/2020 8:40 AM4127600811/13/2020 8:27 AM	392	76135	11/13/2020 10:33 AM
3957611011/13/2020 10:16 AM39676123-352211/13/2020 10:00 AM3977611611/13/2020 9:59 AM3987602011/13/2020 9:54 AM3997610311/13/2020 9:49 AM4007603411/13/2020 9:35 AM4017613211/13/2020 9:35 AM4027612311/13/2020 9:24 AM4037612311/13/2020 9:15 AM4047611011/13/2020 9:15 AM4057613511/13/2020 9:06 AM4067607811/13/2020 9:06 AM4077602011/13/2020 8:58 AM4087602011/13/2020 8:46 AM4097613511/13/2020 8:46 AM4107610711/13/2020 8:40 AM4117611611/13/2020 8:42 AM4127600811/13/2020 8:27 AM	393	76126	11/13/2020 10:25 AM
39676123-352211/13/2020 10:00 AM3977611611/13/2020 9:59 AM3987602011/13/2020 9:54 AM3997610311/13/2020 9:34 AM4007603411/13/2020 9:38 AM4017613211/13/2020 9:35 AM4027612311/13/2020 9:35 AM4037612311/13/2020 9:15 AM4047611011/13/2020 9:15 AM4057613511/13/2020 9:06 AM4067607811/13/2020 9:06 AM4077602011/13/2020 8:58 AM4087602011/13/2020 8:46 AM4107610711/13/2020 8:41 AM4117611611/13/2020 8:27 AM4127600811/13/2020 8:27 AM	394	76109	11/13/2020 10:21 AM
3977611611/13/2020 9:59 AM3987602011/13/2020 9:54 AM3997610311/13/2020 9:54 AM4007603411/13/2020 9:38 AM4017613211/13/2020 9:35 AM4027612311/13/2020 9:35 AM4037612311/13/2020 9:24 AM4047611011/13/2020 9:15 AM4057613511/13/2020 9:06 AM4067607811/13/2020 9:06 AM4077602011/13/2020 9:06 AM4087602011/13/2020 8:58 AM4097613511/13/2020 8:40 AM4107610711/13/2020 8:40 AM4117611611/13/2020 8:27 AM4127600811/13/2020 8:27 AM	395	76110	11/13/2020 10:16 AM
3987602011/13/2020 9:54 AM3997610311/13/2020 9:49 AM4007603411/13/2020 9:38 AM4017613211/13/2020 9:35 AM4027612311/13/2020 9:24 AM4037612311/13/2020 9:15 AM4047611011/13/2020 9:06 AM4057613511/13/2020 9:06 AM4067607811/13/2020 9:06 AM4077602011/13/2020 9:06 AM4087602011/13/2020 8:58 AM4097613511/13/2020 8:58 AM4107610711/13/2020 8:40 AM4117611611/13/2020 8:27 AM4127600811/13/2020 8:12 AM	396	76123-3522	11/13/2020 10:00 AM
3997610311/13/2020 9:49 AM4007603411/13/2020 9:38 AM4017613211/13/2020 9:35 AM4027612311/13/2020 9:24 AM4037612311/13/2020 9:15 AM4047611011/13/2020 9:06 AM4057613511/13/2020 9:06 AM4067607811/13/2020 9:06 AM4077602011/13/2020 9:06 AM4087602011/13/2020 8:58 AM4097613511/13/2020 8:58 AM4107610711/13/2020 8:40 AM4117611611/13/2020 8:41 AM4127600811/13/2020 8:27 AM	397	76116	11/13/2020 9:59 AM
4007603411/13/2020 9:38 AM4017613211/13/2020 9:35 AM4027612311/13/2020 9:24 AM4037612311/13/2020 9:15 AM4047611011/13/2020 9:06 AM4057613511/13/2020 9:06 AM4067607811/13/2020 9:06 AM4077602011/13/2020 9:06 AM4087602011/13/2020 8:58 AM4097613511/13/2020 8:46 AM4107610711/13/2020 8:41 AM4117611611/13/2020 8:41 AM4127600811/13/2020 8:12 AM	398	76020	11/13/2020 9:54 AM
4017613211/13/2020 9:35 AM4027612311/13/2020 9:24 AM4037612311/13/2020 9:15 AM4047611011/13/2020 9:06 AM4057613511/13/2020 9:06 AM4067607811/13/2020 9:06 AM4077602011/13/2020 9:06 AM4087602011/13/2020 8:58 AM4097613511/13/2020 8:46 AM4107610711/13/2020 8:41 AM4117611611/13/2020 8:27 AM4127600811/13/2020 8:12 AM	399	76103	11/13/2020 9:49 AM
4027612311/13/2020 9:24 AM4037612311/13/2020 9:15 AM4047611011/13/2020 9:06 AM4057613511/13/2020 9:06 AM4067607811/13/2020 9:06 AM4077602011/13/2020 8:58 AM4087602011/13/2020 8:58 AM4097613511/13/2020 8:46 AM4107610711/13/2020 8:41 AM4117611611/13/2020 8:27 AM4127600811/13/2020 8:12 AM	400	76034	11/13/2020 9:38 AM
4037612311/13/2020 9:15 AM4047611011/13/2020 9:06 AM4057613511/13/2020 9:06 AM4067607811/13/2020 9:06 AM4077602011/13/2020 8:58 AM4087602011/13/2020 8:58 AM4097613511/13/2020 8:46 AM4107610711/13/2020 8:40 AM4117611611/13/2020 8:40 AM4127600811/13/2020 8:12 AM	401	76132	11/13/2020 9:35 AM
4047611011/13/2020 9:06 AM4057613511/13/2020 9:06 AM4067607811/13/2020 9:06 AM4077602011/13/2020 8:58 AM4087602011/13/2020 8:46 AM4097613511/13/2020 8:41 AM4107610711/13/2020 8:40 AM4117611611/13/2020 8:42 AM4127600811/13/2020 8:12 AM	402	76123	11/13/2020 9:24 AM
4057613511/13/2020 9:06 AM4067607811/13/2020 9:06 AM4077602011/13/2020 8:58 AM4087602011/13/2020 8:46 AM4097613511/13/2020 8:41 AM4107610711/13/2020 8:40 AM4117611611/13/2020 8:27 AM4127600811/13/2020 8:12 AM	403	76123	11/13/2020 9:15 AM
4067607811/13/2020 9:06 AM4077602011/13/2020 8:58 AM4087602011/13/2020 8:46 AM4097613511/13/2020 8:41 AM4107610711/13/2020 8:40 AM4117611611/13/2020 8:27 AM4127600811/13/2020 8:12 AM	404	76110	11/13/2020 9:06 AM
4077602011/13/2020 8:58 AM4087602011/13/2020 8:46 AM4097613511/13/2020 8:41 AM4107610711/13/2020 8:40 AM4117611611/13/2020 8:27 AM4127600811/13/2020 8:12 AM	405	76135	11/13/2020 9:06 AM
4087602011/13/2020 8:46 AM4097613511/13/2020 8:41 AM4107610711/13/2020 8:40 AM4117611611/13/2020 8:27 AM4127600811/13/2020 8:12 AM	406	76078	11/13/2020 9:06 AM
4097613511/13/2020 8:41 AM4107610711/13/2020 8:40 AM4117611611/13/2020 8:27 AM4127600811/13/2020 8:12 AM	407	76020	11/13/2020 8:58 AM
410 76107 11/13/2020 8:40 AM 411 76116 11/13/2020 8:27 AM 412 76008 11/13/2020 8:12 AM	408	76020	11/13/2020 8:46 AM
411 76116 11/13/2020 8:27 AM 412 76008 11/13/2020 8:12 AM	409	76135	11/13/2020 8:41 AM
412 76008 11/13/2020 8:12 AM	410	76107	11/13/2020 8:40 AM
	411	76116	11/13/2020 8:27 AM
413 76135 11/13/2020 7:57 AM	412	76008	11/13/2020 8:12 AM
	413	76135	11/13/2020 7:57 AM

414	76082	11/13/2020 7:51 AM
415	76133	11/13/2020 7:50 AM
416	76053	11/13/2020 7:47 AM
417	76028	11/13/2020 7:47 AM
418	76109	11/13/2020 7:42 AM
419	76102	11/13/2020 7:39 AM
420	76082	11/13/2020 7:37 AM
421	76131	11/13/2020 7:37 AM
422	76116	11/13/2020 7:33 AM
423	76035	11/13/2020 7:33 AM
424	76020	11/13/2020 7:31 AM
425	76131	11/13/2020 7:31 AM
426	76135	11/13/2020 7:31 AM
427	76110	11/13/2020 7:31 AM
428	76114	11/13/2020 7:30 AM
429	76132	11/13/2020 7:27 AM
430	76137	11/13/2020 7:21 AM
431	76137	11/13/2020 7:11 AM
432	76108	11/13/2020 7:09 AM
433	76180	11/13/2020 7:06 AM
434	76135	11/13/2020 6:58 AM
435	76020	11/13/2020 6:56 AM
436	76137	11/13/2020 6:56 AM
437	76085	11/13/2020 6:47 AM
438	76058	11/13/2020 6:46 AM
439	76179	11/13/2020 6:42 AM
440	76137	11/13/2020 6:41 AM
441	76022	11/13/2020 6:38 AM
442	76107	11/13/2020 6:37 AM
443	76137	11/13/2020 6:34 AM
444	76051	11/13/2020 6:31 AM
445	76020	11/13/2020 6:24 AM
446	76135	11/13/2020 6:22 AM
447	76060	11/13/2020 6:22 AM
448	76008	11/13/2020 6:19 AM
449	76016	11/13/2020 6:16 AM
450	76107	11/13/2020 6:08 AM
451	76133	11/13/2020 6:06 AM

452	76134	11/13/2020 6:02 AM
453	76013	11/13/2020 5:57 AM
454	76116	11/13/2020 5:51 AM
455	76020	11/13/2020 5:48 AM
456	76116	11/13/2020 5:44 AM
457	76108	11/13/2020 5:44 AM
458	76109	11/13/2020 5:41 AM
459	76107	11/13/2020 5:38 AM
460	76021	11/13/2020 5:38 AM
461	76114	11/13/2020 5:29 AM
462	76126	11/13/2020 5:26 AM
463	76110	11/13/2020 5:18 AM
464	76135	11/13/2020 5:15 AM
465	76108	11/13/2020 5:13 AM
466	76021	11/13/2020 5:13 AM
467	76020	11/13/2020 5:05 AM
468	76135	11/13/2020 5:02 AM
469	76137	11/13/2020 4:54 AM
470	76008	11/13/2020 4:44 AM
471	76126	11/13/2020 4:34 AM
472	76137	11/13/2020 4:26 AM
473	76131	11/13/2020 4:14 AM
474	76137	11/13/2020 3:47 AM
475	76082	11/13/2020 3:38 AM
476	76116	11/13/2020 2:33 AM
477	76126	11/13/2020 1:56 AM
478	76020	11/13/2020 1:35 AM
479	76135	11/13/2020 1:21 AM
480	76126	11/12/2020 11:34 PM
481	76135	11/12/2020 10:57 PM
482	76020	11/12/2020 10:40 PM
483	76103	11/12/2020 10:38 PM
484	76110	11/12/2020 10:09 PM
485	76020	11/12/2020 10:00 PM
486	76116	11/12/2020 9:59 PM
487	76131	11/12/2020 9:35 PM
488	76110	11/12/2020 9:35 PM
489	76013	11/12/2020 9:34 PM

490	76126	11/12/2020 9:33 PM
491	76132	11/12/2020 9:31 PM
492	76108	11/12/2020 9:27 PM
493	76248	11/12/2020 9:19 PM
494	76109	11/12/2020 9:14 PM
495	76020	11/12/2020 9:13 PM
496	76134	11/12/2020 9:09 PM
497	76116	11/12/2020 8:59 PM
498	76020	11/12/2020 8:58 PM
499	76108	11/12/2020 8:58 PM
500	76179	11/12/2020 8:50 PM
501	76053	11/12/2020 8:50 PM
502	76137	11/12/2020 8:46 PM
503	76262	11/12/2020 8:44 PM
504	76109	11/12/2020 8:41 PM
505	76020	11/12/2020 8:40 PM
506	76110	11/12/2020 8:39 PM
507	76135	11/12/2020 8:39 PM
508	76114	11/12/2020 8:37 PM
509	76054	11/12/2020 8:37 PM
510	76036	11/12/2020 8:36 PM
511	76049	11/12/2020 8:36 PM
512	76107	11/12/2020 8:34 PM
513	76123	11/12/2020 8:32 PM
514	76020	11/12/2020 8:30 PM
515	76179	11/12/2020 8:29 PM
516	76108	11/12/2020 8:28 PM
517	76110	11/12/2020 8:27 PM
518	76108	11/12/2020 8:26 PM
519	76140	11/12/2020 8:25 PM
520	76109	11/12/2020 8:22 PM
521	76177	11/12/2020 8:21 PM
522	76953	11/12/2020 8:19 PM
523	76020	11/12/2020 8:19 PM
524	76248	11/12/2020 8:18 PM
525	76116	11/12/2020 8:18 PM
526	76126	11/12/2020 8:17 PM
527	76244	11/12/2020 8:15 PM

529 76107 11/12/2020 8:12 PM 530 76115 11/12/2020 8:10 PM 531 76131 11/12/2020 8:09 PM 532 76102 11/12/2020 8:09 PM 533 76012 11/12/2020 8:05 PM 534 76126 11/12/2020 8:05 PM 535 76082 11/12/2020 8:05 PM 536 76127 11/12/2020 8:05 PM 537 76107 11/12/2020 8:05 PM 538 7612 11/12/2020 8:05 PM 539 76107 11/12/2020 8:05 PM 539 76107 11/12/2020 7:59 PM 540 76107 11/12/2020 7:59 PM 541 76114 11/12/2020 7:59 PM 542 76107 11/12/2020 7:59 PM 543 76137 11/12/2020 7:59 PM 544 76179 11/12/2020 7:59 PM 545 76107 11/12/2020 7:59 PM 546 76137 11/12/2020 7:59 PM 547 76137 11/12/2020 7:59 PM 548 76105 11/12/2020 7:59 PM 549 76105 11/12/2020 7:49 PM	528	76108	11/12/2020 8:15 PM
531 76131 11/12/2020 8:0 PM 532 76108 11/12/2020 8:05 PM 533 76012 11/12/2020 8:05 PM 534 76126 11/12/2020 8:05 PM 535 76082 11/12/2020 8:05 PM 536 76132 11/12/2020 8:05 PM 537 76107 11/12/2020 8:03 PM 538 76112 11/12/2020 8:03 PM 539 76107 11/12/2020 7:59 PM 539 76108 11/12/2020 7:59 PM 540 76107 11/12/2020 7:59 PM 541 76114 11/12/2020 7:59 PM 542 76107 11/12/2020 7:59 PM 543 76155 11/12/2020 7:59 PM 544 76157 11/12/2020 7:59 PM 545 76105 11/12/2020 7:59 PM 546 76137 11/12/2020 7:59 PM 547 76137 11/12/2020 7:59 PM 548 76105 11/12/2020 7:59 PM 544 76137 11/12/2020 7:59 PM 545 76105 11/12/2020 7:50 PM 546 76137 11/12/2020 7:49 PM	529	76107	11/12/2020 8:12 PM
532 76108 11/12/2020 8:09 PM 533 76012 11/12/2020 8:05 PM 534 76126 11/12/2020 8:05 PM 535 76082 11/12/2020 8:05 PM 536 76132 11/12/2020 8:03 PM 537 76107 11/12/2020 7:59 PM 538 76121 11/12/2020 7:59 PM 539 76107 11/12/2020 7:59 PM 540 76107 11/12/2020 7:59 PM 541 76114 11/12/2020 7:59 PM 542 76107 11/12/2020 7:59 PM 543 76153 11/12/2020 7:59 PM 544 7617 11/12/2020 7:59 PM 543 76153 11/12/2020 7:59 PM 544 7617 11/12/2020 7:59 PM 545 76163 11/12/2020 7:59 PM 546 76137 11/12/2020 7:50 PM 547 76137 11/12/2020 7:49 PM 548 76108 11/12/2020 7:49 PM 550 76118 11/12/2020 7:49 PM 551 76008 11/12/2020 7:49 PM 552 76015 11/12/2020 7:49 PM	530	76115	11/12/2020 8:10 PM
533 76012 11/12/2020 8:05 PM 534 76126 11/12/2020 8:05 PM 535 76082 11/12/2020 8:05 PM 536 76132 11/12/2020 8:03 PM 537 76107 11/12/2020 8:03 PM 538 76112 11/12/2020 7:59 PM 539 76108 11/12/2020 7:59 PM 540 76107 11/12/2020 7:57 PM 541 76114 11/12/2020 7:58 PM 542 76107 11/12/2020 7:58 PM 543 76135 11/12/2020 7:58 PM 544 76170 11/12/2020 7:58 PM 545 76105 11/12/2020 7:59 PM 544 76179 11/12/2020 7:59 PM 545 76105 11/12/2020 7:59 PM 546 76137 11/12/2020 7:59 PM 547 76137 11/12/2020 7:59 PM 548 76108 11/12/2020 7:49 PM 551 7618 11/12/2020 7:49 PM 552 76116 11/12/2020 7:49 PM 554 7602 1	531	76131	11/12/2020 8:10 PM
534 76126 11/12/202 8:05 PM 535 76082 11/12/202 8:05 PM 536 76132 11/12/202 8:03 PM 537 76107 11/12/202 8:03 PM 538 76112 11/12/202 8:03 PM 539 76108 11/12/202 7:59 PM 540 76107 11/12/202 7:59 PM 541 76114 11/12/202 7:59 PM 542 76107 11/12/202 7:59 PM 543 76135 11/12/202 7:59 PM 544 7617 11/12/202 7:59 PM 543 76165 11/12/202 7:59 PM 544 7617 11/12/202 7:59 PM 545 76105 11/12/202 7:59 PM 546 76137 11/12/202 7:59 PM 547 76137 11/12/202 7:59 PM 548 76108 11/12/202 7:59 PM 549 76109 11/12/202 7:59 PM 548 76108 11/12/202 7:59 PM 551 76050 11/12/202 7:47 PM 552 76116 11/12/202 7:47 PM <td>532</td> <td>76108</td> <td>11/12/2020 8:09 PM</td>	532	76108	11/12/2020 8:09 PM
535 76082 11/12/202 8:05 PM 536 76132 11/12/202 8:03 PM 537 76107 11/12/202 8:01 PM 538 76112 11/12/202 7:59 PM 539 76108 11/12/202 7:59 PM 540 76107 11/12/202 7:57 PM 541 76107 11/12/202 7:57 PM 542 76107 11/12/202 7:53 PM 543 76135 11/12/202 7:53 PM 544 7617 11/12/202 7:59 PM 543 76135 11/12/202 7:59 PM 544 7617 11/12/202 7:59 PM 545 76105 11/12/202 7:59 PM 546 76137 11/12/202 7:59 PM 547 76137 11/12/202 7:50 PM 548 76108 11/12/202 7:50 PM 549 76109 11/12/202 7:40 PM 550 76118 11/12/202 7:47 PM 551 75050 11/12/202 7:47 PM 555 76052 11/12/202 7:46 PM 555 76052 11/12/202 7:46 PM <td>533</td> <td>76012</td> <td>11/12/2020 8:05 PM</td>	533	76012	11/12/2020 8:05 PM
536 76132 1J112/2020 8:03 PM 537 76107 1J112/2020 8:01 PM 538 76112 1J112/2020 7:59 PM 539 76108 1J112/2020 7:59 PM 540 76107 1J112/2020 7:59 PM 541 76114 1J112/2020 7:59 PM 542 76107 1J112/2020 7:53 PM 543 76135 1J1/12/2020 7:53 PM 544 76179 1J1/12/2020 7:53 PM 545 76105 1J1/12/2020 7:51 PM 546 76137 1J112/2020 7:50 PM 547 76137 1J112/2020 7:50 PM 548 76108 1J1/12/2020 7:50 PM 549 76109 1J1/12/2020 7:49 PM 549 76108 1J1/12/2020 7:49 PM 550 76118 1J1/12/2020 7:49 PM 551 75050 1J112/2020 7:45 PM 552 76016 1J1/12/2020 7:45 PM 555 76052 1J1/12/2020 7:45 PM 555 76052 1J1/12/2020 7:45 PM 555 76016	534	76126	11/12/2020 8:05 PM
537 76107 11/12/2020 8:01 PM 538 76112 11/12/2020 7:59 PM 539 76108 11/12/2020 7:59 PM 540 76107 11/12/2020 7:57 PM 541 76114 11/12/2020 7:56 PM 542 76107 11/12/2020 7:53 PM 543 76135 11/12/2020 7:53 PM 544 76179 11/12/2020 7:52 PM 545 76105 11/12/2020 7:52 PM 546 76137 11/12/2020 7:50 PM 547 76137 11/12/2020 7:50 PM 548 76108 11/12/2020 7:49 PM 549 76108 11/12/2020 7:47 PM 550 76118 11/12/2020 7:47 PM 551 75050 11/12/2020 7:46 PM 552 76166 11/12/2020 7:46 PM 554 7602 11/12/2020 7:46 PM 555 76052 11/12/2020 7:46 PM 556 76052 11/12/2020 7:46 PM 557 76016 11/12/2020 7:47 PM 558 76020 11/12/2020 7:42 PM 559 76012 11/12/2020 7:42 PM	535	76082	11/12/2020 8:05 PM
538 76112 11/12/2020 7:59 PM 539 76108 11/12/2020 7:59 PM 540 76107 11/12/2020 7:57 PM 541 76114 11/12/2020 7:53 PM 542 76107 11/12/2020 7:53 PM 543 76135 11/12/2020 7:53 PM 544 76179 11/12/2020 7:52 PM 545 76105 11/12/2020 7:52 PM 546 76137 11/12/2020 7:50 PM 547 76137 11/12/2020 7:50 PM 548 76108 11/12/2020 7:49 PM 549 76109 11/12/2020 7:47 PM 550 76118 11/12/2020 7:47 PM 551 75050 11/12/2020 7:46 PM 552 76118 11/12/2020 7:46 PM 553 76052 11/12/2020 7:46 PM 554 76052 11/12/2020 7:45 PM 555 76052 11/12/2020 7:43 PM 556 76126 11/12/2020 7:43 PM 557 76052 11/12/2020 7:43 PM 558 76108 11/12/2020 7:44 PM 559 76020 11/12/2020 7:42 PM <td>536</td> <td>76132</td> <td>11/12/2020 8:03 PM</td>	536	76132	11/12/2020 8:03 PM
539 76108 11/12/2020 7:59 PM 540 76107 11/12/2020 7:57 PM 541 76114 11/12/2020 7:55 PM 542 76107 11/12/2020 7:53 PM 543 76135 11/12/2020 7:53 PM 544 76179 11/12/2020 7:52 PM 545 76105 11/12/2020 7:50 PM 546 76137 11/12/2020 7:50 PM 547 76137 11/12/2020 7:50 PM 548 76108 11/12/2020 7:50 PM 549 76108 11/12/2020 7:50 PM 550 76118 11/12/2020 7:40 PM 551 75050 11/12/2020 7:47 PM 552 76116 11/12/2020 7:46 PM 553 76082 11/12/2020 7:46 PM 555 76052 11/12/2020 7:45 PM 556 76126 11/12/2020 7:45 PM 557 76016 11/12/2020 7:45 PM 558 76103 11/12/2020 7:45 PM 559 76020 11/12/2020 7:43 PM 558 76103 <td< td=""><td>537</td><td>76107</td><td>11/12/2020 8:01 PM</td></td<>	537	76107	11/12/2020 8:01 PM
5407610711/12/2020 7:57 PM5417611411/12/2020 7:56 PM5427610711/12/2020 7:53 PM5437613511/12/2020 7:53 PM5447617911/12/2020 7:52 PM5457610511/12/2020 7:50 PM5467613711/12/2020 7:50 PM5477613711/12/2020 7:50 PM5487610811/12/2020 7:50 PM5497610911/12/2020 7:47 PM5507611811/12/2020 7:47 PM5517505011/12/2020 7:46 PM5537600811/12/2020 7:46 PM5547608211/12/2020 7:45 PM5557612611/12/2020 7:45 PM5567612611/12/2020 7:45 PM5577601611/12/2020 7:45 PM5587610311/12/2020 7:42 PM5597602011/12/2020 7:42 PM5507610811/12/2020 7:42 PM5517505011/12/2020 7:42 PM5527610811/12/2020 7:42 PM	538	76112	11/12/2020 7:59 PM
5417611411/12/2020 7:56 PM5427610711/12/2020 7:53 PM5437613511/12/2020 7:53 PM5447617911/12/2020 7:52 PM5457610511/12/2020 7:50 PM5467613711/12/2020 7:50 PM5477613711/12/2020 7:50 PM5487610811/12/2020 7:49 PM5507611811/12/2020 7:47 PM5517505011/12/2020 7:47 PM5527611611/12/2020 7:46 PM553760811/12/2020 7:46 PM5547608211/12/2020 7:45 PM5557605211/12/2020 7:45 PM5567612611/12/2020 7:45 PM5577601611/12/2020 7:45 PM5587610311/12/2020 7:45 PM5597602011/12/2020 7:43 PM5507610811/12/2020 7:42 PM5517602011/12/2020 7:42 PM5527610811/12/2020 7:42 PM5537602011/12/2020 7:42 PM5547610811/12/2020 7:42 PM5557610811/12/2020 7:42 PM5567610811/12/2020 7:42 PM5517612611/12/2020 7:42 PM5527610811/12/2020 7:42 PM5537602011/12/2020 7:42 PM5547610811/12/2020 7:42 PM5557610811/12/2020 7:42 PM5567610811/12/2020 7:42 PM5517610711/12/2020 7:42 PM5527610711/12/2020 7:42 PM <td>539</td> <td>76108</td> <td>11/12/2020 7:59 PM</td>	539	76108	11/12/2020 7:59 PM
5427610711/12/2020 7:53 PM5437613511/12/2020 7:53 PM5447617911/12/2020 7:52 PM5457610511/12/2020 7:51 PM5467613711/12/2020 7:50 PM5477613711/12/2020 7:50 PM5487610811/12/2020 7:49 PM5497610911/12/2020 7:47 PM5507611811/12/2020 7:46 PM5527611611/12/2020 7:46 PM5537600811/12/2020 7:45 PM5547608211/12/2020 7:45 PM5557665211/12/2020 7:45 PM5567612611/12/2020 7:45 PM5577601611/12/2020 7:45 PM5587600811/12/2020 7:45 PM5597602011/12/2020 7:45 PM5597601311/12/2020 7:42 PM5597602011/12/2020 7:42 PM5507610811/12/2020 7:42 PM5517652761035527610311/12/2020 7:42 PM5507610811/12/2020 7:42 PM5507610811/12/2020 7:42 PM5507610811/12/2020 7:42 PM5517610211/12/2020 7:42 PM5527610311/12/2020 7:42 PM5537602011/12/2020 7:42 PM5547610811/12/2020 7:42 PM5557610811/12/2020 7:42 PM5507610811/12/2020 7:42 PM5517617911/12/2020 7:42 PM5527610711/12/2020 7:42 PM <t< td=""><td>540</td><td>76107</td><td>11/12/2020 7:57 PM</td></t<>	540	76107	11/12/2020 7:57 PM
5437613511/12/2020 7:53 PM5447617911/12/2020 7:52 PM5457610511/12/2020 7:51 PM5467613711/12/2020 7:50 PM5477613711/12/2020 7:50 PM5487610811/12/2020 7:49 PM5497610911/12/2020 7:47 PM5507611811/12/2020 7:46 PM5517505011/12/2020 7:46 PM5527611611/12/2020 7:46 PM5537600811/12/2020 7:45 PM5547608211/12/2020 7:45 PM5557605211/12/2020 7:45 PM5567612611/12/2020 7:43 PM5587610311/12/2020 7:43 PM5597602011/12/2020 7:43 PM5597602011/12/2020 7:42 PM5617617911/12/2020 7:42 PM5627610711/12/2020 7:42 PM	541	76114	11/12/2020 7:56 PM
5447617911/12/2020 7:52 PM5457610511/12/2020 7:51 PM5467613711/12/2020 7:50 PM5477613711/12/2020 7:50 PM5487610811/12/2020 7:47 PM5497610911/12/2020 7:47 PM5507611811/12/2020 7:47 PM5517505011/12/2020 7:46 PM5527611611/12/2020 7:46 PM5537600811/12/2020 7:46 PM5547608211/12/2020 7:45 PM5557605211/12/2020 7:45 PM5567612611/12/2020 7:45 PM5577601611/12/2020 7:43 PM5587610311/12/2020 7:43 PM5597602011/12/2020 7:42 PM5617617911/12/2020 7:42 PM5627610711/12/2020 7:42 PM	542	76107	11/12/2020 7:53 PM
5457610511/12/2020 7:51 PM5467613711/12/2020 7:50 PM5477613711/12/2020 7:50 PM5487610811/12/2020 7:49 PM5497610911/12/2020 7:47 PM5507611811/12/2020 7:47 PM5517505011/12/2020 7:46 PM5527611611/12/2020 7:46 PM5537600811/12/2020 7:46 PM5547608211/12/2020 7:45 PM5557605211/12/2020 7:45 PM5567612611/12/2020 7:45 PM5577601611/12/2020 7:43 PM5587610311/12/2020 7:43 PM5597602011/12/2020 7:43 PM5607610811/12/2020 7:42 PM5617617911/12/2020 7:42 PM5627610711/12/2020 7:42 PM	543	76135	11/12/2020 7:53 PM
5467613711/12/2020 7:50 PM5477613711/12/2020 7:50 PM5487610811/12/2020 7:49 PM5497610911/12/2020 7:47 PM5507611811/12/2020 7:47 PM5517505011/12/2020 7:46 PM5527611611/12/2020 7:46 PM5537600811/12/2020 7:46 PM5547608211/12/2020 7:45 PM5557605211/12/2020 7:45 PM5567612611/12/2020 7:45 PM5577601611/12/2020 7:43 PM5587610311/12/2020 7:43 PM5597602011/12/2020 7:43 PM5607610811/12/2020 7:42 PM5617617911/12/2020 7:42 PM5627610711/12/2020 7:42 PM	544	76179	11/12/2020 7:52 PM
5477613711/12/2020 7:50 PM5487610811/12/2020 7:49 PM5497610911/12/2020 7:47 PM5507611811/12/2020 7:47 PM5517505011/12/2020 7:46 PM5527611611/12/2020 7:46 PM5537600811/12/2020 7:46 PM5547608211/12/2020 7:45 PM5557605211/12/2020 7:45 PM5567612611/12/2020 7:45 PM5577601611/12/2020 7:43 PM5597602011/12/2020 7:43 PM5607610811/12/2020 7:42 PM5617617911/12/2020 7:42 PM5627610711/12/2020 7:42 PM	545	76105	11/12/2020 7:51 PM
5487610811/12/2020 7:49 PM5497610911/12/2020 7:47 PM5507611811/12/2020 7:47 PM5517505011/12/2020 7:46 PM5527611611/12/2020 7:46 PM5537600811/12/2020 7:46 PM5547608211/12/2020 7:45 PM5557605211/12/2020 7:45 PM5567612611/12/2020 7:45 PM5577601611/12/2020 7:45 PM5587610311/12/2020 7:43 PM5597602011/12/2020 7:43 PM5607610811/12/2020 7:42 PM5617617911/12/2020 7:42 PM5627610711/12/2020 7:42 PM	546	76137	11/12/2020 7:50 PM
5497610911/12/2020 7:47 PM5507611811/12/2020 7:47 PM5517505011/12/2020 7:46 PM5527611611/12/2020 7:46 PM5537600811/12/2020 7:46 PM5547608211/12/2020 7:45 PM5557605211/12/2020 7:45 PM5567612611/12/2020 7:45 PM5577601611/12/2020 7:45 PM5587610311/12/2020 7:43 PM5597602011/12/2020 7:43 PM5607610811/12/2020 7:42 PM5617617911/12/2020 7:42 PM5627610711/12/2020 7:42 PM	547	76137	11/12/2020 7:50 PM
5507611811/12/2020 7:47 PM5517505011/12/2020 7:46 PM5527611611/12/2020 7:46 PM5537600811/12/2020 7:46 PM5547608211/12/2020 7:45 PM5557605211/12/2020 7:45 PM5567612611/12/2020 7:45 PM5577601611/12/2020 7:45 PM5587610311/12/2020 7:43 PM5597602011/12/2020 7:43 PM5607610811/12/2020 7:42 PM5617617911/12/2020 7:42 PM5627610711/12/2020 7:42 PM	548	76108	11/12/2020 7:49 PM
5517505011/12/2020 7:46 PM5527611611/12/2020 7:46 PM5537600811/12/2020 7:46 PM5547608211/12/2020 7:45 PM5557605211/12/2020 7:45 PM5567612611/12/2020 7:45 PM5577601611/12/2020 7:45 PM5587610311/12/2020 7:43 PM5597602011/12/2020 7:43 PM5607610811/12/2020 7:43 PM5617617911/12/2020 7:42 PM5627610711/12/2020 7:42 PM	549	76109	11/12/2020 7:47 PM
5527611611/12/2020 7:46 PM5537600811/12/2020 7:45 PM5547608211/12/2020 7:45 PM5557605211/12/2020 7:45 PM5567612611/12/2020 7:45 PM5577601611/12/2020 7:44 PM5587610311/12/2020 7:43 PM5597602011/12/2020 7:43 PM5607610811/12/2020 7:42 PM5617617911/12/2020 7:42 PM5627610711/12/2020 7:42 PM	550	76118	11/12/2020 7:47 PM
5537600811/12/2020 7:46 PM5547608211/12/2020 7:45 PM5557605211/12/2020 7:45 PM5567612611/12/2020 7:45 PM5577601611/12/2020 7:44 PM5587610311/12/2020 7:43 PM5597602011/12/2020 7:43 PM5607610811/12/2020 7:42 PM5617617911/12/2020 7:42 PM5627610711/12/2020 7:42 PM	551	75050	11/12/2020 7:46 PM
5547608211/12/2020 7:45 PM5557605211/12/2020 7:45 PM5567612611/12/2020 7:45 PM5577601611/12/2020 7:44 PM5587610311/12/2020 7:43 PM5597602011/12/2020 7:43 PM5607610811/12/2020 7:42 PM5617617911/12/2020 7:42 PM5627610711/12/2020 7:42 PM	552	76116	11/12/2020 7:46 PM
5557605211/12/2020 7:45 PM5567612611/12/2020 7:45 PM5577601611/12/2020 7:44 PM5587610311/12/2020 7:43 PM5597602011/12/2020 7:43 PM5607610811/12/2020 7:42 PM5617617911/12/2020 7:42 PM5627610711/12/2020 7:42 PM	553	76008	11/12/2020 7:46 PM
5567612611/12/2020 7:45 PM5577601611/12/2020 7:44 PM5587610311/12/2020 7:43 PM5597602011/12/2020 7:43 PM5607610811/12/2020 7:42 PM5617617911/12/2020 7:42 PM5627610711/12/2020 7:42 PM	554	76082	11/12/2020 7:45 PM
5577601611/12/2020 7:44 PM5587610311/12/2020 7:43 PM5597602011/12/2020 7:43 PM5607610811/12/2020 7:42 PM5617617911/12/2020 7:42 PM5627610711/12/2020 7:42 PM	555	76052	11/12/2020 7:45 PM
558 76103 11/12/2020 7:43 PM 559 76020 11/12/2020 7:43 PM 560 76108 11/12/2020 7:42 PM 561 76179 11/12/2020 7:42 PM 562 76107 11/12/2020 7:42 PM	556	76126	11/12/2020 7:45 PM
559 76020 11/12/2020 7:43 PM 560 76108 11/12/2020 7:42 PM 561 76179 11/12/2020 7:42 PM 562 76107 11/12/2020 7:42 PM	557	76016	11/12/2020 7:44 PM
560 76108 11/12/2020 7:42 PM 561 76179 11/12/2020 7:42 PM 562 76107 11/12/2020 7:42 PM	558	76103	11/12/2020 7:43 PM
561 76179 11/12/2020 7:42 PM 562 76107 11/12/2020 7:42 PM	559	76020	11/12/2020 7:43 PM
562 76107 11/12/2020 7:42 PM	560	76108	11/12/2020 7:42 PM
	561	76179	11/12/2020 7:42 PM
563 76016 11/12/2020 7:42 PM	562	76107	11/12/2020 7:42 PM
	563	76016	11/12/2020 7:42 PM
564 76020 11/12/2020 7:41 PM	564	76020	11/12/2020 7:41 PM
565 76108 11/12/2020 7:40 PM	565	76108	11/12/2020 7:40 PM

567 76108 11/12/2020 7:39 PM 568 76180 11/12/2020 7:37 PM 569 76052 11/12/2020 7:37 PM 570 76108 11/12/2020 7:37 PM 571 76107 11/12/2020 7:37 PM 572 76135 11/12/2020 7:37 PM 573 76012 11/12/2020 7:33 PM 574 76116 11/12/2020 7:33 PM 575 76116 11/12/2020 7:33 PM 576 76133 11/12/2020 7:33 PM 577 76020 11/12/2020 7:31 PM 578 76133 11/12/2020 7:31 PM 579 76137 11/12/2020 7:31 PM 579 76137 11/12/2020 7:31 PM 580 76108 11/12/2020 7:30 PM 581 76107 11/12/2020 7:30 PM 582 76020 11/12/2020 7:30 PM 583 76107 11/12/2020 7:30 PM 584 76020 11/12/2020 7:30 PM 585 76020 11/12/2020 7:28 PM 586 76117 11/12/2020 7:28 PM 587 76137 11/12/2020 7:28 PM <th>566</th> <th>76087</th> <th>11/12/2020 7:39 PM</th>	566	76087	11/12/2020 7:39 PM
569 76052 11/12/2020 7:37 PM 570 76108 11/12/2020 7:37 PM 571 76107 11/12/2020 7:35 PM 572 76135 11/12/2020 7:35 PM 573 76012 11/12/2020 7:33 PM 574 76111 11/12/2020 7:33 PM 575 76116 11/12/2020 7:33 PM 576 7619 11/12/2020 7:33 PM 577 76020 11/12/2020 7:31 PM 578 7613 11/12/2020 7:31 PM 579 76179 11/12/2020 7:31 PM 579 76179 11/12/2020 7:31 PM 580 76108 11/12/2020 7:30 PM 581 76107 11/12/2020 7:30 PM 582 76020 11/12/2020 7:20 PM 584 76103 11/12/2020 7:20 PM 585 7618 11/12/2020 7:28 PM 585 76052 11/12/2020 7:28 PM 586 7613 11/12/2020 7:26 PM 587 7613 11/12/2020 7:26 PM 588 76179 11/1	567	76108	11/12/2020 7:39 PM
570 76108 11/12/2020 7:37 PM 571 76107 11/12/2020 7:35 PM 572 76135 11/12/2020 7:35 PM 573 76012 11/12/2020 7:33 PM 574 76111 11/12/2020 7:33 PM 575 76116 11/12/2020 7:33 PM 576 7619 11/12/2020 7:33 PM 577 76020 11/12/2020 7:31 PM 578 76133 11/12/2020 7:31 PM 579 76179 11/12/2020 7:31 PM 578 76133 11/12/2020 7:31 PM 579 76179 11/12/2020 7:31 PM 580 76108 11/12/2020 7:30 PM 581 76107 11/12/2020 7:30 PM 582 76020 11/12/2020 7:30 PM 583 76123 11/12/2020 7:30 PM 584 76020 11/12/2020 7:30 PM 585 76052 11/12/2020 7:28 PM 586 76137 11/12/2020 7:28 PM 586 76137 11/12/2020 7:26 PM 587 76133	568	76180	11/12/2020 7:38 PM
571 76107 11/12/2020 7:35 PM 572 76135 11/12/2020 7:33 PM 573 76012 11/12/2020 7:33 PM 574 76111 11/12/2020 7:33 PM 575 76146 11/12/2020 7:32 PM 576 7619 11/12/2020 7:32 PM 577 76020 11/12/2020 7:31 PM 578 76133 11/12/2020 7:31 PM 579 76179 11/12/2020 7:31 PM 580 76108 11/12/2020 7:31 PM 581 76107 11/12/2020 7:30 PM 582 76107 11/12/2020 7:30 PM 581 76107 11/12/2020 7:30 PM 582 76020 11/12/2020 7:30 PM 583 76107 11/12/2020 7:30 PM 584 76020 11/12/2020 7:28 PM 585 76052 11/12/2020 7:28 PM 586 76116 11/12/2020 7:26 PM 587 76133 11/12/2020 7:26 PM 588 7619 11/12/2020 7:26 PM 589 76109 11/12/2020 7:26 PM 591 76133 11/12/2020 7:26 PM	569	76052	11/12/2020 7:37 PM
572 76135 11/12/2020 7:35 PM 573 76012 11/12/2020 7:33 PM 574 76111 11/12/2020 7:33 PM 575 76116 11/12/2020 7:33 PM 576 7619 11/12/2020 7:32 PM 577 76020 11/12/2020 7:31 PM 578 76133 11/12/2020 7:31 PM 579 76179 11/12/2020 7:31 PM 580 76108 11/12/2020 7:30 PM 581 76107 11/12/2020 7:30 PM 582 76020 11/12/2020 7:30 PM 583 76108 11/12/2020 7:30 PM 584 76020 11/12/2020 7:30 PM 585 76052 11/12/2020 7:28 PM 584 76020 11/12/2020 7:28 PM 585 76052 11/12/2020 7:28 PM 586 76137 11/12/2020 7:26 PM 587 76137 11/12/2020 7:26 PM 588 7619 11/12/2020 7:26 PM 591 76133 11/12/2020 7:26 PM 592 76021 1	570	76108	11/12/2020 7:37 PM
573 76012 11/12/2020 7:33 PM 574 76111 11/12/2020 7:33 PM 575 76116 11/12/2020 7:33 PM 576 7619 11/12/2020 7:32 PM 577 76020 11/12/2020 7:31 PM 578 76133 11/12/2020 7:31 PM 579 76179 11/12/2020 7:31 PM 580 76108 11/12/2020 7:30 PM 581 76107 11/12/2020 7:30 PM 582 76020 11/12/2020 7:30 PM 583 76108 11/12/2020 7:30 PM 584 76020 11/12/2020 7:30 PM 585 76020 11/12/2020 7:30 PM 584 76020 11/12/2020 7:30 PM 585 76020 11/12/2020 7:28 PM 586 76123 11/12/2020 7:28 PM 587 76137 11/12/2020 7:26 PM 588 76137 11/12/2020 7:26 PM 589 76133 11/12/2020 7:26 PM 591 76133 11/12/2020 7:26 PM 593 76137	571	76107	11/12/2020 7:35 PM
574 76111 11/12/2020 7:33 PM 575 76116 11/12/2020 7:33 PM 576 7619 11/12/2020 7:32 PM 577 76020 11/12/2020 7:31 PM 578 76133 11/12/2020 7:31 PM 579 76179 11/12/2020 7:30 PM 580 76108 11/12/2020 7:30 PM 581 76107 11/12/2020 7:30 PM 582 76020 11/12/2020 7:30 PM 583 76123 11/12/2020 7:30 PM 584 76020 11/12/2020 7:32 PM 585 76020 11/12/2020 7:32 PM 584 76020 11/12/2020 7:28 PM 585 76052 11/12/2020 7:28 PM 586 7616 11/12/2020 7:26 PM 587 76137 11/12/2020 7:26 PM 588 76179 11/12/2020 7:26 PM 589 76193 11/12/2020 7:26 PM 589 76036 11/12/2020 7:25 PM 590 76036 11/12/2020 7:25 PM 591 76133 11/12/2020 7:23 PM 593 76137 11/12/2020 7:23 PM	572	76135	11/12/2020 7:35 PM
5757611611/12/2020 7:33 PM576761911/12/2020 7:32 PM5777602011/12/2020 7:31 PM5787613311/12/2020 7:31 PM5797617911/12/2020 7:31 PM5807610811/12/2020 7:30 PM5817610711/12/2020 7:30 PM5827602011/12/2020 7:30 PM5837612311/12/2020 7:28 PM5847602011/12/2020 7:28 PM5857605211/12/2020 7:28 PM5867611611/12/2020 7:26 PM5877613711/12/2020 7:26 PM5897610911/12/2020 7:26 PM5907603611/12/200 7:26 PM5917613311/12/200 7:26 PM5927602111/12/200 7:26 PM5937613711/12/200 7:26 PM5947610911/12/200 7:22 PM5957610911/12/200 7:22 PM5947611011/12/200 7:22 PM5957610911/12/200 7:21 PM5967602011/12/200 7:21 PM5957610911/12/200 7:21 PM5967602011/12/200 7:21 PM5977613311/12/200 7:21 PM5987613311/12/200 7:19 PM5977613311/12/200 7:19 PM5987613711/12/200 7:19 PM5987613711/12/200 7:19 PM5987613711/12/200 7:19 PM5997613311/12/200 7:19 PM	573	76012	11/12/2020 7:33 PM
576 7619 11/12/2020 7:32 PM 577 76020 11/12/2020 7:31 PM 578 76133 11/12/2020 7:31 PM 579 76179 11/12/2020 7:31 PM 580 76108 11/12/2020 7:30 PM 581 76107 11/12/2020 7:30 PM 582 76020 11/12/2020 7:30 PM 583 76123 11/12/2020 7:30 PM 584 76020 11/12/2020 7:30 PM 583 76123 11/12/2020 7:30 PM 584 76020 11/12/2020 7:28 PM 585 76052 11/12/2020 7:28 PM 586 76116 11/12/2020 7:26 PM 587 76137 11/12/2020 7:26 PM 588 76179 11/12/2020 7:26 PM 590 76036 11/12/2020 7:26 PM 591 76133 11/12/2020 7:26 PM 592 76021 11/12/2020 7:25 PM 593 76137 11/12/2020 7:28 PM 594 76109 11/12/2020 7:21 PM 595 76109	574	76111	11/12/2020 7:33 PM
5777602011/12/2020 7:31 PM5787613311/12/2020 7:31 PM5797617911/12/2020 7:31 PM5807610811/12/2020 7:30 PM5817610711/12/2020 7:30 PM5827602011/12/2020 7:28 PM5837612311/12/2020 7:28 PM5847602011/12/2020 7:28 PM5857605211/12/2020 7:28 PM5867611611/12/2020 7:28 PM5877613711/12/2020 7:26 PM5887617911/12/2020 7:26 PM5897610911/12/2020 7:26 PM5917613311/12/2020 7:26 PM5927602111/12/2020 7:28 PM5937613711/12/2020 7:28 PM5947610911/12/2020 7:28 PM5957610911/12/2020 7:21 PM5967610911/12/2020 7:21 PM5977613311/12/2020 7:21 PM5987610911/12/2020 7:21 PM5957610911/12/2020 7:21 PM5967602011/12/2020 7:11 PM5977613311/12/2020 7:19 PM5987610911/12/2020 7:19 PM5977613311/12/2020 7:19 PM5987613711/12/2020 7:19 PM </td <td>575</td> <td>76116</td> <td>11/12/2020 7:33 PM</td>	575	76116	11/12/2020 7:33 PM
5787613311/12/2020 7:31 PM5797617911/12/2020 7:30 PM5807610811/12/2020 7:30 PM5817610711/12/2020 7:30 PM5827602011/12/2020 7:28 PM5837612311/12/2020 7:28 PM5847602011/12/2020 7:28 PM5857605211/12/2020 7:28 PM5867611611/12/2020 7:26 PM5877613711/12/2020 7:26 PM5887617911/12/2020 7:26 PM5897610911/12/2020 7:26 PM5917613311/12/2020 7:26 PM5927602111/12/2020 7:26 PM5937613711/12/2020 7:26 PM5947610911/12/2020 7:28 PM5957610911/12/2020 7:28 PM5947611011/12/2020 7:28 PM5957610911/12/2020 7:28 PM5967602011/12/2020 7:26 PM5977613311/12/2020 7:26 PM5987610911/12/2020 7:26 PM5957610911/12/2020 7:21 PM5967602011/12/2020 7:21 PM5977613311/12/2020 7:21 PM5987613711/12/2020 7:11 PM5987613711/12/2020 7:11 PM5987613711/12/2020 7:19 PM5987613711/12/2020 7:19 PM5987613711/12/2020 7:19 PM5987613711/12/2020 7:16 PM	576	7619	11/12/2020 7:32 PM
5797617911/12/2020 7:31 PM5807610811/12/2020 7:30 PM5817610711/12/2020 7:30 PM5827602011/12/2020 7:28 PM5837612311/12/2020 7:28 PM5847602011/12/2020 7:28 PM5857605211/12/2020 7:28 PM5867611611/12/2020 7:27 PM5867613711/12/2020 7:26 PM5877613711/12/2020 7:26 PM5897610911/12/2020 7:26 PM5917613311/12/2020 7:25 PM5927602111/12/2020 7:25 PM5937613711/12/2020 7:23 PM5947611011/12/2020 7:21 PM5957610911/12/2020 7:21 PM5967602011/12/2020 7:21 PM5977613311/12/2020 7:21 PM5987613711/12/2020 7:21 PM5987613311/12/2020 7:21 PM5967602011/12/2020 7:21 PM5977613311/12/2020 7:21 PM5987613711/12/2020 7:21 PM5987613311/12/2020 7:21 PM5987613311/12/2020 7:11 PM5977613311/12/2020 7:11 PM5987613711/12/2020 7:16 PM	577	76020	11/12/2020 7:31 PM
580 76108 11/12/2020 7:30 PM 581 76107 11/12/2020 7:30 PM 582 76020 11/12/2020 7:28 PM 583 76123 11/12/2020 7:28 PM 584 76020 11/12/2020 7:28 PM 585 76052 11/12/2020 7:28 PM 586 76116 11/12/2020 7:27 PM 586 76137 11/12/2020 7:26 PM 587 76137 11/12/2020 7:26 PM 588 76179 11/12/2020 7:26 PM 589 76109 11/12/2020 7:26 PM 590 76036 11/12/2020 7:26 PM 591 76133 11/12/2020 7:26 PM 592 76021 11/12/2020 7:25 PM 593 76137 11/12/2020 7:23 PM 594 76110 11/12/2020 7:21 PM 595 76109 11/12/2020 7:21 PM 596 76020 11/12/2020 7:19 PM 597 76133 11/12/2020 7:19 PM 598 76133 11/12/2020 7:19 PM 596 76020 <td< td=""><td>578</td><td>76133</td><td>11/12/2020 7:31 PM</td></td<>	578	76133	11/12/2020 7:31 PM
581 76107 11/12/2020 7:30 PM 582 76020 11/12/2020 7:28 PM 583 76123 11/12/2020 7:28 PM 584 76020 11/12/2020 7:28 PM 585 76052 11/12/2020 7:27 PM 586 76116 11/12/2020 7:26 PM 587 76137 11/12/2020 7:26 PM 588 76179 11/12/2020 7:26 PM 589 76109 11/12/2020 7:26 PM 590 76036 11/12/2020 7:26 PM 591 76133 11/12/2020 7:26 PM 592 76021 11/12/2020 7:26 PM 593 76137 11/12/2020 7:26 PM 594 7613 11/12/2020 7:26 PM 595 76020 11/12/2020 7:25 PM 594 7613 11/12/2020 7:23 PM 595 76109 11/12/2020 7:21 PM 596 76020 11/12/2020 7:21 PM 596 76020 11/12/2020 7:19 PM 597 76133 11/12/2020 7:19 PM 598 76137 11/12/2020 7:19 PM 596 76020 11/12/2020 7:19 PM	579	76179	11/12/2020 7:31 PM
5827602011/12/2020 7:28 PM5837612311/12/2020 7:28 PM5847602011/12/2020 7:28 PM5857605211/12/2020 7:27 PM5867611611/12/2020 7:26 PM5877613711/12/2020 7:26 PM5887617911/12/2020 7:26 PM5897610911/12/2020 7:26 PM5907603611/12/2020 7:26 PM5917613311/12/2020 7:26 PM5927602111/12/2020 7:25 PM5937613711/12/2020 7:23 PM5947610911/12/2020 7:21 PM5957610911/12/2020 7:21 PM5967602011/12/2020 7:19 PM5977613311/12/2020 7:19 PM5987613711/12/2020 7:19 PM	580	76108	11/12/2020 7:30 PM
5837612311/12/2020 7:28 PM5847602011/12/2020 7:28 PM5857605211/12/2020 7:27 PM5867611611/12/2020 7:26 PM5877613711/12/2020 7:26 PM5887617911/12/2020 7:26 PM5897610911/12/2020 7:26 PM5907603611/12/2020 7:26 PM5917613311/12/2020 7:25 PM5927602111/12/2020 7:23 PM5937613711/12/2020 7:23 PM5947610911/12/2020 7:21 PM5957602011/12/2020 7:21 PM5967602011/12/2020 7:19 PM5977613311/12/2020 7:19 PM5987613711/12/2020 7:19 PM	581	76107	11/12/2020 7:30 PM
5847602011/12/2020 7:28 PM5857605211/12/2020 7:27 PM5867611611/12/2020 7:26 PM5877613711/12/2020 7:26 PM5887617911/12/2020 7:26 PM5897610911/12/2020 7:26 PM5907603611/12/2020 7:26 PM5917613311/12/2020 7:25 PM5927602111/12/2020 7:23 PM5937613711/12/2020 7:23 PM5947610911/12/2020 7:21 PM5957610911/12/2020 7:21 PM5967602011/12/2020 7:11 PM5977613311/12/2020 7:19 PM5987613711/12/2020 7:19 PM	582	76020	11/12/2020 7:28 PM
5857605211/12/2020 7:27 PM5867611611/12/2020 7:26 PM5877613711/12/2020 7:26 PM5887617911/12/2020 7:26 PM5897610911/12/2020 7:26 PM5907603611/12/2020 7:26 PM5917613311/12/2020 7:25 PM5927602111/12/2020 7:23 PM5937613711/12/2020 7:23 PM5947611011/12/2020 7:21 PM5957602011/12/2020 7:21 PM5967602011/12/2020 7:19 PM5977613311/12/2020 7:19 PM5987613711/12/2020 7:16 PM	583	76123	11/12/2020 7:28 PM
5867611611/12/2020 7:26 PM5877613711/12/2020 7:26 PM5887617911/12/2020 7:26 PM5897610911/12/2020 7:26 PM5907603611/12/2020 7:26 PM5917613311/12/2020 7:25 PM5927602111/12/2020 7:23 PM5937613711/12/2020 7:23 PM5947610011/12/2020 7:21 PM5957610911/12/2020 7:21 PM5967602011/12/2020 7:21 PM5977613311/12/2020 7:19 PM5987613711/12/2020 7:19 PM	584	76020	11/12/2020 7:28 PM
5877613711/12/2020 7:26 PM5887617911/12/2020 7:26 PM5897610911/12/2020 7:26 PM5907603611/12/2020 7:26 PM5917613311/12/2020 7:25 PM5927602111/12/2020 7:23 PM5937613711/12/2020 7:23 PM5947611011/12/2020 7:21 PM5957610911/12/2020 7:21 PM5967602011/12/2020 7:21 PM5977613311/12/2020 7:19 PM5987613711/12/2020 7:19 PM	585	76052	11/12/2020 7:27 PM
5887617911/12/2020 7:26 PM5897610911/12/2020 7:26 PM5907603611/12/2020 7:26 PM5917613311/12/2020 7:25 PM5927602111/12/2020 7:23 PM5937613711/12/2020 7:23 PM5947611011/12/2020 7:21 PM5957602011/12/2020 7:21 PM5967602011/12/2020 7:19 PM5977613311/12/2020 7:19 PM5987613711/12/2020 7:16 PM	586	76116	11/12/2020 7:26 PM
5897610911/12/2020 7:26 PM5907603611/12/2020 7:26 PM5917613311/12/2020 7:25 PM5927602111/12/2020 7:23 PM5937613711/12/2020 7:23 PM5947611011/12/2020 7:21 PM5957610911/12/2020 7:21 PM5967602011/12/2020 7:19 PM5977613311/12/2020 7:19 PM5987613711/12/2020 7:16 PM	587	76137	11/12/2020 7:26 PM
5907603611/12/2020 7:26 PM5917613311/12/2020 7:25 PM5927602111/12/2020 7:23 PM5937613711/12/2020 7:23 PM5947611011/12/2020 7:21 PM5957610911/12/2020 7:21 PM5967602011/12/2020 7:19 PM5977613311/12/2020 7:19 PM5987613711/12/2020 7:16 PM	588	76179	11/12/2020 7:26 PM
5917613311/12/2020 7:25 PM5927602111/12/2020 7:23 PM5937613711/12/2020 7:23 PM5947611011/12/2020 7:21 PM5957610911/12/2020 7:21 PM5967602011/12/2020 7:19 PM5977613311/12/2020 7:19 PM5987613711/12/2020 7:16 PM	589	76109	11/12/2020 7:26 PM
5927602111/12/2020 7:23 PM5937613711/12/2020 7:23 PM5947611011/12/2020 7:21 PM5957610911/12/2020 7:21 PM5967602011/12/2020 7:19 PM5977613311/12/2020 7:19 PM5987613711/12/2020 7:16 PM	590	76036	11/12/2020 7:26 PM
5937613711/12/2020 7:23 PM5947611011/12/2020 7:21 PM5957610911/12/2020 7:21 PM5967602011/12/2020 7:19 PM5977613311/12/2020 7:19 PM5987613711/12/2020 7:16 PM	591	76133	11/12/2020 7:25 PM
594 76110 11/12/2020 7:21 PM 595 76109 11/12/2020 7:21 PM 596 76020 11/12/2020 7:19 PM 597 76133 11/12/2020 7:19 PM 598 76137 11/12/2020 7:16 PM	592	76021	11/12/2020 7:23 PM
595 76109 11/12/2020 7:21 PM 596 76020 11/12/2020 7:19 PM 597 76133 11/12/2020 7:19 PM 598 76137 11/12/2020 7:16 PM	593	76137	11/12/2020 7:23 PM
596 76020 11/12/2020 7:19 PM 597 76133 11/12/2020 7:19 PM 598 76137 11/12/2020 7:16 PM	594	76110	11/12/2020 7:21 PM
597 76133 11/12/2020 7:19 PM 598 76137 11/12/2020 7:16 PM	595	76109	11/12/2020 7:21 PM
598 76137 11/12/2020 7:16 PM	596	76020	11/12/2020 7:19 PM
	597	76133	11/12/2020 7:19 PM
599 76140 11/12/2020 7·16 PM	598	76137	11/12/2020 7:16 PM
	599	76140	11/12/2020 7:16 PM
600 76244 11/12/2020 7:15 PM	600	76244	11/12/2020 7:15 PM
601 76020 11/12/2020 7:15 PM	601	76020	11/12/2020 7:15 PM
602 76110 11/12/2020 7:15 PM	602	76110	11/12/2020 7:15 PM
603 76053 11/12/2020 7:14 PM	603	76053	11/12/2020 7:14 PM

604	76107	11/12/2020 7:14 PM
605	76179-7520	11/12/2020 7:13 PM
606	76114	11/12/2020 7:13 PM
607	76133	11/12/2020 7:13 PM
608	76108	11/12/2020 7:12 PM
609	76108	11/12/2020 7:11 PM
610	76108	11/12/2020 7:11 PM
611	76016	11/12/2020 7:11 PM
612	76135	11/12/2020 7:10 PM
613	76020	11/12/2020 7:10 PM
614	76110	11/12/2020 7:09 PM
615	76028	11/12/2020 7:09 PM
616	76110	11/12/2020 7:09 PM
617	76020	11/12/2020 7:08 PM
618	76087	11/12/2020 7:08 PM
619	76179	11/12/2020 7:08 PM
620	76179	11/12/2020 7:07 PM
621	76109	11/12/2020 7:07 PM
622	76135	11/12/2020 7:06 PM
623	76109	11/12/2020 7:06 PM
624	76182	11/12/2020 7:04 PM
625	76033	11/12/2020 10:17 AM
626	76107	11/12/2020 9:57 AM
627	76112	11/11/2020 3:34 PM
628	76133	11/10/2020 5:15 PM
629	76006	11/9/2020 10:22 AM
630	76053	11/8/2020 8:45 AM
631	76244	11/7/2020 2:43 PM
632	76132	11/6/2020 2:30 PM
633	76108	11/5/2020 10:47 AM
634	76109	11/5/2020 9:30 AM
635	76111	11/4/2020 2:12 PM
636	76177	11/4/2020 12:27 PM
637	76103	11/4/2020 8:48 AM
638	7677	11/4/2020 12:10 AM
639	76107	11/3/2020 4:15 PM
640	76109	11/2/2020 7:15 PM
641	76104	11/2/2020 5:42 PM

642	76103	11/2/2020 1:54 PM
643	76182	11/2/2020 12:36 PM
644	76017	11/2/2020 10:57 AM
645	76112	11/2/2020 10:46 AM
646	76103	11/2/2020 7:50 AM
647	76123	11/2/2020 7:20 AM
648	76128	11/2/2020 5:29 AM
649	76401	11/2/2020 12:02 AM
650	76244	11/1/2020 4:41 PM
651	76103	11/1/2020 4:01 PM
652	76103	11/1/2020 4:01 PM
653	76107	11/1/2020 9:29 AM
654	76107	11/1/2020 8:09 AM
655	76116	11/1/2020 8:09 AM
656	76107	10/31/2020 9:32 PM
657	76262	10/31/2020 9:19 PM
658	76112	10/31/2020 9:07 PM
659	76179	10/31/2020 8:53 PM
660	76112	10/31/2020 8:50 PM
661	76116	10/31/2020 4:50 PM
662	76110	10/31/2020 2:44 PM
663	76244	10/31/2020 1:29 PM
664	76137	10/31/2020 11:56 AM
665	76109	10/31/2020 11:00 AM
666	76110	10/31/2020 7:09 AM
667	76133	10/30/2020 10:29 PM
668	76126	10/30/2020 10:08 PM
669	76123	10/30/2020 7:20 PM
670	76123	10/30/2020 4:33 PM
671	76119	10/30/2020 4:28 PM
672	76106	10/30/2020 3:11 PM
673	76132	10/30/2020 3:08 PM
674	76131	10/30/2020 3:01 PM
675	76247	10/30/2020 2:24 PM
676	76117	10/30/2020 12:37 PM
677	76131	10/30/2020 12:30 PM
678	76102	10/30/2020 12:20 PM
679	76016	10/30/2020 12:04 PM

680 681 682	76109 76116	10/30/2020 10:58 AM 10/30/2020 10:15 AM
	76116	10/30/2020 10:15 AM
682		
	76182	10/30/2020 5:40 AM
683	76126	10/29/2020 10:31 PM
684	76108	10/29/2020 10:11 PM
685	76016	10/29/2020 9:06 PM
686	76116	10/29/2020 8:50 PM
687	76262	10/29/2020 8:34 PM
688	76135	10/29/2020 8:08 PM
689	76120	10/29/2020 7:37 PM
690	76148	10/29/2020 7:16 PM
691	76262	10/29/2020 6:03 PM
692	76131	10/29/2020 6:03 PM
693	76034	10/29/2020 5:15 PM
694	76107	10/29/2020 5:03 PM
695	76111	10/29/2020 5:01 PM
696	76109	10/29/2020 3:44 PM
697	76114	10/29/2020 2:58 PM
698	76132	10/29/2020 1:34 PM
699	76116	10/29/2020 1:10 PM
700	76036	10/29/2020 1:04 PM
701	76109	10/29/2020 1:02 PM
702	76107	10/29/2020 12:48 PM
703	76021	10/29/2020 12:38 PM
704	76107	10/29/2020 12:24 PM
705	76103	10/29/2020 11:55 AM
706	76103	10/29/2020 11:52 AM
707	76133	10/29/2020 11:52 AM
708	76107	10/29/2020 11:50 AM
709	76133	10/29/2020 11:06 AM
710	76107	10/29/2020 10:33 AM
711	76137	10/29/2020 10:00 AM
712	76110	10/29/2020 9:09 AM
713	76116	10/29/2020 8:23 AM
714	76028	10/29/2020 8:15 AM
715	76107	10/29/2020 8:06 AM
	70400	10/20/2020 7:40 414
716	76182	10/29/2020 7:46 AM

718	76244	10/29/2020 7:23 AM
719	76110	10/29/2020 7:03 AM
720	76016	10/29/2020 7:00 AM
721	76110	10/29/2020 6:51 AM
722	76107	10/29/2020 6:49 AM
723	76102	10/29/2020 6:47 AM
724	75228	10/29/2020 6:15 AM
725	76107	10/29/2020 5:35 AM
726	76107	10/29/2020 5:08 AM
727	76103	10/28/2020 10:43 PM
728	76107	10/28/2020 10:31 PM
729	76104	10/28/2020 10:24 PM
730	76080	10/28/2020 9:38 PM
731	75219	10/28/2020 9:15 PM
732	76109	10/28/2020 8:52 PM
733	76109	10/28/2020 8:36 PM
734	76135	10/28/2020 8:23 PM
735	76114	10/28/2020 8:23 PM
736	19075	10/28/2020 8:22 PM
737	76132	10/28/2020 8:11 PM
738	76112	10/28/2020 8:05 PM
739	76126	10/28/2020 7:56 PM
740	76107	10/28/2020 7:50 PM
741	76137	10/28/2020 7:40 PM
742	76131	10/28/2020 7:22 PM
743	76107	10/28/2020 7:22 PM
744	76244	10/28/2020 7:20 PM
745	76006	10/28/2020 7:20 PM
746	76111	10/28/2020 6:59 PM
747	76052	10/28/2020 6:44 PM
748	76132	10/28/2020 6:43 PM
749	76137	10/28/2020 6:42 PM
750	76107	10/28/2020 6:07 PM
751	76036	10/28/2020 6:04 PM
752	76126	10/28/2020 6:02 PM
753	76111	10/28/2020 5:39 PM
	76111 76107	10/28/2020 5:39 PM 10/28/2020 5:34 PM

756	76107	10/28/2020 5:21 PM
757	76133	10/28/2020 4:58 PM
758	76133	10/28/2020 4:01 PM
759	76244	10/28/2020 3:42 PM
760	76116	10/28/2020 3:40 PM
761	76179	10/28/2020 3:28 PM
762	76120	10/28/2020 3:15 PM
763	76112	10/28/2020 3:13 PM
764	76132	10/28/2020 3:05 PM
765	76135	10/28/2020 2:30 PM
766	76112	10/28/2020 2:25 PM
767	76137	10/28/2020 2:24 PM
768	76107	10/28/2020 2:19 PM
769	76155	10/28/2020 2:19 PM
770	76112	10/28/2020 2:18 PM
771	76107	10/28/2020 2:05 PM
772	76126	10/28/2020 1:53 PM
773	76103	10/28/2020 1:44 PM
774	76137	10/28/2020 1:18 PM
775	76109	10/28/2020 1:07 PM
776	76132	10/28/2020 1:01 PM
777	76115	10/28/2020 12:56 PM
778	76103	10/28/2020 12:55 PM
779	76177	10/28/2020 12:51 PM
780	76133	10/28/2020 12:49 PM
781	76179	10/28/2020 12:46 PM
782	76244	10/28/2020 12:06 PM
783	76110	10/28/2020 11:59 AM
784	76110	10/28/2020 11:51 AM
785	76116	10/28/2020 11:33 AM
786	76123	10/28/2020 11:26 AM
787	76008	10/28/2020 11:25 AM
788	76107	10/28/2020 11:07 AM
789	76131	10/28/2020 11:02 AM
790	76107	10/28/2020 10:57 AM
791	76126	10/28/2020 10:53 AM
792	76103	10/28/2020 10:29 AM
793	76244	10/28/2020 10:28 AM

794	76107	10/28/2020 10:18 AM
795	76244	10/28/2020 10:12 AM
796	76131	10/28/2020 10:10 AM
797	76103	10/28/2020 10:06 AM
798	76126	10/28/2020 10:06 AM
799	76108	10/28/2020 10:04 AM
800	76108	10/28/2020 10:00 AM
801	76036	10/28/2020 10:00 AM
802	76131	10/28/2020 9:45 AM
803	76116	10/28/2020 9:39 AM
804	76036	10/28/2020 9:32 AM
805	76107	10/28/2020 9:14 AM
806	76116	10/28/2020 9:10 AM
807	76110	10/28/2020 9:10 AM
808	76120	10/28/2020 8:56 AM
809	76112	10/28/2020 8:54 AM
810	76110	10/28/2020 8:54 AM
811	76112	10/28/2020 8:50 AM
812	76133	10/28/2020 8:45 AM
813	76116	10/28/2020 8:43 AM
814	76109	10/28/2020 8:28 AM
815	76109	10/28/2020 8:28 AM
816	76123	10/28/2020 8:26 AM
817	76108	10/28/2020 8:19 AM
818	76028	10/28/2020 8:12 AM
819	76105	10/28/2020 8:01 AM
820	76109	10/28/2020 7:59 AM
821	76109	10/28/2020 7:57 AM
822	76110	10/28/2020 7:52 AM
823	76137	10/28/2020 7:44 AM
824	76133	10/28/2020 7:39 AM
825	76114	10/28/2020 7:34 AM
826	76103	10/28/2020 7:32 AM
827	76107	10/28/2020 7:29 AM
828	76126	10/28/2020 7:29 AM
829	76126	10/28/2020 7:27 AM
830	76110	10/28/2020 7:19 AM
831	76036	10/28/2020 7:17 AM

832 7679 10/28/2020 7.16 A/M 833 76110 10/28/2020 7.06 A/M 834 76123 10/28/2020 7.06 A/M 835 76123 10/28/2020 7.06 A/M 836 76179 10/28/2020 7.06 A/M 837 76109 10/28/2020 6.57 A/M 838 76123 10/28/2020 6.57 A/M 839 76103 10/28/2020 6.46 A/M 840 76106 10/28/2020 6.38 A/M 841 76108 10/28/2020 6.30 A/M 842 76107 10/28/2020 6.30 A/M 844 76130 10/28/2020 6.30 A/M 845 76108 10/28/2020 6.32 A/M 846 76107 10/28/2020 6.27 A/M 847 76108 10/28/2020 6.27 A/M 848 76107 10/28/2020 6.27 A/M 844 76103 10/28/2020 6.27 A/M 845 76108 10/28/2020 6.27 A/M 846 76107 10/28/2020 6.27 A/M 847 76108 10/28/2020 6.27 A/M 848 76107 10/28/2020 6.27 A/M 849 76107 10			
834 76108 10/28/2020 7.08 AM 835 76123 10/28/2020 6.57 AM 836 7179 10/28/2020 6.57 AM 837 76109 10/28/2020 6.57 AM 838 76123 10/28/2020 6.57 AM 839 76108 10/28/2020 6.51 AM 840 76106 10/28/2020 6.54 AM 841 76108 10/28/2020 6.53 AM 842 76179 10/28/2020 6.57 AM 843 76140 10/28/2020 6.57 AM 844 7108 10/28/2020 6.57 AM 845 76107 10/28/2020 6.57 AM 846 70179 10/28/2020 6.57 AM 847 76108 10/28/2020 6.23 AM 848 76108 10/28/2020 6.23 AM 849 76107 10/28/2020 6.23 AM 849 76108 10/28/2020 6.23 AM 849 76108 10/28/2020 6.23 AM 849 76119 10/28/2020 6.24 AM 849 76119 10/28/2020 6.07 AM 849 76119 10/28/2020 6.07 AM 851 76128 10/28/2020 6.07 AM	832	76079	10/28/2020 7:16 AM
835 76123 10/28/2020 0.57 AM 836 76179 10/28/2020 6.57 AM 837 76109 10/28/2020 6.57 AM 838 76123 10/28/2020 6.57 AM 838 76126 10/28/2020 6.57 AM 839 76106 10/28/2020 6.53 AM 840 76106 10/28/2020 6.38 AM 841 76179 10/28/2020 6.37 AM 842 76179 10/28/2020 6.37 AM 843 76140 10/28/2020 6.37 AM 844 76131 10/28/2020 6.37 AM 845 76108 10/28/2020 6.27 AM 846 76107 10/28/2020 6.27 AM 845 76108 10/28/2020 6.27 AM 846 76107 10/28/2020 6.24 AM 847 76103 10/28/2020 6.24 AM 848 76101 10/28/2020 6.20 AM 849 76124 10/28/2020 6.20 AM 849 76135 10/28/2020 6.20 AM 850 7622 10/28/2020 6.01 AM 851 76135 10/28/2020 6.01 AM 852 76109 10/28/2020 6.01 AM	833	76110	10/28/2020 7:10 AM
836 76179 10/28/2020 6.57 AM 837 76109 10/28/2020 6.57 AM 838 76123 10/28/2020 6.51 AM 839 76106 10/28/2020 6.44 AM 840 76106 10/28/2020 6.33 AM 841 76106 10/28/2020 6.33 AM 842 76179 10/28/2020 6.33 AM 843 76140 10/28/2020 6.33 AM 844 76131 10/28/2020 6.32 AM 845 76107 10/28/2020 6.32 AM 846 76107 10/28/2020 6.22 AM 847 76108 10/28/2020 6.22 AM 848 76109 10/28/2020 6.22 AM 847 76108 10/28/2020 6.20 AM 848 76101 10/28/2020 6.20 AM 849 7624 10/28/2020 6.07 AM 850 7622 10/28/2020 6.04 AM 851 76135 10/28/2020 6.04 AM 852 76109 10/28/2020 6.04 AM 853 76126 10/28/2020 6.04 AM 854 76132 10/28/2020 6.04 AM 855 76107 10/28/2020 5.59 AM	834	76108	10/28/2020 7:08 AM
837 76109 10/28/2020 6:57 AM 838 76123 10/28/2020 6:51 AM 839 76108 10/28/2020 6:46 AM 840 76108 10/28/2020 6:38 AM 841 76108 10/28/2020 6:38 AM 842 76179 10/28/2020 6:33 AM 843 76140 10/28/2020 6:33 AM 844 76131 10/28/2020 6:37 AM 845 76108 10/28/2020 6:37 AM 846 76131 10/28/2020 6:37 AM 847 76130 10/28/2020 6:37 AM 848 76131 10/28/2020 6:37 AM 847 76108 10/28/2020 6:37 AM 848 76109 10/28/2020 6:37 AM 849 76131 10/28/2020 6:37 AM 849 76109 10/28/2020 6:34 AM 840 76109 10/28/2020 6:04 AM 851 76135 10/28/2020 6:04 AM 852 76109 10/28/2020 6:04 AM 853 76126 10/28/2020 6:04 AM 854 76130 10/28/2020 6:54 AM 855 76107 10/28/2020 5:54 AM <td>835</td> <td>76123</td> <td>10/28/2020 7:08 AM</td>	835	76123	10/28/2020 7:08 AM
838 76123 10/28/202 0 6:1A M 839 76108 10/28/202 0 6:4B AM 840 76106 10/28/202 0 6:3B AM 841 76108 10/28/202 0 6:3B AM 842 76179 10/28/202 0 6:3A AM 843 76140 10/28/202 0 6:3A AM 844 76131 10/28/202 0 6:3A AM 845 76108 10/28/202 0 6:3A AM 846 76107 10/28/202 0 6:2A AM 847 76108 10/28/202 0 6:2A AM 848 76109 10/28/202 0 6:2A AM 849 76103 10/28/202 0 6:2A AM 849 76133 10/28/202 0 6:0A AM 849 76134 10/28/202 0 6:0A AM 850 76126 10/28/202 0 6:0A AM 851 76135 10/28/202 0 6:0A AM 852 76109 10/28/202 0 6:0A AM 854 76136 10/28/202 0 6:0A AM 855 76126 10/28/202 0 6:0A AM 856 76126 10/28/202 0 6:0A AM 857 761	836	76179	10/28/2020 6:57 AM
839 76109 10/28/2020 6.48 AM 840 76106 10/28/2020 6.33 AM 841 76108 10/28/2020 6.33 AM 842 76179 10/28/2020 6.33 AM 843 76140 10/28/2020 6.33 AM 844 76131 10/28/2020 6.33 AM 845 76109 10/28/2020 6.27 AM 844 76131 10/28/2020 6.21 AM 845 76107 10/28/2020 6.21 AM 846 76107 10/28/2020 6.20 AM 847 76103 10/28/2020 6.20 AM 848 76119 10/28/2020 6.20 AM 849 7624 10/28/2020 6.01 AM 850 76262 10/28/2020 6.01 AM 851 76136 10/28/2020 6.01 AM 852 76109 10/28/2020 6.01 AM 854 76139 10/28/2020 6.01 AM 855 76137 10/28/2020 6.01 AM 856 76132 10/28/2020 6.01 AM 857 76126 10/28/2020 5.54 AM 858 76130	837	76109	10/28/2020 6:57 AM
840 76106 10/28/202 0.6.48 AM 841 76108 10/28/202 0.6.33 AM 842 76179 10/28/202 0.6.33 AM 843 76140 10/28/202 0.6.33 AM 844 76131 10/28/202 0.6.37 AM 845 76103 10/28/202 0.6.21 AM 846 76107 10/28/202 0.6.21 AM 847 76103 10/28/202 0.6.21 AM 848 76119 10/28/202 0.6.21 AM 847 76133 10/28/202 0.6.21 AM 848 7614 10/28/202 0.6.21 AM 849 76124 10/28/202 0.6.12 AM 849 76126 10/28/202 0.6.12 AM 850 7622 10/28/202 0.6.04 AM 851 76135 10/28/202 0.6.04 AM 852 76109 10/28/202 0.6.04 AM 853 76126 10/28/202 0.6.04 AM 854 76131 10/28/202 0.6.04 AM 855 76107 10/28/202 0.6.04 AM 856 76126 10/28/202 0.5.59 AM 857 7612	838	76123	10/28/2020 6:51 AM
841 76108 10/28/202 6.33 AM 842 76179 10/28/202 6.33 AM 843 76140 10/28/202 6.37 AM 844 76131 10/28/202 6.27 AM 845 76108 10/28/202 6.23 AM 846 76107 10/28/202 6.21 AM 847 76103 10/28/202 6.22 AM 848 76107 10/28/202 6.21 AM 849 7619 10/28/202 6.12 AM 849 7619 10/28/202 6.02 AM 849 7624 10/28/202 6.02 AM 850 76262 10/28/202 6.02 AM 851 76135 10/28/202 6.03 AM 852 76109 10/28/202 6.04 AM 853 76126 10/28/202 6.03 AM 854 76132 10/28/202 0.55 AM 855 76107 10/28/202 0.55 AM 856 76132 10/28/202 0.55 AM 857 76126 10/28/202 0.55 AM 858 76107 10/28/202 0.54 AM 861 76110 10/28/202 0.54 AM 862 76102 10/28/202 0.54 AM	839	76108	10/28/2020 6:48 AM
842 76179 10/28/2020 6.33 AM 843 76140 10/28/2020 6.30 AM 844 76131 10/28/2020 6.27 AM 845 76108 10/28/2020 6.23 AM 846 76107 10/28/2020 6.23 AM 847 76133 10/28/2020 6.23 AM 848 76137 10/28/2020 6.23 AM 848 76133 10/28/2020 6.23 AM 849 76132 10/28/2020 6.20 AM 850 76262 10/28/2020 6.03 AM 851 76135 10/28/2020 6.03 AM 852 76107 10/28/2020 6.33 AM 854 76132 10/28/2020 6.33 AM 855 76167 10/28/2020 6.33 AM 856 76132 10/28/2020 6.33 AM 857 76162 10/28/2020 6.33 AM 858 76107 10/28/2020 5.55 AM 859 7612	840	76106	10/28/2020 6:46 AM
843 76140 10/28/2020 6:30 AM 844 76131 10/28/2020 6:27 AM 845 76108 10/28/2020 6:23 AM 846 76107 10/28/2020 6:21 AM 847 76103 10/28/2020 6:20 AM 848 76119 10/28/2020 6:20 AM 849 7624 10/28/2020 6:00 AM 850 76262 10/28/2020 6:07 AM 851 76135 10/28/2020 6:04 AM 852 7619 10/28/2020 6:04 AM 853 7616 10/28/2020 6:04 AM 854 76135 10/28/2020 6:04 AM 855 7616 10/28/2020 6:04 AM 854 76136 10/28/2020 6:04 AM 855 7616 10/28/2020 6:04 AM 856 76137 10/28/2020 6:04 AM 857 7616 10/28/2020 6:04 AM 858 76107 10/28/2020 5:49 AM 858 76107 10/28/2020 5:49 AM 859 76102 10/28/2020 5:44 AM 861 76102 10/28	841	76108	10/28/2020 6:38 AM
844 76131 10/28/2020 6:27 AM 845 76108 10/28/2020 6:23 AM 846 76107 10/28/2020 6:21 AM 847 76103 10/28/2020 6:20 AM 848 76119 10/28/2020 6:20 AM 849 7624 10/28/2020 6:06 AM 850 76262 10/28/2020 6:07 AM 851 76135 10/28/2020 6:06 AM 852 76109 10/28/2020 6:06 AM 853 76126 10/28/2020 6:01 AM 854 76118 10/28/2020 6:03 AM 855 76107 10/28/2020 6:05 AM 856 76132 10/28/2020 5:59 AM 857 76126 10/28/2020 5:58 AM 858 76109 10/28/2020 5:58 AM 858 76109 10/28/2020 5:58 AM 859 7612 10/28/2020 5:54 AM 850 76102 10/28/2020 5:44 AM 851 76103 10/28/2020 5:54 AM 852 76103 10/28/2020 5:41 AM 853 76102 1	842	76179	10/28/2020 6:33 AM
845 76108 10/28/2020 6:23 AM 846 76107 10/28/2020 6:21 AM 847 76103 10/28/2020 6:20 AM 848 76119 10/28/2020 6:22 AM 849 7624 10/28/2020 6:02 AM 850 76262 10/28/2020 6:07 AM 851 76135 10/28/2020 6:07 AM 852 76109 10/28/2020 6:03 AM 853 76126 10/28/2020 6:03 AM 854 7613 10/28/2020 6:03 AM 855 76167 10/28/2020 6:03 AM 856 76132 10/28/2020 6:03 AM 857 7618 10/28/2020 6:03 AM 858 76107 10/28/2020 6:03 AM 856 76132 10/28/2020 6:03 AM 857 76132 10/28/2020 6:03 AM 858 76107 10/28/2020 5:54 AM 859 76132 10/28/2020 5:54 AM 861 76102 10/28/2020 5:44 AM 862 76102 10/28/2020 5:41 AM 863 76107 10	843	76140	10/28/2020 6:30 AM
846 76107 10/28/2020 6:21 AM 847 76103 10/28/2020 6:22 AM 848 76119 10/28/2020 6:03 AM 849 7624 10/28/2020 6:03 AM 850 76262 10/28/2020 6:07 AM 851 76135 10/28/2020 6:07 AM 852 76109 10/28/2020 6:03 AM 853 76126 10/28/2020 6:03 AM 854 7613 10/28/2020 6:03 AM 855 76167 10/28/2020 6:03 AM 856 76128 10/28/2020 6:03 AM 857 76126 10/28/2020 6:03 AM 858 76107 10/28/2020 5:54 AM 856 76132 10/28/2020 5:54 AM 858 76102 10/28/2020 5:44 AM 861 76110 10/28/2020 5:44 AM 862 76102 10/28/2020 5:41 AM 863 76107 10/28/2020 5:11 AM 864 76103 10/28/2020 5:11 AM 865 7624 10/28/2020 5:11 AM 866 76107 10	844	76131	10/28/2020 6:27 AM
847 76103 10/28/2020 6:20 AM 848 76119 10/28/2020 6:12 AM 849 7624 10/28/2020 6:06 AM 850 76262 10/28/2020 6:07 AM 851 76135 10/28/2020 6:04 AM 853 76160 10/28/2020 6:03 AM 854 76118 10/28/2020 6:03 AM 855 76167 10/28/2020 6:03 AM 856 7617 10/28/2020 6:03 AM 857 76167 10/28/2020 6:03 AM 858 76107 10/28/2020 6:03 AM 856 76132 10/28/2020 6:03 AM 857 76167 10/28/2020 5:59 AM 858 76107 10/28/2020 5:59 AM 859 76132 10/28/2020 5:54 AM 859 7612 10/28/2020 5:44 AM 861 76110 10/28/2020 5:44 AM 862 76102 10/28/2020 5:41 AM 863 76103 10/28/2020 5:17 AM 864 76103 10/28/2020 5:11 AM 865 7624 10/28/2020 5:11 AM 866 76107 10/27/2021 5:57 PM	845	76108	10/28/2020 6:23 AM
448 76119 10/28/202 6:12 AM 849 7624 10/28/2020 6:08 AM 850 76262 10/28/2020 6:07 AM 851 76135 10/28/2020 6:04 AM 852 76109 10/28/2020 6:03 AM 853 76126 10/28/2020 6:03 AM 854 76118 10/28/2020 6:01 AM 855 76107 10/28/2020 6:03 AM 856 76132 10/28/2020 6:03 AM 857 76162 10/28/2020 6:03 AM 858 76107 10/28/2020 6:03 AM 858 76107 10/28/2020 5:59 AM 858 76162 10/28/2020 5:59 AM 858 76107 10/28/2020 5:56 AM 859 76126 10/28/2020 5:54 AM 860 76102 10/28/202 5:44 AM 861 7612 10/28/202 5:44 AM 862 76102 10/28/202 5:41 AM 863 76107 10/28/202 5:17 AM 864 76103 10/28/202 5:11 AM 865 7624 10/28/20	846	76107	10/28/2020 6:21 AM
849 76244 10/28/2020 6:08 AM 850 76262 10/28/2020 6:07 AM 851 76135 10/28/2020 6:06 AM 852 76109 10/28/2020 6:03 AM 853 76126 10/28/2020 6:03 AM 854 76137 10/28/2020 6:04 AM 855 76126 10/28/2020 6:03 AM 854 76138 10/28/2020 6:03 AM 855 76107 10/28/2020 6:04 AM 856 76132 10/28/2020 6:03 AM 857 7616 10/28/2020 6:03 AM 858 76107 10/28/2020 5:59 AM 859 76132 10/28/2020 5:59 AM 859 76129 10/28/2020 5:54 AM 861 76102 10/28/2020 5:44 AM 862 76102 10/28/2020 5:41 AM 863 76107 10/28/2020 5:41 AM 864 76103 10/28/2020 5:11 AM 865 76244 10/27/2020 3:55 PM 866 76107 10/27/2020 3:55 PM 867 76102	847	76103	10/28/2020 6:20 AM
850 76262 10/28/2020 6:07 AM 851 76135 10/28/2020 6:06 AM 852 76109 10/28/2020 6:04 AM 853 76126 10/28/2020 6:03 AM 854 76118 10/28/2020 6:01 AM 855 76107 10/28/2020 5:59 AM 856 76132 10/28/2020 5:59 AM 857 76126 10/28/2020 5:58 AM 858 76107 10/28/2020 5:58 AM 858 76103 10/28/2020 5:56 AM 859 76126 10/28/2020 5:56 AM 859 76120 10/28/2020 5:49 AM 860 76102 10/28/2020 5:49 AM 861 76120 10/28/2020 5:44 AM 862 76102 10/28/2020 5:41 AM 863 76107 10/28/2020 5:41 AM 864 76103 10/28/2020 5:11 AM 865 76244 10/28/2020 5:11 AM 866 76107 10/27/2020 3:55 PM 866 76102 10/27/2020 3:55 PM 866 76102 <td< td=""><td>848</td><td>76119</td><td>10/28/2020 6:12 AM</td></td<>	848	76119	10/28/2020 6:12 AM
851 76135 10/28/2020 6:06 AM 852 76109 10/28/2020 6:04 AM 853 76126 10/28/2020 6:03 AM 854 76118 10/28/2020 6:04 AM 855 76107 10/28/2020 6:04 AM 856 76118 10/28/2020 6:05 AM 857 76107 10/28/2020 5:59 AM 858 76132 10/28/2020 5:59 AM 857 76126 10/28/2020 5:58 AM 858 76109 10/28/2020 5:58 AM 859 76123 10/28/2020 5:58 AM 860 76102 10/28/2020 5:48 AM 861 76120 10/28/2020 5:48 AM 862 76102 10/28/2020 5:41 AM 863 76102 10/28/2020 5:41 AM 864 76103 10/28/2020 5:11 AM 865 7624 10/28/2020 5:11 AM 866 76102 10/27/2020 3:55 PM 866 76102 10/27/2020 3:55 PM 867 76102 10/28/2020 5:11 AM 866 76102	849	76244	10/28/2020 6:08 AM
852 76109 10/28/2020 6:04 AM 853 76126 10/28/2020 6:03 AM 854 76118 10/28/2020 6:01 AM 855 76107 10/28/2020 5:59 AM 856 76132 10/28/2020 5:59 AM 857 76126 10/28/2020 5:59 AM 858 76109 10/28/2020 5:58 AM 859 76123 10/28/2020 5:56 AM 859 76120 10/28/2020 5:56 AM 860 76110 10/28/2020 5:48 AM 861 76110 10/28/2020 5:48 AM 862 76102 10/28/2020 5:41 AM 863 76102 10/28/2020 5:41 AM 864 76103 10/28/2020 5:14 AM 865 76244 10/28/2020 5:11 AM 866 76107 10/28/2020 5:11 AM 866 76107 10/27/2020 3:55 PM 867 76102 10/27/2020 3:55 PM 866 76107 10/27/2020 3:55 PM 867 76102 10/27/2020 3:55 PM 868 76102 <td< td=""><td>850</td><td>76262</td><td>10/28/2020 6:07 AM</td></td<>	850	76262	10/28/2020 6:07 AM
853 76126 10/28/2020 6:03 AM 854 76118 10/28/2020 6:01 AM 855 76107 10/28/2020 5:59 AM 856 76132 10/28/2020 5:59 AM 857 76162 10/28/2020 5:59 AM 858 76109 10/28/2020 5:56 AM 859 76103 10/28/2020 5:49 AM 860 76103 10/28/2020 5:48 AM 861 76110 10/28/2020 5:46 AM 862 76102 10/28/2020 5:41 AM 863 76103 10/28/2020 5:41 AM 864 76103 10/28/2020 5:11 AM 865 76244 10/28/2020 5:11 AM 866 76107 10/27/2020 3:55 PM 867 76102 10/27/2020 3:55 PM 867 76102 10/27/2020 3:55 PM 867 76102 10/27/2020 12:52 PM 868 76109 10/27/2020 12:52 PM	851	76135	10/28/2020 6:06 AM
854 76118 10/28/2020 6:01 AM 855 76107 10/28/2020 5:59 AM 856 76132 10/28/2020 5:59 AM 857 76126 10/28/2020 5:58 AM 858 76109 10/28/2020 5:56 AM 859 76123 10/28/2020 5:56 AM 860 76110 10/28/2020 5:46 AM 861 76112 10/28/2020 5:46 AM 862 76102 10/28/2020 5:41 AM 863 76107 10/28/2020 5:41 AM 864 76103 10/28/2020 5:41 AM 865 76244 10/28/2020 5:11 AM 865 76244 10/28/2020 5:11 AM 866 76107 10/28/2020 5:12 AM 867 76102 10/28/2020 5:11 AM 867 76102 10/28/2020 5:12 AM 868 76102 10/27/2020 12:52 PM 868 76102 10/27/2020 12:52 PM	852	76109	10/28/2020 6:04 AM
855 76107 10/28/2020 5:59 AM 856 76132 10/28/2020 5:59 AM 857 76126 10/28/2020 5:58 AM 858 76109 10/28/2020 5:56 AM 859 76123 10/28/2020 5:49 AM 860 76110 10/28/2020 5:49 AM 861 76112 10/28/2020 5:46 AM 862 76102 10/28/2020 5:41 AM 863 76107 10/28/2020 5:41 AM 864 76103 10/28/2020 5:41 AM 865 76244 10/28/2020 5:11 AM 866 76107 10/28/2020 5:50 AM 867 76102 10/28/2020 5:11 AM 868 76102 10/27/2020 12:52 PM 868 76109 10/27/2020 12:52 PM	853	76126	10/28/2020 6:03 AM
856 76132 10/28/2020 5:59 AM 857 76126 10/28/2020 5:58 AM 858 76109 10/28/2020 5:56 AM 859 76123 10/28/2020 5:49 AM 860 76110 10/28/2020 5:48 AM 861 76112 10/28/2020 5:46 AM 862 76102 10/28/2020 5:41 AM 863 76107 10/28/2020 5:41 AM 864 76103 10/28/2020 5:17 AM 865 76244 10/28/2020 5:11 AM 866 76107 10/27/2020 3:55 PM 867 76102 10/27/2020 3:55 PM 868 76109 10/27/2020 12:52 PM	854	76118	10/28/2020 6:01 AM
857 76126 10/28/2020 5:58 AM 858 76109 10/28/2020 5:56 AM 859 76123 10/28/2020 5:49 AM 860 76110 10/28/2020 5:48 AM 861 76112 10/28/2020 5:46 AM 862 76102 10/28/2020 5:41 AM 863 76107 10/28/2020 5:41 AM 864 76103 10/28/2020 5:17 AM 865 76244 10/28/2020 5:11 AM 866 76107 10/28/2020 5:11 AM 867 76102 10/27/2020 3:55 PM 867 76102 10/27/2020 3:55 PM 868 76109 10/27/2020 12:52 PM	855	76107	10/28/2020 5:59 AM
8587610910/28/2020 5:56 AM8597612310/28/2020 5:49 AM8607611010/28/2020 5:48 AM8617611210/28/2020 5:46 AM8627610210/28/2020 5:41 AM8637610710/28/2020 5:41 AM8647610310/28/2020 5:17 AM8657624410/28/2020 5:11 AM8667610710/28/2020 5:11 AM8677610210/27/2020 12:52 PM8687610910/27/2020 12:44 PM	856	76132	10/28/2020 5:59 AM
859 76123 10/28/2020 5:49 AM 860 76110 10/28/2020 5:48 AM 861 76112 10/28/2020 5:46 AM 862 76102 10/28/2020 5:41 AM 863 76107 10/28/2020 5:41 AM 864 76103 10/28/2020 5:17 AM 865 76244 10/28/2020 5:11 AM 866 76107 10/28/2020 5:11 AM 867 76102 10/27/2020 3:55 PM 867 76102 10/27/2020 12:52 PM 868 76109 10/27/2020 12:44 PM	857	76126	10/28/2020 5:58 AM
860 76110 10/28/2020 5:48 AM 861 76112 10/28/2020 5:46 AM 862 76102 10/28/2020 5:41 AM 863 76107 10/28/2020 5:41 AM 864 76103 10/28/2020 5:17 AM 865 76244 10/28/2020 5:11 AM 866 76107 10/27/2020 3:55 PM 867 76102 10/27/2020 12:52 PM 868 76109 10/27/2020 12:44 PM	858	76109	10/28/2020 5:56 AM
861 76112 10/28/2020 5:46 AM 862 76102 10/28/2020 5:41 AM 863 76107 10/28/2020 5:41 AM 864 76103 10/28/2020 5:17 AM 865 76244 10/28/2020 5:11 AM 866 76107 10/28/2020 5:11 AM 867 76102 10/27/2020 3:55 PM 867 76102 10/27/2020 12:52 PM 868 76109 10/27/2020 12:44 PM	859	76123	10/28/2020 5:49 AM
862 76102 10/28/2020 5:41 AM 863 76107 10/28/2020 5:41 AM 864 76103 10/28/2020 5:17 AM 865 76244 10/28/2020 5:11 AM 866 76107 10/27/2020 3:55 PM 867 76102 10/27/2020 12:52 PM 868 76109 10/27/2020 12:52 PM	860	76110	10/28/2020 5:48 AM
863 76107 10/28/2020 5:41 AM 864 76103 10/28/2020 5:17 AM 865 76244 10/28/2020 5:11 AM 866 76107 10/27/2020 3:55 PM 867 76102 10/27/2020 12:52 PM 868 76109 10/27/2020 12:52 PM	861	76112	10/28/2020 5:46 AM
864 76103 10/28/2020 5:17 AM 865 76244 10/28/2020 5:11 AM 866 76107 10/27/2020 3:55 PM 867 76102 10/27/2020 12:52 PM 868 76109 10/27/2020 12:44 PM	862	76102	10/28/2020 5:41 AM
865 76244 10/28/2020 5:11 AM 866 76107 10/27/2020 3:55 PM 867 76102 10/27/2020 12:52 PM 868 76109 10/27/2020 12:44 PM	863	76107	10/28/2020 5:41 AM
866 76107 10/27/2020 3:55 PM 867 76102 10/27/2020 12:52 PM 868 76109 10/27/2020 12:52 PM	864	76103	10/28/2020 5:17 AM
867 76102 10/27/2020 12:52 PM 868 76109 10/27/2020 12:44 PM	865	76244	10/28/2020 5:11 AM
868 76109 10/27/2020 12:44 PM	866	76107	10/27/2020 3:55 PM
	867	76102	10/27/2020 12:52 PM
869 76109 10/27/2020 12:28 PM	868	76109	10/27/2020 12:44 PM
	869	76109	10/27/2020 12:28 PM

870	76132	10/27/2020 10:04 AM
871	76179	10/27/2020 8:12 AM
872	76123	10/27/2020 7:34 AM
873	76107	10/27/2020 6:24 AM
874	76179	10/26/2020 8:42 PM
875	76132	10/26/2020 7:25 PM
876	76110	10/26/2020 7:23 PM
877	76104	10/26/2020 7:17 PM
878	76051	10/26/2020 6:25 PM
879	71677	10/26/2020 5:31 PM
880	75056	10/26/2020 4:48 PM
881	76104	10/26/2020 3:36 PM
882	76107	10/26/2020 3:36 PM
883	76107	10/26/2020 3:27 PM
884	76028	10/26/2020 3:06 PM
885	76109	10/26/2020 1:21 PM
886	76107	10/26/2020 1:02 PM
887	76132	10/26/2020 12:52 PM
888	76131	10/26/2020 12:45 PM
889	98359	10/26/2020 12:39 PM
890	76116	10/26/2020 12:04 PM
891	76112	10/26/2020 12:00 PM
892	76179	10/26/2020 11:13 AM
893	76179	10/26/2020 10:47 AM
894	76179	10/26/2020 10:39 AM
895	76179	10/26/2020 10:14 AM
896	76179	10/26/2020 8:26 AM
897	76114	10/26/2020 7:54 AM
898	76179	10/25/2020 9:09 AM
899	76107	10/25/2020 8:30 AM
900	76244	10/24/2020 10:09 PM
901	76109	10/24/2020 4:02 PM
902	76107	10/24/2020 9:20 AM
903	76109	10/24/2020 8:53 AM
904	76109	10/24/2020 7:21 AM
905		
	76179	10/24/2020 6:33 AM
906	76179 76109	10/24/2020 6:33 AM 10/23/2020 7:55 PM

908	76179	10/23/2020 5:59 PM
909	76179	10/23/2020 5:42 PM
910	76179	10/23/2020 4:43 PM
911	76110	10/23/2020 4:20 PM
912	76110	10/23/2020 3:59 PM
913	76103	10/23/2020 3:53 PM
914	76132	10/23/2020 1:59 PM
915	76135	10/23/2020 1:35 PM
916	76109	10/23/2020 1:22 PM
917	76132	10/23/2020 12:57 PM
918	76109	10/23/2020 12:27 PM
919	76108	10/23/2020 11:17 AM
920	76179	10/23/2020 9:59 AM
921	76104	10/23/2020 8:45 AM
922	76140	10/23/2020 8:35 AM
923	76179	10/23/2020 8:05 AM
924	76102	10/23/2020 6:53 AM
925	76179	10/23/2020 4:41 AM
926	76133	10/22/2020 9:59 PM
927	76123	10/22/2020 9:51 PM
928	76116	10/22/2020 9:24 PM
929	76120	10/22/2020 7:32 PM
930	76023	10/22/2020 7:30 PM
931	76107	10/22/2020 6:47 PM
932	76112	10/22/2020 6:32 PM
933	76112	10/22/2020 6:26 PM
934	76111	10/22/2020 6:12 PM
935	76244	10/22/2020 6:09 PM
936	76036	10/22/2020 5:59 PM
937	76107	10/22/2020 5:55 PM
938	76135	10/22/2020 5:54 PM
939	76164	10/22/2020 5:51 PM
940	76116	10/22/2020 5:49 PM
941	76110	10/22/2020 5:45 PM
942	76116	10/22/2020 5:39 PM
943	76114	10/22/2020 5:33 PM
944	76036	10/22/2020 5:19 PM
945	76179	10/22/2020 5:13 PM

946	76133	10/22/2020 5:02 PM
947	76107	10/22/2020 4:59 PM
948	76114	10/22/2020 4:57 PM
949	76133	10/22/2020 4:54 PM
950	76123	10/22/2020 4:53 PM
951	76133	10/22/2020 4:50 PM
952	76036	10/22/2020 4:46 PM
953	76036	10/22/2020 4:40 PM
954	76131	10/22/2020 4:32 PM
955	76179	10/22/2020 4:25 PM
956	76107	10/22/2020 4:13 PM
957	76182	10/22/2020 4:11 PM
958	76110	10/22/2020 4:11 PM
959	76123	10/22/2020 4:00 PM
960	76179	10/22/2020 3:56 PM
961	76135	10/22/2020 3:54 PM
962	76110	10/22/2020 3:47 PM
963	76109	10/22/2020 3:45 PM
964	76104	10/22/2020 3:41 PM
965	76179	10/22/2020 3:41 PM
966	76179	10/22/2020 3:40 PM
967	76179	10/22/2020 3:38 PM
968	76116	10/22/2020 3:35 PM
969	76135	10/22/2020 3:32 PM
970	76107	10/22/2020 3:28 PM
971	76107	10/22/2020 3:14 PM
972	76179	10/22/2020 3:03 PM
973	76109	10/22/2020 2:35 PM
974	76120	10/22/2020 2:00 PM
975	76109	10/22/2020 1:38 PM
976	76109	10/22/2020 1:02 PM
977	76008-5204	10/22/2020 12:52 PM
978	76244	10/22/2020 12:28 PM
979	76179	10/22/2020 12:19 PM
980	76179	10/22/2020 12:02 PM
981	76179	10/22/2020 11:31 AM
982	76133	10/22/2020 11:28 AM
983	76108	10/22/2020 11:02 AM

984	76133	10/22/2020 10:53 AM
985	76120	10/22/2020 10:40 AM
986	76103	10/22/2020 10:21 AM
987	76112	10/22/2020 10:07 AM
988	76028	10/22/2020 10:03 AM
989	76112	10/22/2020 9:45 AM
990	76133	10/22/2020 9:38 AM
991	76179	10/22/2020 9:33 AM
992	76028	10/22/2020 9:10 AM
993	76120	10/22/2020 8:51 AM
994	76179	10/22/2020 8:32 AM
995	76179	10/22/2020 8:31 AM
996	76135	10/22/2020 8:14 AM
997	76111	10/22/2020 8:10 AM
998	76108	10/22/2020 8:06 AM
999	76179	10/22/2020 7:45 AM
1000	76120	10/22/2020 7:43 AM
1001	76135	10/22/2020 7:37 AM
1002	76103	10/22/2020 7:32 AM
1003	76133	10/22/2020 7:24 AM
1004	76107	10/22/2020 7:01 AM
1005	76179-6316	10/22/2020 6:41 AM
1006	75061	10/22/2020 5:48 AM
1007	76133	10/22/2020 5:47 AM
1008	76116	10/22/2020 5:36 AM
1009	76179	10/22/2020 5:09 AM
1010	76179	10/22/2020 4:26 AM
1011	76230	10/22/2020 1:38 AM
1012	76179	10/21/2020 10:55 PM
1013	76179	10/21/2020 10:06 PM
1014	76179	10/21/2020 9:35 PM
1015	76179	10/21/2020 9:25 PM
1016	76179	10/21/2020 9:12 PM
1017	76179	10/21/2020 9:11 PM
1018	76135	10/21/2020 9:05 PM
1019	76179	10/21/2020 8:00 PM
1020	76179	10/21/2020 7:58 PM
1021	76135	10/21/2020 7:44 PM

1022	76179	10/21/2020 7:31 PM
1023	76179	10/21/2020 7:26 PM
1024	75225	10/21/2020 7:21 PM
1025	76179	10/21/2020 7:20 PM
1026	76179	10/21/2020 7:19 PM
1027	76179	10/21/2020 7:05 PM
1028	76179	10/21/2020 7:04 PM
1029	76133	10/21/2020 7:04 PM
1030	76179	10/21/2020 6:55 PM
1031	76179	10/21/2020 6:53 PM
1032	76180	10/21/2020 6:52 PM
1033	76179	10/21/2020 6:51 PM
1034	76179	10/21/2020 6:43 PM
1035	76116	10/21/2020 6:39 PM
1036	75054	10/21/2020 6:24 PM
1037	76132	10/21/2020 5:37 PM
1038	75104	10/21/2020 5:20 PM
1039	75054	10/21/2020 5:07 PM
1040	76179	10/21/2020 4:34 PM
1041	76120	10/21/2020 4:32 PM
1042	76179	10/21/2020 4:29 PM
1043	76016	10/21/2020 4:16 PM
1044	76134	10/21/2020 4:12 PM
1045	76179	10/21/2020 3:41 PM
1046	76164	10/21/2020 3:40 PM
1047	76108	10/21/2020 3:34 PM
1048	76109	10/21/2020 3:30 PM
1049	76179	10/21/2020 2:50 PM
1050	76108	10/21/2020 2:38 PM
1051	76126	10/21/2020 2:15 PM
1052	76137	10/21/2020 2:14 PM
1053	76107	10/21/2020 2:09 PM
1054	76179	10/21/2020 2:05 PM
1055	76134	10/21/2020 1:44 PM
1056	76102	10/21/2020 1:26 PM
1057	76110	10/21/2020 1:19 PM
1058	76132	10/21/2020 1:07 PM
1059	76179	10/21/2020 12:57 PM

1060	76179	10/21/2020 12:57 PM
1061	761114	10/21/2020 12:56 PM
1062	76137	10/21/2020 12:54 PM
1063	76131	10/21/2020 12:52 PM
1064	76137	10/21/2020 12:51 PM
1065	76109	10/21/2020 12:47 PM
1066	76133	10/21/2020 12:44 PM
1067	76179	10/21/2020 12:40 PM
1068	76108	10/21/2020 12:14 PM
1069	76179	10/21/2020 11:46 AM
1070	76129	10/21/2020 11:33 AM
1071	76179	10/21/2020 11:31 AM
1072	76021	10/21/2020 11:30 AM
1073	76103	10/21/2020 11:19 AM
1074	76179	10/21/2020 11:16 AM
1075	76132	10/21/2020 11:15 AM
1076	76109	10/21/2020 11:15 AM
1077	76179	10/21/2020 11:12 AM
1078	776109	10/21/2020 10:44 AM
1079	76133	10/21/2020 10:39 AM
1080	76133	10/21/2020 10:35 AM
1081	76109	10/21/2020 10:33 AM
1082	76180	10/21/2020 10:29 AM
1083	76052	10/21/2020 10:22 AM
1084	76133	10/21/2020 10:19 AM
1085	76179	10/21/2020 10:18 AM
1086	76035	10/21/2020 10:13 AM
1087	76179	10/21/2020 10:04 AM
1088	76133	10/21/2020 10:04 AM
1089	76109	10/21/2020 10:01 AM
1090	76123	10/21/2020 9:59 AM
1091	75104	10/21/2020 9:59 AM
1092	76116	10/21/2020 9:54 AM
1093	76244	10/21/2020 9:52 AM
1094	76179	10/21/2020 9:51 AM
1095	76021	10/21/2020 9:50 AM
1096	76179	10/21/2020 9:48 AM
	76179	10/21/2020 9:43 AM

1988 76002 1021/2020 9.42 AM 1999 76179 1021/2020 9.41 AM 1100 76110 1021/2020 9.39 AM 11012 76179 1021/2020 9.39 AM 1102 76179 1021/2020 9.37 AM 1103 76179 1021/2020 9.37 AM 1104 76126 1021/2020 9.37 AM 1105 76127 1021/2020 9.31 AM 1106 76479 1021/2020 9.60 AM 1107 76129 1021/2020 9.60 AM 1108 76129 1021/2020 9.60 AM 1109 76109 1021/2020 9.60 AM 1110 76112 1021/2020 9.61 AM 1111 76112 1021/2020 9.61 AM 1111 76112 1021/2020 9.61 AM 1111 76112 1021/2020 9.64 AM 1111 76112 1021/2020 9.64 AM 1112 76126 1021/2020 8.64 AM 1113 76126 1021/2020 8.64 AM 1114 7613 1021/2020 8.64 AM 1115 76162 1021/2020 8.64 AM 1114 7613 1021/2020 8.64 AM			
1100 76110 1021/2020 9:40 AM 1101 76244 1021/2020 9:39 AM 1102 76179 1021/2020 9:37 AM 1103 76179 1021/2020 9:37 AM 1104 76126 1021/2020 9:38 AM 1105 76126 1021/2020 9:28 AM 1106 76479 1021/2020 9:28 AM 1106 76479 1021/2020 9:06 AM 1107 76129 1021/2020 9:06 AM 1108 76244 1021/2020 9:06 AM 1109 76112 1021/2020 9:04 AM 1110 76129 1021/2020 9:04 AM 1111 76112 1021/2020 9:04 AM 1111 76112 1021/2020 9:04 AM 1111 76129 1021/2020 9:04 AM 1111 76129 1021/2020 9:04 AM 1111 76120 1021/2020 9:04 AM 11111 76121 1021/2020 9:04 AM 11112 76127 1021/2020 8:04 AM 11113 76126 1021/2020 8:24 AM 11114 7613	1098	76002	10/21/2020 9:42 AM
1101 76244 10/21/2020 9:39 AM 1102 76179 10/21/2020 9:37 AM 1103 76179 10/21/2020 9:33 AM 1104 76126 10/21/2020 9:33 AM 1105 76126 10/21/2020 9:28 AM 1106 76479 10/21/2020 9:06 AM 1107 76129 10/21/2020 9:06 AM 1108 76244 10/21/2020 9:06 AM 1109 76109 10/21/2020 9:06 AM 1109 76112 10/21/2020 9:06 AM 1110 76112 10/21/2020 9:06 AM 11110 76112 10/21/2020 9:01 AM 11112 78727 10/21/2020 8:04 AM 11113 76126 10/21/2020 8:54 AM 11114 76133 10/21/2020 8:43 AM 11115 76126 10/21/2020 8:44 AM 11115 76126 10/21/2020 8:44 AM 11115 76127 10/21/2020 8:44 AM 11116 76137 10/21/2020 8:44 AM 11119 76179 10/21/2020 7:53 AM 11120	1099	76179	10/21/2020 9:41 AM
1102 76179 10/21/2020 9.37 AM 1103 76179 10/21/2020 9.33 AM 1104 76126 10/21/2020 9.28 AM 1105 76126 10/21/2020 9.28 AM 1106 76479 10/21/2020 9.08 AM 1107 76128 10/21/2020 9.06 AM 1108 76244 10/21/2020 9.06 AM 1109 76109 10/21/2020 9.06 AM 1110 76112 10/21/2020 9.06 AM 1111 76112 10/21/2020 9.06 AM 11110 76129 10/21/2020 9.06 AM 11111 76112 10/21/2020 9.06 AM 11111 76112 10/21/2020 9.06 AM 11112 78727 10/21/2020 9.06 AM 11113 76126 10/21/2020 8.54 AM 11114 76133 10/21/2020 8.44 AM 1115 76126 10/21/2020 8.20 AM 1114 76179 10/21/2020 8.20 AM 1115 76133 10/21/2020 7.53 AM 1119 76109 10/21/2020 7.53 AM 1120 76133 10/21/2020 7.53 AM 1121 76244	1100	76110	10/21/2020 9:40 AM
1103 76179 10/21/2020 9:33 AM 1104 76126 10/21/2020 9:28 AM 1105 76129 10/21/2020 9:11 AM 1106 76479 10/21/2020 9:06 AM 1107 76129 10/21/2020 9:06 AM 1108 76244 10/21/2020 9:06 AM 1110 76112 10/21/2020 9:06 AM 1111 76112 10/21/2020 9:06 AM 11110 76112 10/21/2020 9:06 AM 11110 76112 10/21/2020 9:06 AM 11111 76112 10/21/2020 9:06 AM 11112 76727 10/21/2020 8:04 AM 11113 76126 10/21/2020 8:44 AM 11114 76133 10/21/2020 8:44 AM 11115 76126 10/21/2020 8:42 AM 11116 76179 10/21/2020 8:24 AM 11117 76179 10/21/2020 8:24 AM 11118 76137 10/21/2020 8:24 AM 11120 76139 10/21/2020 8:24 AM 11121 76244 10/21/2020 7:52 AM 1122 76119 10/21/2020 7:54 AM 1122 76137 <td>1101</td> <td>76244</td> <td>10/21/2020 9:39 AM</td>	1101	76244	10/21/2020 9:39 AM
1104 76126 10/21/2020 9:28 AM 1105 76126 10/21/2020 9:11 AM 1106 76479 10/21/2020 9:06 AM 1107 76129 10/21/2020 9:06 AM 1108 76244 10/21/2020 9:06 AM 1109 76109 10/21/2020 9:06 AM 1110 76112 10/21/2020 9:06 AM 1111 76110 10/21/2020 9:04 AM 1112 78727 10/21/2020 8:54 AM 1113 76126 10/21/2020 8:44 AM 1114 76133 10/21/2020 8:43 AM 1115 76126 10/21/2020 8:44 AM 1116 76179 10/21/2020 8:44 AM 1117 76179 10/21/2020 8:24 AM 1118 76137 10/21/2020 8:24 AM 1119 76109 10/21/2020 8:24 AM 1112 76133 10/21/2020 8:24 AM 1112 76133 10/21/2020 8:24 AM 1112 76133 10/21/2020 7:53 AM 1121 7624 10/21/2020 7:53 AM 1122 76119 10/21/2020 7:54 AM 1123 76133 1	1102	76179	10/21/2020 9:37 AM
1105 76126 10/21/2020 9.11 AM 1106 76479 10/21/2020 9.06 AM 1107 76129 10/21/2020 9.06 AM 1108 76244 10/21/2020 9.06 AM 1109 76109 10/21/2020 9.06 AM 1110 76112 10/21/2020 9.06 AM 1111 76112 10/21/2020 9.06 AM 1111 76112 10/21/2020 8.04 AM 1111 76112 10/21/2020 8.04 AM 1111 76112 10/21/2020 8.04 AM 1111 76116 10/21/2020 8.04 AM 1111 76126 10/21/2020 8.04 AM 1113 76126 10/21/2020 8.24 AM 1114 76133 10/21/2020 8.24 AM 1115 76126 10/21/2020 8.24 AM 1116 76137 10/21/2020 8.24 AM 1117 76179 10/21/2020 8.24 AM 1118 76133 10/21/2020 8.24 AM 1119 76109 10/21/2020 7.53 AM 1120 76133 10/21/2020 7.53 AM 1121 7624 10/21/2020 7.55 AM 1122 76137 1	1103	76179	10/21/2020 9:33 AM
1106 76479 10/21/2020 9:08 AM 1107 76129 10/21/2020 9:06 AM 1108 76244 10/21/2020 9:05 AM 1109 76109 10/21/2020 9:04 AM 1110 76112 10/21/2020 9:04 AM 1111 76112 10/21/2020 9:04 AM 11112 78727 10/21/2020 8:54 AM 11113 76126 10/21/2020 8:44 AM 11114 76133 10/21/2020 8:44 AM 11115 76126 10/21/2020 8:44 AM 11116 76179 10/21/2020 8:44 AM 11117 76179 10/21/2020 8:24 AM 11118 76137 10/21/2020 8:14 AM 11120 76137 10/21/2020 8:10 AM 11121 76244 10/21/2020 7:52 AM 11221 76133 10/21/2020 7:52 AM 1123 76137 10/21/2020 7:52 AM 1124 76244 10/21/2020 7:52 AM 1125 76137 10/21/2020 7:52 AM 1125 76137 10/21/2020 7:52 AM 1126	1104	76126	10/21/2020 9:28 AM
1107 76129 10/21/2020 9:06 AM 1108 76244 10/21/2020 9:05 AM 1110 76109 10/21/2020 9:01 AM 1111 76112 10/21/2020 9:01 AM 1111 76112 10/21/2020 8:58 AM 1112 78727 10/21/2020 8:54 AM 1113 76126 10/21/2020 8:44 AM 1114 76133 10/21/2020 8:43 AM 1115 76126 10/21/2020 8:32 AM 1116 76179 10/21/2020 8:32 AM 1117 76179 10/21/2020 8:32 AM 1118 76137 10/21/2020 8:14 AM 1119 76109 10/21/2020 8:10 AM 1120 76133 10/21/2020 7:53 AM 1121 76244 10/21/2020 7:54 AM 1122 76119 10/21/2020 7:25 AM 1123 76133 10/21/2020 7:26 AM 1124 76244 10/21/2020 7:26 AM 1125 76137 10/21/2020 7:26 AM 1126 76248 10/21/2020 7:26 AM 1127 7	1105	76126	10/21/2020 9:11 AM
1108 76244 10/21/2020 9.05 AM 1109 76109 10/21/2020 9.04 AM 1110 76112 10/21/2020 9.01 AM 1111 76112 10/21/2020 8.58 AM 1112 78727 10/21/2020 8.58 AM 1113 76126 10/21/2020 8.44 AM 1114 76133 10/21/2020 8.43 AM 1115 76126 10/21/2020 8.43 AM 1116 76179 10/21/2020 8.32 AM 1117 76179 10/21/2020 8.32 AM 1118 76137 10/21/2020 8.32 AM 1119 76109 10/21/2020 8.30 AM 1120 76133 10/21/2020 8.30 AM 1121 76244 10/21/2020 8.30 AM 1122 76119 10/21/2020 7.55 AM 1123 76103 10/21/2020 7.55 AM 1124 76244 10/21/2020 7.25 AM 1125 76137 10/21/2020 7.25 AM 1124 76248 10/21/2020 7.25 AM 1125 76137 10/21/2020 7.25 AM 1126 7	1106	76479	10/21/2020 9:08 AM
11097610910/21/2020 9:04 AM11107611210/21/2020 9:01 AM11117611010/21/2020 8:58 AM11127872710/21/2020 8:54 AM11137612610/21/2020 8:48 AM11147613310/21/2020 8:43 AM11157612610/21/2020 8:43 AM11167617910/21/2020 8:43 AM11177617910/21/2020 8:20 AM11187613710/21/2020 8:20 AM11197610910/21/2020 8:10 AM11207613310/21/2020 8:10 AM11217624410/21/2020 7:53 AM11227611910/21/2020 7:51 AM11237610310/21/2020 7:20 AM11247624410/21/2020 7:20 AM11257613710/21/2020 7:20 AM11267613310/21/2020 7:20 AM11277612310/21/2020 7:20 AM11287610310/21/2020 7:20 AM11297610910/21/2020 7:20 AM11217613310/21/2020 7:20 AM11237610310/21/2020 7:20 AM11247614910/21/2020 7:20 AM11257613310/21/2020 7:20 AM11267614910/21/2020 7:20 AM11277612310/21/2020 7:20 AM11287610910/21/2020 5:54 AM11307610710/21/2020 5:54 AM11317613310/20/2020 6:21 AM11327610810/20/2020 6:22 PM1133761710/20/2020 6:32 PM113476	1107	76129	10/21/2020 9:06 AM
1110 76112 10/21/2020 9:01 AM 1111 76110 10/21/2020 8:58 AM 1112 78727 10/21/2020 8:44 AM 1113 76126 10/21/2020 8:48 AM 1114 76133 10/21/2020 8:43 AM 1115 76126 10/21/2020 8:43 AM 1116 76179 10/21/2020 8:32 AM 1117 76179 10/21/2020 8:34 AM 1118 76137 10/21/2020 8:34 AM 1119 76109 10/21/2020 8:34 AM 1120 76133 10/21/2020 8:34 AM 1121 76244 10/21/2020 8:34 AM 1122 76119 10/21/2020 7:55 AM 1123 76133 10/21/2020 7:52 AM 1124 76244 10/21/2020 7:25 AM 1125 76137 10/21/2020 7:25 AM 1125 76133 10/21/2020 7:25 AM 1126 76248 10/21/2020 7:25 AM 1127 76243 10/21/2020 7:25 AM 1128 76115 10/21/2020 7:25 AM 1129 76109 10/21/2020 7:25 AM 1129 76109	1108	76244	10/21/2020 9:05 AM
1111761010/21/2020 8:58 AM11127872710/21/2020 8:64 AM11137612610/21/2020 8:48 AM11147613310/21/2020 8:43 AM11157612610/21/2020 8:43 AM11167617910/21/2020 8:32 AM11177617910/21/2020 8:32 AM11187613710/21/2020 8:20 AM11197610910/21/2020 8:14 AM11207613310/21/2020 8:10 AM11217624410/21/2020 7:53 AM11227611910/21/2020 7:53 AM11247624410/21/2020 7:20 AM11257613710/21/2020 7:20 AM11267624810/21/2020 7:20 AM11277612310/21/2020 7:20 AM11287611510/21/2020 5:54 AM11297610910/21/2020 1:33 AM11307610710/21/2020 5:54 AM11317613310/20/2020 6:32 PM1133761710/20/2020 6:32 PM11347613310/20/2020 6:32 PM	1109	76109	10/21/2020 9:04 AM
11127672710/21/2020 8: 54 AM11137612610/21/2020 8: 48 AM11147613310/21/2020 8: 43 AM11157612610/21/2020 8: 43 AM11167617910/21/2020 8: 32 AM11177617910/21/2020 8: 20 AM11187613710/21/2020 8: 14 AM11197610910/21/2020 8: 10 AM11207613310/21/2020 7: 53 AM11217624410/21/2020 7: 53 AM11227611910/21/2020 7: 51 AM11237610310/21/2020 7: 20 AM11247624410/21/2020 7: 20 AM11257613710/21/2020 7: 20 AM11267624810/21/2020 7: 20 AM11277612310/21/2020 5: 54 AM11287611510/21/2020 5: 54 AM11297610910/21/2020 5: 54 AM11307610710/21/2020 5: 54 AM11317613310/2020 0: 1:33 AM11317613310/2020 0: 2: 32 PM11337617710/2020 0: 3: 2 PM11347613310/2020 0: 2: 2 PM11347613310/2020 0: 2: 2 PM	1110	76112	10/21/2020 9:01 AM
11137612610/21/2020 8:48 AM11147613310/21/2020 8:44 AM11157612610/21/2020 8:43 AM11167617910/21/2020 8:32 AM11177617910/21/2020 8:32 AM11187613710/21/2020 8:32 AM11197610910/21/2020 8:10 AM11207613310/21/2020 7:53 AM11217624410/21/2020 7:52 AM11227611910/21/2020 7:51 AM11247624410/21/2020 7:51 AM11257613710/21/2020 7:25 AM11267628810/21/2020 7:20 AM11277612310/21/2020 5:58 AM11287611510/21/2020 5:58 AM11297610910/21/2020 5:54 AM11297610910/21/2020 5:54 AM11297610910/21/2020 5:54 AM11307610710/21/2020 5:54 AM11317613310/21/2020 5:54 AM11337610710/21/2020 5:54 AM11347613310/21/2020 5:54 AM11317613310/21/2020 5:54 AM11317613310/21/2020 5:54 AM11327610810/21/2020 5:24 PM11337617710/21/2020 5:32 AM11347613310/20/2020 7:23 PM11337617710/20/2020 6:32 PM11347613310/20/2020 6:32 PM11347613310/20/2020 6:24 PM	1111	76110	10/21/2020 8:58 AM
11147613310/21/2020 8:44 AM11157612610/21/2020 8:43 AM11167617910/21/2020 8:32 AM11177617910/21/2020 8:20 AM11187613710/21/2020 8:14 AM11197610910/21/2020 8:10 AM11207613310/21/2020 7:53 AM11217624410/21/2020 7:52 AM11227611910/21/2020 7:51 AM11237610310/21/2020 7:51 AM11247624410/21/2020 7:52 AM11257613710/21/2020 7:20 AM11267624810/21/2020 7:20 AM11277612310/21/2020 5:58 AM11287611510/21/2020 5:54 AM11297610910/21/2020 5:54 AM11297610910/21/2020 5:54 AM11307610710/21/2020 5:54 AM11317613310/21/2020 5:54 AM11337617710/21/2020 7:23 PM11347613310/2020 7:23 PM11347613410/21/2020 7:24 PM	1112	78727	10/21/2020 8:54 AM
11157612610/21/2020 8:43 AM11167617910/21/2020 8:32 AM11177617910/21/2020 8:20 AM11187613710/21/2020 8:0 AM11197610910/21/2020 8:10 AM11207613310/21/2020 7:53 AM11217624410/21/2020 7:52 AM11227611910/21/2020 7:51 AM11237610310/21/2020 7:51 AM11247624410/21/2020 7:52 AM11257613710/21/2020 7:25 AM11267624810/21/2020 7:20 AM11277612310/21/2020 5:58 AM11297610910/21/2020 5:54 AM11307610710/21/2020 5:09 AM11317613310/21/2020 7:23 PM11337617710/21/2020 7:23 PM11347613310/2020 0:32 PM11347613310/2020 0:32 PM	1113	76126	10/21/2020 8:48 AM
11167617910/21/2020 8:32 AM11177617910/21/2020 8:20 AM11187613710/21/2020 8:14 AM11197610910/21/2020 8:10 AM11207613310/21/2020 7:53 AM11217624410/21/2020 7:52 AM11227611910/21/2020 7:51 AM11237610310/21/2020 7:52 AM11247624410/21/2020 7:52 AM11257613710/21/2020 7:52 AM11267624810/21/2020 7:20 AM11277612310/21/2020 7:20 AM11287611510/21/2020 5:58 AM11297610910/21/2020 5:54 AM11307610710/21/2020 1:33 AM11317613310/20/2020 8:04 PM11327610810/20/2020 7:23 PM11337617710/20/2020 6:32 PM11347613310/20/2020 6:24 PM	1114	76133	10/21/2020 8:44 AM
11177617910/21/2020 8:20 AM11187613710/21/2020 8:14 AM11197610910/21/2020 8:10 AM11207613310/21/2020 7:53 AM11217624410/21/2020 7:52 AM11227611910/21/2020 7:51 AM11237610310/21/2020 7:52 AM11247624410/21/2020 7:25 AM11257613710/21/2020 7:25 AM11267624810/21/2020 7:25 AM11277612310/21/2020 7:20 AM11287611510/21/2020 5:58 AM11297610910/21/2020 5:54 AM11307610710/21/2020 5:09 AM11317613310/20202 8:04 PM11337617710/20/2020 7:23 PM11347613310/20/2020 6:22 PM11347613310/20/2020 6:24 PM	1115	76126	10/21/2020 8:43 AM
11187613710/21/2020 8:14 AM11197610910/21/2020 8:10 AM11207613310/21/2020 7:53 AM11217624410/21/2020 7:52 AM11227611910/21/2020 7:51 AM11237610310/21/2020 7:52 AM11247624410/21/2020 7:25 AM11257613710/21/2020 7:20 AM11267624810/21/2020 7:20 AM11277612310/21/2020 6:21 AM11287611510/21/2020 5:58 AM11297610910/21/2020 5:54 AM11307610710/21/2020 5:4 AM11317613310/20/2020 7:23 PM11337617710/20/2020 7:23 PM11347613310/20/2020 6:32 PM11347613310/20/2020 6:24 PM	1116	76179	10/21/2020 8:32 AM
11197610910/21/2020 8:10 AM11207613310/21/2020 7:53 AM11217624410/21/2020 7:52 AM11227611910/21/2020 7:51 AM11237610310/21/2020 7:30 AM11247624410/21/2020 7:30 AM11257613710/21/2020 7:20 AM11267624810/21/2020 7:20 AM11277612310/21/2020 5:58 AM11287611510/21/2020 5:54 AM11297610910/21/2020 5:54 AM11317613310/22/2020 6:32 PM11337617710/20/2020 6:32 PM11347613310/20/2020 6:32 PM	1117	76179	10/21/2020 8:20 AM
11207613310/21/2020 7:53 AM11217624410/21/2020 7:52 AM11227611910/21/2020 7:51 AM11237610310/21/2020 7:30 AM11247624410/21/2020 7:25 AM11257613710/21/2020 7:20 AM11267624810/21/2020 6:21 AM11277612310/21/2020 5:58 AM11287611510/21/2020 5:54 AM11307610910/21/2020 5:09 AM11317613310/21/2020 5:09 AM11327610810/2020 6:32 PM11337617710/2020 6:32 PM11347613310/2020 6:32 PM	1118	76137	10/21/2020 8:14 AM
11217624410/21/2020 7:52 AM11227611910/21/2020 7:51 AM11237610310/21/2020 7:30 AM11247624410/21/2020 7:25 AM11257613710/21/2020 7:20 AM11267624810/21/2020 6:21 AM11277612310/21/2020 5:58 AM11287611510/21/2020 5:54 AM11297610910/21/2020 5:09 AM11307610710/21/2020 5:09 AM11317613310/2020 0:23 PM11337617710/2020 0:32 PM11347613310/2020 0:32 PM	1119	76109	10/21/2020 8:10 AM
11227611910/21/2020 7:51 AM11237610310/21/2020 7:30 AM11247624410/21/2020 7:25 AM11257613710/21/2020 7:20 AM11267624810/21/2020 6:21 AM11277612310/21/2020 5:58 AM11287611510/21/2020 5:54 AM11297610910/21/2020 5:09 AM11317610710/21/2020 1:33 AM11327610810/2020 0:02 R:04 PM11337617710/2020 0:32 PM11347613310/20/2020 6:32 PM	1120	76133	10/21/2020 7:53 AM
11237610310/21/2020 7:30 AM11247624410/21/2020 7:25 AM11257613710/21/2020 7:20 AM11267624810/21/2020 6:21 AM11277612310/21/2020 5:58 AM11287611510/21/2020 5:54 AM11297610910/21/2020 5:09 AM11307610710/21/2020 1:33 AM11317613310/20/2020 8:04 PM11327610810/20/2020 7:22 PM11347613310/20/2020 6:32 PM	1121	76244	10/21/2020 7:52 AM
11247624410/21/2020 7:25 AM11257613710/21/2020 7:20 AM11267624810/21/2020 6:21 AM11277612310/21/2020 5:58 AM11287611510/21/2020 5:54 AM11297610910/21/2020 5:09 AM11307610710/21/2020 1:33 AM11317613310/20/2020 8:04 PM11327610810/20/2020 6:32 PM11337617710/20/2020 6:32 PM11347613310/20/2020 6:24 PM	1122	76119	10/21/2020 7:51 AM
11257613710/21/2020 7:20 AM11267624810/21/2020 6:21 AM11277612310/21/2020 5:58 AM11287611510/21/2020 5:54 AM11297610910/21/2020 5:09 AM11307610710/21/2020 1:33 AM11317613310/20/2020 8:04 PM11327610810/20/2020 7:23 PM11337617710/20/2020 6:32 PM11347613310/20/2020 6:24 PM	1123	76103	10/21/2020 7:30 AM
11267624810/21/2020 6:21 AM11277612310/21/2020 5:58 AM11287611510/21/2020 5:54 AM11297610910/21/2020 5:09 AM11307610710/21/2020 1:33 AM11317613310/20/2020 8:04 PM11327610810/20/2020 7:23 PM11337617710/20/2020 6:32 PM11347613310/20/2020 6:24 PM	1124	76244	10/21/2020 7:25 AM
11277612310/21/20 20 5:58 AM11287611510/21/2020 5:54 AM11297610910/21/2020 5:09 AM11307610710/21/2020 1:33 AM11317613310/20/2020 8:04 PM11327610810/20/2020 7:23 PM11337617710/20/2020 6:32 PM11347613310/20/2020 6:32 PM	1125	76137	10/21/2020 7:20 AM
11287611510/21/2020 5:54 AM11297610910/21/2020 5:09 AM11307610710/21/2020 1:33 AM11317613310/20/2020 8:04 PM11327610810/20/2020 7:23 PM11337617710/20/2020 6:32 PM11347613310/20/2020 6:24 PM	1126	76248	10/21/2020 6:21 AM
11297610910/21/2020 5:09 AM11307610710/21/2020 1:33 AM11317613310/20/2020 8:04 PM11327610810/20/2020 7:23 PM11337617710/20/2020 6:32 PM11347613310/20/2020 6:24 PM	1127	76123	10/21/2020 5:58 AM
11307610710/21/2020 1:33 AM11317613310/20/2020 8:04 PM11327610810/20/2020 7:23 PM11337617710/20/2020 6:32 PM11347613310/20/2020 6:24 PM	1128	76115	10/21/2020 5:54 AM
1131 76133 10/20/2020 8:04 PM 1132 76108 10/20/2020 7:23 PM 1133 76177 10/20/2020 6:32 PM 1134 76133 10/20/2020 6:24 PM	1129	76109	10/21/2020 5:09 AM
1132 76108 10/20/2020 7:23 PM 1133 76177 10/20/2020 6:32 PM 1134 76133 10/20/2020 6:24 PM	1130	76107	10/21/2020 1:33 AM
1133 76177 10/20/2020 6:32 PM 1134 76133 10/20/2020 6:24 PM	1131	76133	10/20/2020 8:04 PM
1134 76133 10/20/2020 6:24 PM	1132	76108	10/20/2020 7:23 PM
	1133	76177	10/20/2020 6:32 PM
1135 76108 10/20/2020 5:21 PM	1134	76133	10/20/2020 6:24 PM
	1135	76108	10/20/2020 5:21 PM

1136	76132	10/20/2020 5:21 PM
1137	76137	10/20/2020 4:57 PM
1138	76107	10/20/2020 4:14 PM
1139	76137	10/20/2020 3:45 PM
1140	76112	10/20/2020 2:19 PM
1141	76135	10/20/2020 1:58 PM
1142	76116	10/20/2020 11:02 AM
1143	76008	10/20/2020 10:51 AM
1144	76110	10/20/2020 9:53 AM
1145	76133	10/19/2020 10:08 PM
1146	76133	10/19/2020 8:39 PM
1147	76131	10/19/2020 8:08 PM
1148	76116	10/19/2020 8:01 PM
1149	76109	10/19/2020 7:44 PM
1150	76116	10/19/2020 7:26 PM
1151	76133	10/19/2020 6:54 PM
1152	76108	10/19/2020 6:37 PM
1153	76131	10/19/2020 5:58 PM
1154	76135	10/19/2020 5:18 PM
1155	76112	10/19/2020 5:01 PM
1156	76245	10/19/2020 4:19 PM
1157	76118	10/19/2020 4:13 PM
1158	76108	10/19/2020 4:02 PM
1159	76133	10/19/2020 3:52 PM
1160	76053	10/19/2020 3:38 PM
1161	76108	10/19/2020 3:06 PM
1162	76108	10/19/2020 2:24 PM
1163	76108	10/19/2020 2:12 PM
1164	76108	10/19/2020 2:05 PM
1165	76111	10/19/2020 2:02 PM
1166	76135	10/19/2020 2:00 PM
1167	76107	10/19/2020 1:54 PM
1168	76244	10/19/2020 1:42 PM
1169	76107	10/19/2020 1:36 PM
1170	76108	10/19/2020 1:34 PM
1171	76052	10/19/2020 1:33 PM
1172	76244	10/19/2020 1:30 PM
1173	76108	10/19/2020 1:27 PM

1174	76108	10/19/2020 1:18 PM
1175	76115	10/19/2020 11:58 AM
1176	76135	10/19/2020 10:35 AM
1177	76117	10/19/2020 8:33 AM
1178	76102	10/19/2020 8:31 AM
1179	76179	10/19/2020 8:22 AM
1180	76108	10/19/2020 7:46 AM
1181	76109	10/19/2020 6:50 AM
1182	76103	10/19/2020 6:48 AM
1183	76012	10/19/2020 4:07 AM
1184	76118	10/18/2020 9:58 PM
1185	76133	10/18/2020 9:10 PM
1186	76103	10/18/2020 7:51 PM
1187	76116	10/18/2020 7:50 PM
1188	76132	10/18/2020 7:30 PM
1189	76096	10/18/2020 3:40 PM
1190	76109	10/18/2020 3:36 PM
1191	76244	10/18/2020 3:15 PM
1192	76116	10/18/2020 2:37 PM
1193	76137	10/18/2020 1:45 PM
1194	76116	10/18/2020 12:56 PM
1195	76133	10/18/2020 12:35 PM
1196	76137	10/18/2020 11:30 AM
1197	76133	10/18/2020 9:46 AM
1198	76109	10/18/2020 9:37 AM
1199	76132	10/18/2020 9:29 AM
1200	76107	10/18/2020 9:03 AM
1201	76107	10/18/2020 8:26 AM
1202	76116	10/18/2020 8:23 AM
1203	76244	10/18/2020 8:16 AM
1204	76108	10/18/2020 8:05 AM
1205	76111	10/18/2020 7:59 AM
1206	76116	10/18/2020 7:53 AM
1207	76133	10/18/2020 7:51 AM
1208	76103	10/18/2020 7:29 AM
1209	76114	10/18/2020 7:23 AM
1210	76111	10/18/2020 7:14 AM
1211	76107	10/18/2020 7:09 AM

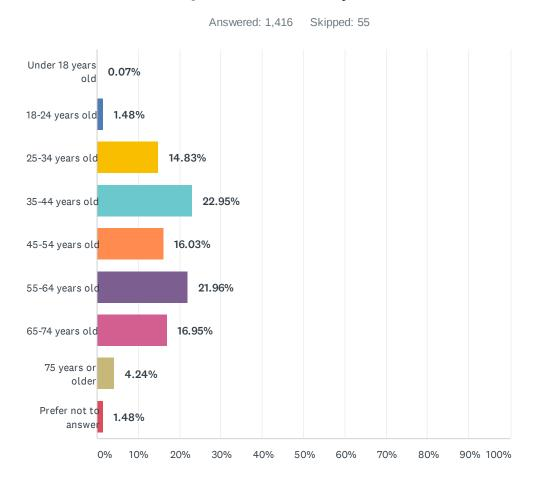
1212	76107	10/18/2020 7:08 AM
1213	76107	10/18/2020 7:01 AM
1214	76008	10/18/2020 6:39 AM
1215	76111	10/18/2020 6:09 AM
1216	76126	10/17/2020 10:19 PM
1217	76132	10/17/2020 9:59 PM
1218	76248	10/17/2020 8:45 PM
1219	76179	10/17/2020 8:38 PM
1220	76116	10/17/2020 8:29 PM
1221	76116	10/17/2020 8:14 PM
1222	76107	10/17/2020 8:13 PM
1223	76116	10/17/2020 8:06 PM
1224	76102	10/17/2020 7:52 PM
1225	76116	10/17/2020 7:41 PM
1226	76109	10/17/2020 7:10 PM
1227	76126	10/17/2020 6:27 PM
1228	76104	10/17/2020 6:19 PM
1229	76137	10/17/2020 6:05 PM
1230	76116	10/17/2020 5:28 PM
1231	76164	10/17/2020 5:13 PM
1232	76116	10/17/2020 4:26 PM
1233	76116	10/17/2020 4:05 PM
1234	76133	10/17/2020 3:51 PM
1235	76116	10/17/2020 3:24 PM
1236	76132	10/17/2020 3:20 PM
1237	75010	10/17/2020 2:57 PM
1238	76131	10/17/2020 1:46 PM
L239	76109	10/17/2020 1:30 PM
1240	76110	10/17/2020 1:24 PM
1241	76133	10/17/2020 1:18 PM
1242	76179	10/17/2020 12:50 PM
1243	76110	10/17/2020 12:39 PM
1244	76116	10/17/2020 12:23 PM
1245	76115	10/17/2020 11:59 AM
1246	76179	10/17/2020 11:08 AM
1247	76052	10/17/2020 11:00 AM
1248	76109	10/17/2020 10:50 AM
1249	76107	10/17/2020 10:43 AM

1250	76131	10/17/2020 10:20 AM
1251	76107	10/17/2020 10:05 AM
1252	76120	10/17/2020 10:04 AM
1253	76137	10/17/2020 10:01 AM
1254	76131	10/17/2020 9:28 AM
1255	76109	10/17/2020 9:26 AM
1256	76052	10/17/2020 9:26 AM
1257	76110	10/17/2020 9:25 AM
1258	76104	10/17/2020 9:17 AM
1259	75052	10/17/2020 8:46 AM
1260	76052	10/17/2020 8:32 AM
1261	76110	10/17/2020 8:29 AM
1262	76052	10/17/2020 8:27 AM
1263	76114	10/17/2020 8:26 AM
1264	76114	10/17/2020 8:23 AM
1265	76116	10/17/2020 8:23 AM
1266	76140	10/17/2020 8:20 AM
1267	76111	10/17/2020 4:25 AM
1268	76132	10/16/2020 10:11 PM
1269	76129	10/16/2020 7:59 PM
1270	76116	10/16/2020 7:33 PM
1271	76262	10/16/2020 6:16 PM
1272	76103	10/16/2020 6:03 PM
1273	76126	10/16/2020 5:41 PM
1274	76036	10/16/2020 5:40 PM
1275	76133	10/16/2020 4:24 PM
1276	76112	10/16/2020 4:12 PM
1277	76107	10/16/2020 3:36 PM
1278	76008	10/16/2020 3:12 PM
1279	76104	10/16/2020 2:49 PM
1280	76132	10/16/2020 12:42 PM
1281	76132	10/16/2020 11:08 AM
1282	76013	10/16/2020 10:59 AM
1283	76103	10/16/2020 9:30 AM
1284	76244	10/16/2020 8:38 AM
1285	76008	10/16/2020 8:32 AM
1286	76103	10/16/2020 7:09 AM
1287	76108	10/16/2020 7:08 AM

1288	76109	10/16/2020 7:03 AM
1289	76244	10/16/2020 6:46 AM
1290	76108	10/16/2020 6:40 AM
1291	76135	10/16/2020 6:23 AM
1292	76103	10/16/2020 6:19 AM
1293	76179	10/16/2020 6:02 AM
1294	76107	10/16/2020 4:00 AM
1295	76104	10/16/2020 12:19 AM
1296	76107	10/15/2020 9:35 PM
1297	76126-2234	10/15/2020 9:25 PM
1298	76116	10/15/2020 8:04 PM
1299	76110	10/15/2020 7:42 PM
1300	76108	10/15/2020 7:36 PM
1301	76108	10/15/2020 7:19 PM
1302	76104	10/15/2020 7:05 PM
1303	76103	10/15/2020 6:06 PM
1304	76114	10/15/2020 5:21 PM
1305	76016	10/15/2020 4:38 PM
1306	76131	10/15/2020 4:21 PM
1307	76110	10/15/2020 4:17 PM
1308	76107	10/15/2020 3:38 PM
1309	75206	10/15/2020 2:53 PM
1310	76104	10/15/2020 1:57 PM
1311	75232	10/15/2020 12:59 PM
1312	76110	10/15/2020 11:38 AM
1313	76036	10/15/2020 11:34 AM
1314	76103	10/15/2020 10:21 AM
1315	76133	10/15/2020 10:21 AM
1316	76109	10/15/2020 10:05 AM
1317	76102	10/15/2020 9:51 AM
1318	76137	10/15/2020 9:36 AM
1319	76103	10/15/2020 9:13 AM
1320	76244	10/15/2020 8:43 AM
1321	76133	10/15/2020 8:25 AM
1322	76133	10/15/2020 8:17 AM
1323	76133	10/15/2020 8:16 AM
1324	76133	10/15/2020 7:58 AM
1325	76110	10/15/2020 7:50 AM

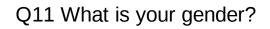
1326	76112	10/15/2020 7:33 AM
1327	76103	10/15/2020 7:20 AM
1328	76132	10/15/2020 7:05 AM
1329	76132	10/15/2020 6:29 AM
1330	76120	10/15/2020 6:20 AM
1331	76103	10/15/2020 6:15 AM
1332	76134	10/15/2020 2:22 AM
1333	76131	10/15/2020 1:52 AM
1334	76129	10/15/2020 12:36 AM
1335	76112	10/14/2020 10:07 PM
1336	76107	10/14/2020 9:33 PM
1337	76126	10/14/2020 8:59 PM
1338	76103	10/14/2020 8:27 PM
1339	76109	10/14/2020 8:25 PM
1340	76110	10/14/2020 8:25 PM
1341	76123	10/14/2020 8:14 PM
1342	76108	10/14/2020 7:03 PM
1343	76244	10/14/2020 6:27 PM
1344	76244	10/14/2020 6:17 PM
1345	76137	10/14/2020 5:37 PM
1346	76109	10/14/2020 5:34 PM
1347	76103	10/14/2020 4:27 PM
1348	76112	10/14/2020 9:54 AM
1349	76067	10/14/2020 8:25 AM
1350	76103	10/14/2020 5:20 AM
1351	76112	10/13/2020 11:20 PM
1352	76137	10/13/2020 9:38 PM
1353	76103	10/13/2020 8:48 PM
1354	76103	10/13/2020 6:20 PM
1355	76129	10/13/2020 5:37 PM
1356	76112	10/13/2020 5:05 PM
1357	76112	10/13/2020 5:02 PM
1358	76103	10/13/2020 4:58 PM
1359	76103	10/13/2020 3:26 PM
1360	76133	10/13/2020 3:12 PM
1361	76133	10/12/2020 2:15 PM
1362	76110	10/10/2020 4:54 PM
1363	76110	10/9/2020 3:05 PM

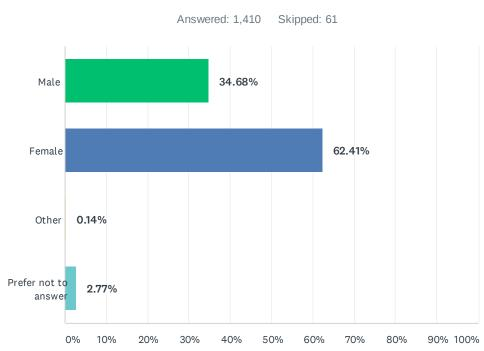
1364	76112	10/9/2020 8:41 AM
1365	76177	10/9/2020 8:35 AM
1366	76110	10/9/2020 6:42 AM
1367	76112	10/8/2020 10:40 PM
1368	76110	10/8/2020 9:24 PM
1369	76110	10/8/2020 8:53 PM
1370	76110	10/8/2020 8:15 PM
1371	76110	10/8/2020 6:35 PM
1372	76110	10/8/2020 5:49 PM
1373	76110	10/8/2020 3:58 PM
1374	76110	10/8/2020 2:48 PM
1375	76104	10/8/2020 2:46 PM
1376	76110	10/8/2020 2:43 PM
1377	76116	10/8/2020 2:27 PM
1378	76115	10/8/2020 2:23 PM
1379	76116	10/8/2020 1:52 PM



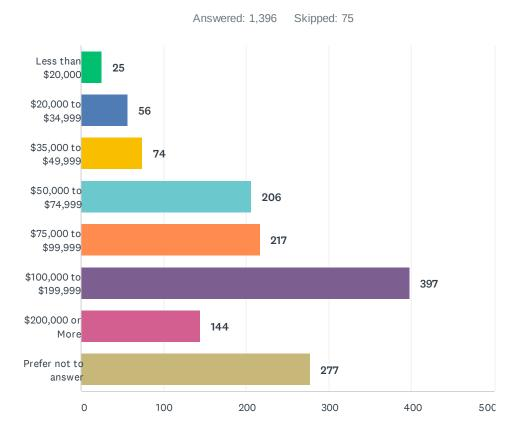
Q10 How old are you?

ANSWER CHOICES	RESPONSES	
Under 18 years old	0.07%	1
18-24 years old	1.48%	21
25-34 years old	14.83%	210
35-44 years old	22.95%	325
45-54 years old	16.03%	227
55-64 years old	21.96%	311
65-74 years old	16.95%	240
75 years or older	4.24%	60
Prefer not to answer	1.48%	21
TOTAL		1,416



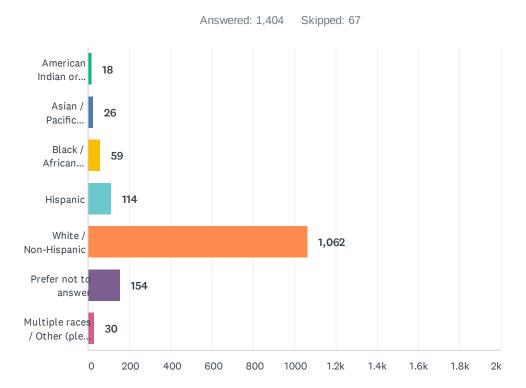


ANSWER CHOICES	RESPONSES	
Male	34.68%	489
Female	62.41%	880
Other	0.14%	2
Prefer not to answer	2.77%	39
TOTAL	1,	,410



Q12 What is your annual household income?

ANSWER CHOICES	RESPONSES	
Less than \$20,000	1.79% 25	5
\$20,000 to \$34,999	4.01% 50	6
\$35,000 to \$49,999	5.30% 74	4
\$50,000 to \$74,999	14.76% 200	6
\$75,000 to \$99,999	15.54% 21	7
\$100,000 to \$199,999	28.44% 39	7
\$200,000 or More	10.32% 14	4
Prefer not to answer	19.84% 27	7
TOTAL	1,39	6



Q13 What is your race/ethnicity? Please select all that apply.

ANSWER CHOICES	RESPONSES	
American Indian or Alaskan Native	1.28%	18
Asian / Pacific Islander	1.85%	26
Black / African American	4.20%	59
Hispanic	8.12%	114
White / Non-Hispanic	75.64%	1,062
Prefer not to answer	10.97%	154
Multiple races / Other (please specify)	2.14%	30
Total Respondents: 1,404		

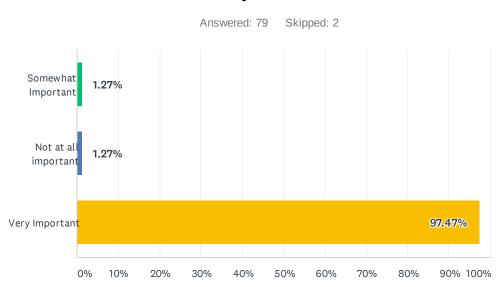
#	MULTIPLE RACES / OTHER (PLEASE SPECIFY)	DATE
1	Why is this even a question?	2/10/2021 10:40 AM
2	Native American/Caucasion	1/23/2021 12:46 PM
3	This is a divisive question and is not necessary for the purpose of this survey.	1/22/2021 3:29 PM
4	I am an American 1st who happens to be Black. I am offended by the African American label !	12/4/2020 10:50 AM
5	European	11/24/2020 9:56 AM
6	White, Asian	11/21/2020 8:11 AM
7	White with French and Hispanic heritage.	11/20/2020 9:58 AM
8	Asian/White	11/16/2020 5:30 PM

9	Native American (Osage/Ponca Tribes) & Scotch Irish	11/13/2020 9:38 AM
10	Multiple races	11/13/2020 6:08 AM
11	Asian/Finnish Laplander	11/12/2020 9:19 PM
12	Arab-American	11/12/2020 8:41 PM
13	White Hispanic	11/12/2020 8:30 PM
14	White and Hispanic	11/12/2020 7:13 PM
15	Filipino	11/12/2020 7:12 PM
16	German,Italian, Latin American, Guatemalan	10/29/2020 6:03 PM
17	NA	10/28/2020 10:28 AM
18	American Indian and White	10/22/2020 3:38 PM
19	Irish, German, Scandinavian	10/21/2020 9:12 PM
20	white-asian	10/21/2020 12:40 PM
21	American	10/21/2020 9:52 AM
22	Family makeup: white/hispanic/native american	10/21/2020 9:39 AM
23	Middle Eastern/African/Caucasian	10/21/2020 8:23 AM
24	Euopean Prussian	10/20/2020 3:45 PM
25	American Asian	10/18/2020 7:51 AM
26	Multiple races	10/18/2020 7:29 AM
27	White	10/18/2020 7:14 AM
28	Black and white	10/17/2020 8:23 AM
29	My husband is Hispanic	10/16/2020 6:02 AM
30	Hispanic and South Asian	10/9/2020 3:05 PM

SURVEY RESPONSES

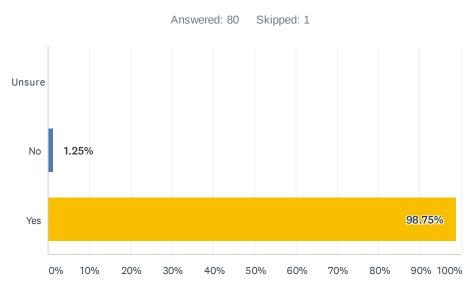
Respondents Reporting Income Less Than \$35,000

Q1 How important is the conservation of natural areas within Fort Worth to you?



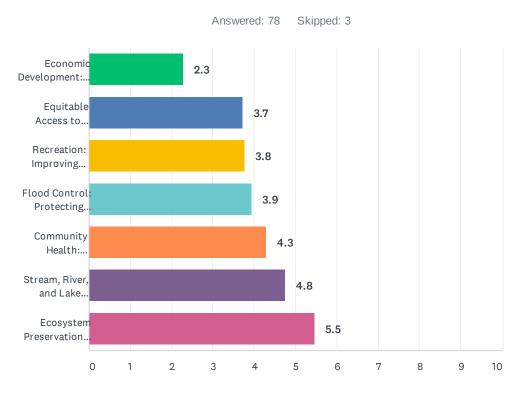
ANSWER CHOICES	RESPONSES	
Somewhat Important	1.27%	1
Not at all important	1.27%	1
Very Important	97.47%	77
TOTAL		79

Q2 Do you think the City of Fort Worth should establish a permanent program to conserve natural areas for future generations?



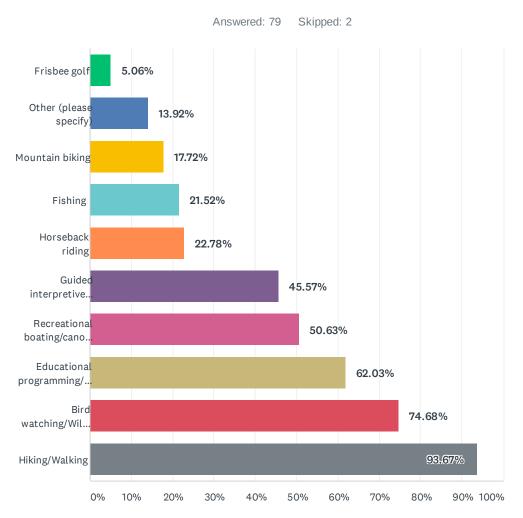
ANSWER CHOICES	RESPONSES	
Unsure	0.00%	0
No	1.25%	1
Yes	98.75%	79
TOTAL		80

Q3 Conserving natural areas can benefit Fort Worth in a lot of different ways. Which of these do you think are most important? Rank your priorities.



	1	2	3	4	5	6	7	TOTAL	SCORE
Economic Development: Natural areas can improve nearby property values and create opportunities for businesses, jobs, residential development, and other economic activity.	5.41% 4	4.05% 3	4.05% 3	8.11% 6	9.46% 7	14.86% 11	54.05% 40	74	2.27
Equitable Access to Natural Spaces: Conserving natural areas that benefit low-income, underserved, and marginalized neighborhoods and communities.	8.11% 6	17.57% 13	9.46% 7	13.51% 10	20.27% 15	16.22% 12	14.86% 11	74	3.72
Recreation: Improving access to natural areas, protecting iconic landscapes, and creating new opportunities for recreation.	10.67% 8	9.33% 7	12.00% 9	26.67% 20	10.67% 8	16.00% 12	14.67% 11	75	3.76
Flood Control: Protecting against flooding and property damage by conserving natural areas that absorb runoff and provide natural areas for stormwater to collect.	9.33% 7	6.67% 5	24.00% 18	18.67% 14	17.33% 13	17.33% 13	6.67% 5	75	3.93
Community Health: Improving health by providing opportunities for exercise, cooling hot urban areas, and improving air quality.	18.67% 14	12.00% 9	16.00% 12	13.33% 10	18.67% 14	16.00% 12	5.33% 4	75	4.29
Stream, River, and Lake Health: Using natural areas to filter stormwater, reduce runoff and erosion, and protect water quality in the city's streams, lakes, and the Trinity River.	17.11% 13	26.32% 20	14.47% 11	13.16% 10	15.79% 12	11.84% 9	1.32% 1	76	4.75
Ecosystem Preservation: Conserving important environments such as woodlands, prairies, and wetlands, and protecting habitat for plants and wildlife.	33.33% 25	25.33% 19	20.00% 15	5.33% 4	8.00% 6	6.67% 5	1.33% 1	75	5.45

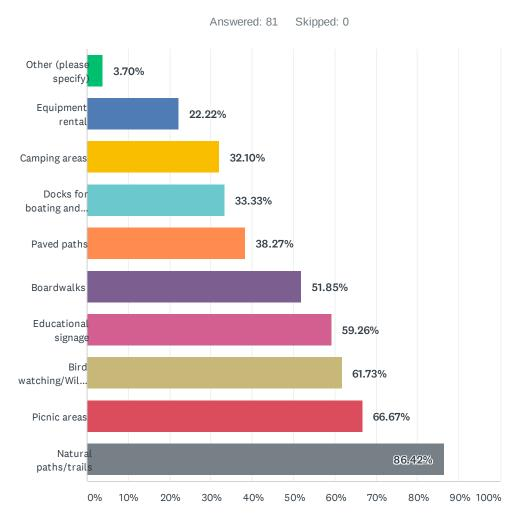
Q4 Which of the following activities would you like to do in conserved natural areas?



ANSWER CHOICES	RESPONSES	
Frisbee golf	5.06%	4
Other (please specify)	13.92%	11
Mountain biking	17.72%	14
Fishing	21.52%	17
Horseback riding	22.78%	18
Guided interpretive hikes	45.57%	36
Recreational boating/canoeing	50.63%	40
Educational programming/Outdoor education	62.03%	49
Bird watching/Wildlife viewing	74.68%	59
Hiking/Walking	93.67%	74
Total Respondents: 79		

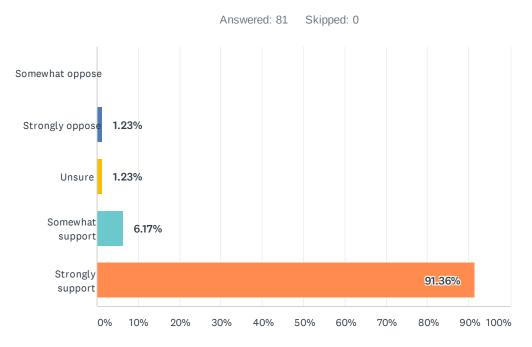
#	OTHER (PLEASE SPECIFY)	DATE
1	Be close to wildlife	3/15/2021 1:30 PM
2	Wellness programs (benefits that exposure to nature have on our physical and mental well- being), Healthcare Partnerships for nature time prescriptions, Walks with Docs programs, read, meditate, yoga/exercise, practice photography, forage, community gatherings	2/12/2021 10:22 AM
3	Photography	11/6/2020 2:29 PM
4	Meditation	11/1/2020 4:40 PM
5	Camping	10/28/2020 10:23 PM
6	GREEN	10/28/2020 7:10 AM
7	Painting outdoors	10/22/2020 5:51 PM
8	Archery	10/22/2020 4:13 PM
9	Get the river flowing. Stagnation poorly serves the community.	10/17/2020 10:04 AM
10	Remove dumpings and trash	10/14/2020 7:02 PM
11	Not one thing, it's too hard to keep those areas safe	10/14/2020 5:36 PM

Q5 Which of the following amenities would you like to have in conserved natural areas?



ANSWER C	HOICES	RESPONSE	S	
Other (pleas	e specify)	3.70%		3
Equipment rental				18
Camping are	eas	32.10%		26
Docks for be	pating and fishing	33.33%		27
Paved paths	5	38.27%		31
Boardwalks		51.85%		42
Educational	Educational signage 59.26%			
Bird watching/Wildlife viewing shelters 61.		61.73%		50
Picnic areas		66.67%		54
Natural path	s/trails	86.42%		70
Total Respo	ndents: 81			
#	OTHER (PLEASE SPECIFY)		DATE	
1 ADA accessible areas, yoga/mindfulness pads/platforms, benches, wildlife supports: birdbaths/houses		S:	2/12/2021 10:22 AM	
2 Docks kayaks & canoes - Ban motorized boats			10/17/2020 1:18 PM	
3 leave those areas for wildlife ie: snakes, coyotes, cats, and bugs			10/14/2020 5:36 PM	

Q6 In general, would you support or oppose the City of Fort Worth dedicating public funding for land conservation to protect natural areas, water, and wildlife in Fort Worth?



ANSWER CHOICES	RESPONSES	
Somewhat oppose	0.00%	0
Strongly oppose	1.23%	1
Unsure	1.23%	1
Somewhat support	6.17%	5
Strongly support	91.36%	74
TOTAL		81

Q7 Are there specific natural places or features around Fort Worth you would like to see protected for future generations? If so, where?

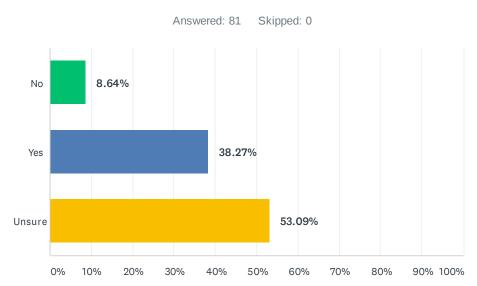
Answered: 34 Skipped: 47

ANSWER CHOICES	RESPONSES	
Suggestion #1	100.00%	34
Suggestion #2	55.88%	19
Suggestion #3	23.53%	8

#	SUGGESTION #1	DATE
1	Lakes	3/15/2021 1:11 PM
2	Any remaining "natural" waterways, woodlands, prairies, particularly along the Trinity River	2/12/2021 10:22 AM
3	Communism.	1/19/2021 9:45 PM
4	Fort Worth nature center	1/9/2021 5:21 PM
5	Botanical Gardens	12/12/2020 9:15 AM
6	Trinity space for picnic & walking trails	11/22/2020 6:48 AM
7	FW Nature Center area	11/21/2020 4:25 PM
8	Cobb Park	11/19/2020 8:41 PM
9	Not aware of any at the moment	11/18/2020 9:21 AM
10	Fort Worth nature center	11/14/2020 7:17 AM
11	Fort Worth Nature Center	11/13/2020 10:37 AM
12	Fort Worth Nature Center & Refuge	11/13/2020 6:45 AM
13	Stop burning and chopping down all the cool spots in the nature center I've never seen so many animals harmed in my life	11/13/2020 1:34 AM
14	Gateway park area	11/12/2020 9:35 PM
15	Fort Worth Nature Center	11/12/2020 8:35 PM
16	Fort Worth nature center	11/12/2020 7:09 PM
17	Tandy Hills Natural Area	11/2/2020 10:45 AM
18	Tandy Hills	11/1/2020 4:40 PM
19	Every green space possible	10/29/2020 12:38 PM
20	Tandy Hills Park	10/29/2020 7:37 AM
21	Tandy Hills	10/28/2020 10:23 PM
22	Forest Park Drive/Trinity	10/28/2020 7:10 AM
23	limit building around the Trinity River, low height requirements	10/24/2020 7:20 AM
24	Tandy Hills	10/22/2020 9:59 PM
25	Trinity river	10/22/2020 5:51 PM
26	Tandy Hills	10/22/2020 4:13 PM

27	Natural Areas around Lake Worth	10/22/2020 1:37 PM
28	Lake Worth - Maybe Lake Diving?	10/21/2020 2:17 PM
29	3300 Golf Club Drive (old back Nine of Fort Worth Country Club)	10/21/2020 8:31 AM
30	Trinity River acess points	10/21/2020 7:50 AM
31	Prairies	10/17/2020 8:23 AM
32	Fort Worth Nature Center	10/16/2020 5:40 PM
33	Tandy Hills	10/15/2020 11:34 AM
34	need time to locate	10/14/2020 7:02 PM
#	SUGGESTION #2	DATE
1	Wildlife Parks	3/15/2021 1:11 PM
2	Any natural public lands that could be restored to indigenous ancestors of that land should be restored to them	2/12/2021 10:22 AM
3	A functunual home life.	1/19/2021 9:45 PM
4	Trinity River & Parks & Trails	12/12/2020 9:15 AM
5	Trinity river area	11/21/2020 4:25 PM
6	Eagle Mountain trails	11/13/2020 10:37 AM
7	Fort Worth Botanic Garden	11/13/2020 6:45 AM
8	Sansom park area	11/12/2020 9:35 PM
9	Trinity Trails	11/12/2020 8:35 PM
10	Benbrook lake	11/12/2020 7:09 PM
11	Gateway Park	11/2/2020 10:45 AM
12	Public golf courses	11/1/2020 4:40 PM
13	All Parks	10/28/2020 7:10 AM
14	The grove in the Fort Worth Botanic Garden	10/24/2020 7:20 AM
15	RiverOaks trails	10/22/2020 5:51 PM
16	Fort Worth Botanical Gardens	10/22/2020 4:13 PM
17	The Trinity. Why is it so yucky!	10/22/2020 1:37 PM
18	Work with Botanical Gardens & FW Library to determine Native Plant Life and Invasive species in current and future parks - Maybe every 2~5 years publish a plant guide book/pamphlet	10/21/2020 2:17 PM
19	Nature Center	10/17/2020 8:23 AM
#	SUGGESTION #3	DATE
1	La Lucha.	1/19/2021 9:45 PM
2	Trinity and Forest Parks	11/13/2020 6:45 AM
3	fort worth nature center	11/12/2020 9:35 PM
4	River walk area in Arlington	11/12/2020 8:35 PM
5	Open spaces	11/1/2020 4:40 PM
6	Limit development next to all the city parks with zoning	10/24/2020 7:20 AM
7	Clean up Lake Worth	10/22/2020 4:13 PM
8	Better understanding of Suburban wildlife ie. opossums, racoons, deer, etc. How to respect the	10/21/2020 2:17 PM

Q8 Would you be interested in volunteering with the Open Space Conservation Program in Fort Worth?



ANSWER CHOICES	RESPONSES	
No	8.64%	7
Yes	38.27%	31
Unsure	53.09%	43
TOTAL		81

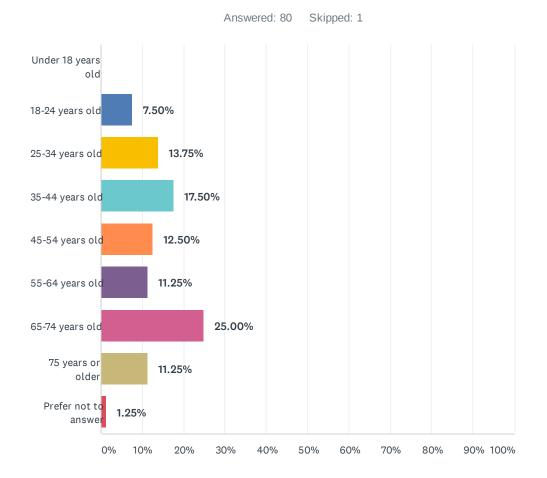
Q9 What is your zip code?

Answered: 77 Skipped: 4

#	RESPONSES	DATE
1	76119	3/15/2021 2:00 PM
2	76133	3/15/2021 1:42 PM
3	76119	3/15/2021 1:30 PM
4	76134	3/15/2021 1:23 PM
5	76010	3/15/2021 1:16 PM
6	70108	3/15/2021 1:11 PM
7	76115	2/16/2021 9:06 AM
8	76102	2/15/2021 11:41 AM
9	76115	2/13/2021 3:26 PM
10	76110	2/12/2021 10:22 AM
11	76102	2/11/2021 10:56 AM
12	76179	2/8/2021 6:44 PM
13	76005	1/19/2021 9:46 PM
14	76117	12/12/2020 9:16 AM
15	76036	12/4/2020 3:13 PM
16	76111	11/22/2020 6:48 AM
17	76132	11/21/2020 4:26 PM
18	76119	11/19/2020 8:42 PM
19	76112	11/18/2020 4:25 PM
20	76135	11/18/2020 3:31 PM
21	76107	11/18/2020 9:21 AM
22	76110	11/17/2020 10:18 AM
23	76065	11/17/2020 9:50 AM
24	76131	11/15/2020 10:20 AM
25	76114	11/14/2020 9:00 AM
26	76180	11/14/2020 7:17 AM
27	76179	11/13/2020 2:33 PM
28	76148	11/13/2020 10:38 AM
29	76103	11/13/2020 9:49 AM
30	76058	11/13/2020 6:46 AM
31	76126	11/13/2020 1:56 AM
32	76020	11/13/2020 1:35 AM
33	76110	11/12/2020 9:35 PM

34	76036	11/12/2020 8:36 PM
35	76108	11/12/2020 8:26 PM
36	76020	11/12/2020 7:43 PM
37	76028	11/12/2020 7:09 PM
38	76112	11/11/2020 3:34 PM
39	76132	11/6/2020 2:30 PM
40	76182	11/2/2020 12:36 PM
41	76112	11/2/2020 10:46 AM
42	76244	11/1/2020 4:41 PM
43	76021	10/29/2020 12:38 PM
44	76103	10/29/2020 7:38 AM
45	76104	10/28/2020 10:24 PM
46	76110	10/28/2020 7:10 AM
47	76109	10/24/2020 4:02 PM
48	76109	10/24/2020 7:21 AM
49	76110	10/23/2020 3:59 PM
50	76140	10/23/2020 8:35 AM
51	76133	10/22/2020 9:59 PM
52	76036	10/22/2020 5:59 PM
53	76164	10/22/2020 5:51 PM
54	76107	10/22/2020 4:13 PM
55	76109	10/22/2020 1:38 PM
56	76112	10/22/2020 9:45 AM
57	76111	10/22/2020 8:10 AM
58	76179	10/21/2020 8:32 AM
59	76119	10/21/2020 7:51 AM
60	76102	10/17/2020 7:52 PM
61	76126	10/17/2020 6:27 PM
62	76109	10/17/2020 1:30 PM
63	76133	10/17/2020 1:18 PM
64	76116	10/17/2020 12:23 PM
65	76115	10/17/2020 11:59 AM
66	76052	10/17/2020 11:00 AM
67	76107	10/17/2020 10:05 AM
68	76114	10/17/2020 8:26 AM
69	76116	10/17/2020 8:23 AM
70	76126	10/16/2020 5:41 PM
71	76132	10/16/2020 12:42 PM

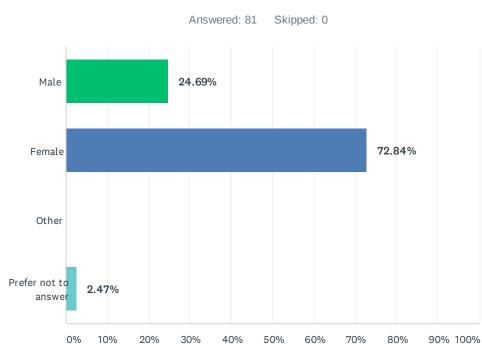
76036	10/15/2020 11:34 AM
76103	10/15/2020 7:20 AM
76108	10/14/2020 7:03 PM
76137	10/14/2020 5:37 PM
76112	10/14/2020 9:54 AM
76177	10/9/2020 8:35 AM
	76103 76108 76137 76112



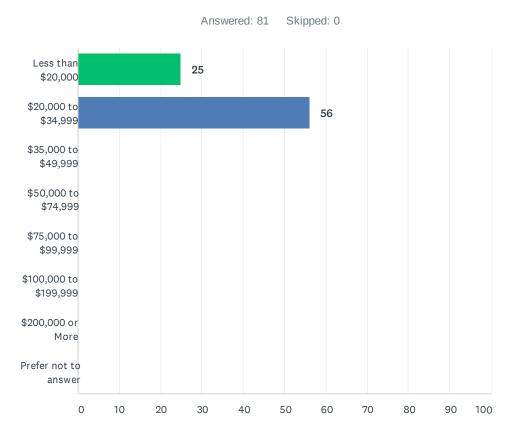
Q10 How old are you?

ANSWER CHOICES	RESPONSES	
Under 18 years old	0.00%	0
18-24 years old	7.50%	6
25-34 years old	13.75%	11
35-44 years old	17.50%	14
45-54 years old	12.50%	10
55-64 years old	11.25%	9
65-74 years old	25.00%	20
75 years or older	11.25%	9
Prefer not to answer	1.25%	1
TOTAL		80

Q11 What is your gender?

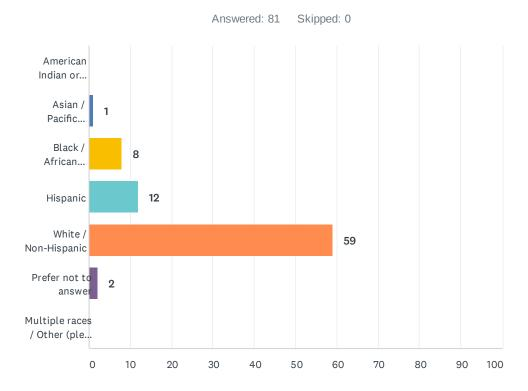


ANSWER CHOICES	RESPONSES	
Male	24.69%	20
Female	72.84%	59
Other	0.00%	0
Prefer not to answer	2.47%	2
TOTAL		81



Q12 What is your annual household income?

ANSWER CHOICES	RESPONSES	
Less than \$20,000	30.86%	25
\$20,000 to \$34,999	69.14%	56
\$35,000 to \$49,999	0.00%	0
\$50,000 to \$74,999	0.00%	0
\$75,000 to \$99,999	0.00%	0
\$100,000 to \$199,999	0.00%	0
\$200,000 or More	0.00%	0
Prefer not to answer	0.00%	0
TOTAL		81



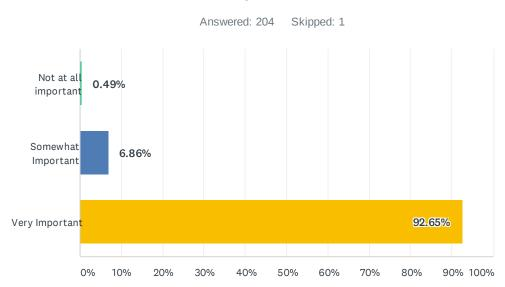
Q13 What is your race/ethnicity? Please select all that apply.

ANSWER	CHOICES	RESPONSES	
American	ndian or Alaskan Native	0.00%	0
Asian / Pa	cific Islander	1.23%	1
Black / Afr	ican American	9.88%	8
Hispanic		14.81%	12
White / No	n-Hispanic	72.84%	59
Prefer not	to answer	2.47%	2
Multiple ra	ces / Other (please specify)	0.00%	0
Total Respondents: 81			
#	MULTIPLE RACES / OTHER (PLEASE SPECIFY)	DATE	
	There are no responses.		

SURVEY RESULTS

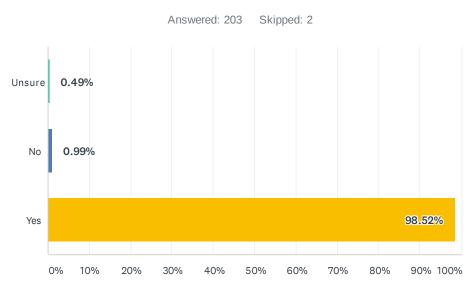
Respondents Reporting Race/Ethnicity Other Than White/Non-Hispanic

Q1 How important is the conservation of natural areas within Fort Worth to you?



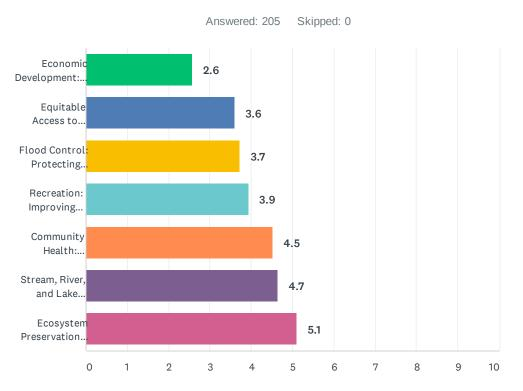
ANSWER CHOICES	RESPONSES	
Not at all important	0.49%	1
Somewhat Important	6.86%	14
Very Important	92.65%	189
TOTAL		204

Q2 Do you think the City of Fort Worth should establish a permanent program to conserve natural areas for future generations?



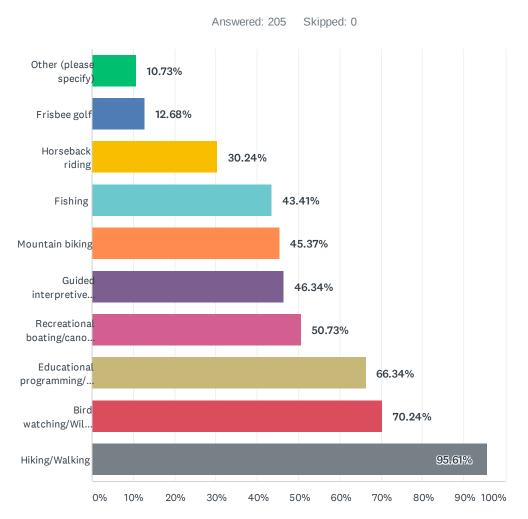
ANSWER CHOICES	RESPONSES	
Unsure	0.49%	1
No	0.99%	2
Yes	98.52%	200
TOTAL		203

Q3 Conserving natural areas can benefit Fort Worth in a lot of different ways. Which of these do you think are most important? Rank your priorities.



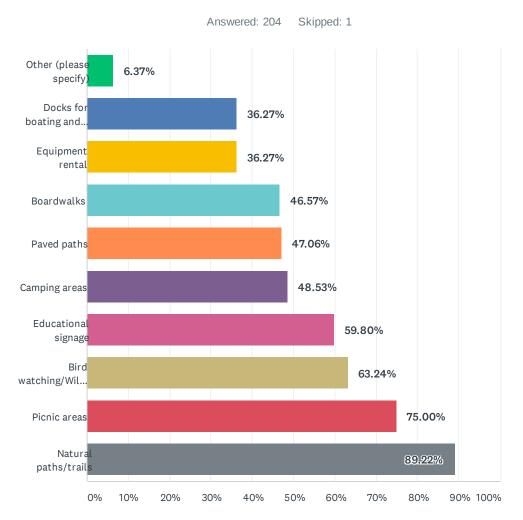
	1	2	3	4	5	6	7	TOTAL	SCORE
Economic Development: Natural areas can improve nearby property values and create opportunities for businesses, jobs, residential development, and other economic activity.	4.93% 10	6.40% 13	6.40% 13	11.82% 24	9.36% 19	16.75% 34	44.33% 90	203	2.58
Equitable Access to Natural Spaces: Conserving natural areas that benefit low-income, underserved, and marginalized neighborhoods and communities.	9.95% 20	11.44% 23	9.45% 19	15.42% 31	21.89% 44	14.93% 30	16.92% 34	201	3.60
Flood Control: Protecting against flooding and property damage by conserving natural areas that absorb runoff and provide natural areas for stormwater to collect.	8.96% 18	11.94% 24	17.41% 35	13.93% 28	14.43% 29	18.91% 38	14.43% 29	201	3.73
Recreation: Improving access to natural areas, protecting iconic landscapes, and creating new opportunities for recreation.	12.44% 25	9.45% 19	14.43% 29	19.90% 40	18.41% 37	17.41% 35	7.96% 16	201	3.94
Community Health: Improving health by providing opportunities for exercise, cooling hot urban areas, and improving air quality.	15.58% 31	19.10% 38	17.59% 35	16.58% 33	16.08% 32	10.55% 21	4.52% 9	199	4.52
Stream, River, and Lake Health: Using natural areas to filter stormwater, reduce runoff and erosion, and protect water quality in the city's streams, lakes, and the Trinity River.	14.43% 29	23.38% 47	19.90% 40	13.93% 28	13.93% 28	11.94% 24	2.49% 5	201	4.65
Ecosystem Preservation: Conserving important environments such as woodlands, prairies, and wetlands, and protecting habitat for plants and wildlife.	35.32% 71	18.91% 38	14.93% 30	8.46% 17	3.98% 8	10.45% 21	7.96% 16	201	5.10

Q4 Which of the following activities would you like to do in conserved natural areas?



Other general set of the set	ANSWE	R CHOICES	RESPO	NSES
Print of the principal state of the principa	Other (pl	ease specify)	10.73%	22
Horseback Horseback Fishing92.4492.4492.44Fishing43.41%43.41%43.41%Mountain bick Guided interpretive bikes45.37%93.3Guided interpretive bikes46.34%91.61Recreation-ig50.73%10.44Education-ig70.24%10.46Bird watch-ig-consing70.24%10.46Hiking/Valk61.6696.63%10.66Bird watch-ig-consing70.24%10.66Hiking/Valk61.6696.65%10.66Total70.24%10.6610.66Total70.24%10.6610.66Total70.24%10.6610.66Total70.24%10.6610.66Total70.26%96.06%10.66170.26%10.6610.2020.70.24%2810.60%10.2020.70.24%3991.6710.2020.70.24%3991.6710.2020.70.24%3910.2020.70.24%10.2020.70.24%3910.2020.70.24%10.2020.70.24%3910.2020.70.24%10.10220.70.24%3910.1020.01.24%10.10220.70.24%3910.1020.01.24%10.2020.70.24%3910.1020.01.24%10.2020.70.24%3910.1020.01.24%10.2020.70.24%3910.1020.01.24%10.2020.70.24%3910.1020.01.24%10.2020.70.24%3910.1020	Frisbee	golf	12.68%	26
Mountain biking 45.3% 49.3%	Horseba	ck riding	30.24%	62
Guide interpretive hikes 46.34% 95 Guide interpretive hikes 6.34% 104 Educational irror paraming/Outdoar education 6.34% 104 Educational irror paraming/Outdoar education 6.34% 104 Bird watch"//wildle viewing 70.4% 104 Hiking/Walking 95.01% 104 Total Response 95.01% 104 Vertex rest 95.01% 105 Total Response 95.01% 105 2 Parking, bicycling, group exercise classes that allow for social distancing, camping.mot over site, kite frign 105/2021.20 PM 2 Be close to wildlife 315/2021.20 PM 112/2020.702 PM 3 Guide to relax and reflect on the beauty and wonders of nature. 112/2020.022.02 PM 4 Guidy instruction fog 112/2020.022.01 PM 112/2020.022.02 PM 5 Gamping managed sites 2-3 days up to 1 week as a tourist attraction to guest of kinw week 112/2020.022.02 PM 6 Hait vanching managed sites 2-3 days up to 1 week as a tourist attraction to guest of kinw week 112/2020.023.02 7 Fail watching 112/2020.023.02<	Fishing		43.41%	89
Colided interpretation46.34495Recreation50.749	Mountair	n biking	45.37%	93
Factorial braining Generation Generation <th< td=""><td></td><td></td><td>46.34%</td><td>95</td></th<>			46.34%	95
Education66.34%136Bird watching70.24%144HikingWalking95.64%146HikingWalking95.64%146Total Response95.64%95.64%Tables, bicycling, group exercise classes that allow for social distancing, camping, movies, kite fright95.64%2Be close to wildlife91.52021.208 PM3Small group exercise classes that allow for social distancing, camping, movies, kite fright91.52021.208 PM2Be close to wildlife91.52021.208 PM3Small group gatherings11.2202021.208 PM4Quiet place to relax and reflect on the beauty and wonders of nature.11.2202021.208 PM5Camping11.2202021.208 PM6Activities with dogs11.20202024.29 PM7With comping managed sites 2-3 days up to 1 week as a tourist attraction to guest11.20202024.29 PM8rail Running11.212020.212.64 PM9Nature dignamanaged sites 2-3 days up to 1 week as a tourist attraction to guest11.212020.212.64 PM9Nature dignamanaged sites 2-3 days up to 1 week as a tourist attraction to guest11.212020.212.64 PM9Nature dignamanaged sites 2-3 days up to 1 week as a tourist attraction to guest11.212020.212.64 PM10Nature dignamanaged sites 2-3 days up to 1 week as a tourist attraction to guest11.212020.212.64 PM11Photography11.212020.212.64 PM11.212020.212.64 PM12Photography11.212020.212.64 PM11.212020.212.64 PM13Photography11.2120.202	Recreati	onal boating/canoeing	50.73%	104
Bid watching70.24%70.44%70.44%HakingWaiting95.64%95.64%Total ResponseMaterMater1Talking, bicycling, group exercise classes that allow for social distancing, camping, more for wides, kite frightMater2Be close to wildlife91.570.21.208 PM2Be close to wildlife91.570.21.208 PM3Small group gatherings11.272.020.70.2 PM4Quiet place to relax and reflect on the beauty and wonders of nature.11.272.020.70.2 PM5Camping11.272.020.70.2 PM6Activities with dogs11.270.020.71.1 PM7With Response11.270.020.71.1 PM6Activities with dogs11.270.020.71.1 PM7With Response11.270.020.71.2 PM6Activities with dogs11.270.020.71.2 PM7With Response11.270.020.71.2 PM7With Response11.270.020.71.2 PM7With Response11.270.020.71.2 PM8Vith Response11.270.020.71.2 PM9Nature garding managed sites 2-3 days up to 1 week as a tourist attraction to guest11.270.020.71.2 PM9Nature garding managed sites 2-3 days up to 1 week as a tourist attraction to guest11.270.020.71.2 PM10Nature garding managed sites 2-3 days up to 1 week as a tourist attraction to guest11.270.020.71.2 PM11Pale dattenting11.270.020.71.2 PM11.270.020.72.2 PM12Nature garding managed sites 2-3 days up to 1 week as a tourist attraction to guest as a tourist attraction to gu			66.34%	136
Hiking Walking 95.61% 196 Total Respondence Differ (PLEASE SPECIFY) DATE 1 Talking, bicycling, group exercise classes that allow for social distancing, camping, moutes, kite flying 3/15/2021 1:30 PM 2 Be close to wildlife 3/15/2021 1:30 PM 3 Small group gatherings 1/12/2020 7:02 PM 4 Quiet place to relax and reflect on the beauty and wonders of nature. 1/12/2020 12:30 PM 5 Camping 1/12/2020 7:02 PM 6 Activities with dogs 1/12/2020 1:230 PM 7 Uiet place to relax and reflect on the beauty and wonders of nature. 1/12/2020 1:230 PM 6 Activities with dogs 1/12/2020 4:29 PM 7 urban camping managed sites 2-3 days up to 1 week as a tourist attraction to guest eyson week 1/11/12/2020 4:25 AM 8 Tail kinning 1/11/12/2020 4:25 AM 1/11/12/2020 4:25 AM 9 Plant watching 1/11/12/202 4:25 AM 1/11/12/2020 9:58 PM 10 Attroue cores Trails 1/12/2020 1:24 AM 1/12/2020 1:24 AM 11 Planting outdoors 1/02/2020 1:24 AM 1/02/2020 1:24 AM			70.24%	144
Total Respondences: 205 DATE # OTHER (PLEASE SPECIFY) DATE 1 Taiking, bicycling, group exercise classes that allow for social distancing, camping, motorede 3/15/2021 2:08 PM 2 Be close to wildlife 3/15/2021 2:08 PM 3 Small group gatherings 3/15/2021 2:08 PM 3 Small group gatherings 1/12/2020 7:02 PM 4 Quiet place to relax and reflect on the beauty and wonders of nature. 1/12/2020 12:30 PM 5 Camping 1/12/2020 7:02 PM 6 Activities with dogs 1/12/2020 7:02 PM 7 Using acamping managed sites 2-3 days up to 1 week as a tourist attraction to guest eg stock show week 1/12/2020 4:25 PM 8 Trail Running 1/12/2020 4:25 PM 1/12/2020 9:58 PM 9 Plant watching 1/12/2020 9:58 PM 1/12/2020 9:52 PM 10 Atvi/Motorcorss Trails 1/12/2020 9:52 PM 1/12/2020 9:52 PM 11 Photography 1/12/2020 11:24 AM 1/12/2020 9:53 PM 12 Equine facilities like in Dallas 1/12/2020 11:24 AM 1/12/2020 9:53 PM 13 Pathing outdoors 1/12/2020 1:24 PM 1/12/2020 9:53 PM			95.61%	196
# OTHER (PLEASE SPECIFY) DATE 1 Talking, bicycling, group exercise classes that allow for social distancing, camping, motorcycle routes, kite flying 3/15/2021 2:08 PM 2 Be close to wildlife 3/15/2021 1:30 PM 3 Small group gatherings 11/22/2020 7:02 PM 4 Quiet place to relax and reflect on the beauty and wonders of nature. 11/22/2020 7:02 PM 5 Camping 11/22/2020 7:02 PM 6 Activities with dogs 11/22/2020 7:02 PM 7 urban camping managed sites 2-3 days up to 1 week as a tourist attraction to guest eg stock show week 11/20/2020 4:29 PM 8 Trail Running 11/18/2020 11:26 AM 9 Plant watching 11/18/2020 11:26 AM 10 ATV/Motorcross Trails 11/12/2020 8:32 PM 11 Photography 11/12/2020 8:32 PM 12 Equine facilities like in Dallas 10/28/2020 11:24 AM 13 Painting outdoors 10/22/2020 5:51 PM 14 Nature gardens 10/22/2020 3:53 PM 15 Camping 10/22/2020 1:37 AM 16 Hunting. Deer, turkey, dove, duc	-	-		
1Takking, bicycling, group exercise classes that allow for social distancing, camping, motorcycle3/15/2021 2:08 PM2Be close to wildlife3/15/2021 1:30 PM3Small group gatherings11/22/2020 7:02 PM4Quiet place to relax and reflect on the beauty and wonders of nature.11/22/2020 12:30 PM5Camping11/20/2020 12:30 PM6Activities with dogs11/20/2020 12:30 PM7urban camping managed sites 2-3 days up to 1 week as a tourist attraction to guest eg stock show week11/18/2020 11:26 AM9Plant watching11/11/2020 9:58 PM10AttrV/Motorcross Trails11/12/2020 9:58 PM11Photography11/12/2020 9:52 PM12Equine facilities like in Dallas10/2020 11:24 AM13Panting outdoors10/2020 11:24 AM14Nature gardens10/2020 11:24 AM15Camping10/2020 11:24 AM16Huting outdoors10/2020 11:24 AM17Nature gardens10/2020 11:24 AM18Nature gardens10/2020 11:24 AM19Pointing outdoors10/2020 11:27 AM19Pointing Deep turkey, dove, duck10/2020 11:27 AM19Po				
routes, kite flying2Be close to wildlife3/15/2021 1:30 PM3Small group gatherings1/22/2020 7:02 PM4Quiet place to relax and reflect on the beauty and wonders of nature.1/22/2020 1:230 PM5Camping1/20/2021 1:20 PM6Activities with dogs1/20/2020 7:11 PM6Activities with dogs1/20/2020 4:29 PM7urban camping managed sites 2-3 days up to 1 week as a tourist attraction to guest eg stock show week1/18/2020 1:26 AM9Plant watching1/13/2020 4:25 PM10At/Vidotcross Trails1/12/2020 9:58 PM11Photography1/12/2020 9:59 PM12Equine facilities like in Dallas1/22/2020 1:24 AM13Painting outdoors1/22/2020 5:51 PM14Mature gardens1/22/2020 5:51 PM15Gamping1/22/2020 5:35 PM16Hurling Deer, turkey, dove, duck1/22/2020 5:35 PM17Hurling Deer, turkey, dove, duck1/22/2020 5:35 PM18Na1/22/2020 5:35 PM19Activities duck and enderson1/22/2020 5:35 PM16Hurling Deer, turkey, dove, duck1/22/2020 5:35 PM17Hurling Deer, turkey, dove, duck1/22/2021 5:25 PM18NaActivities Addition1/21/2020 7:25 PM19Activities Addition1/21/2020 7:25 PM19Hurling Deer, turkey, dove, duck1/21/2020 7:25 PM19Hurling Deer, turkey, dove, duck1/21/2020 7:25 PM19Hu	#	OTHER (PLEASE SPECIFY)		DATE
3Small group gatherings11/22/202 7:02 PM4Quiet place to relax and reflect on the beauty and wonders of nature.11/22/202 12:30 PM5Camping11/20/202 7:11 PM6Activities with dogs11/20/202 4:29 PM7whan camping managed sites 2-3 days up to 1 week as a tourist attraction to guest g stock11/13/2020 4:29 PM8Trail Running11/13/2020 4:25 AM9Pant watching11/13/2020 4:25 PM10AtV/Motorcross Trails11/12/2020 9:35 PM11Photography11/2/2020 9:32 PM12Equine facilities like in Dallas10/22/2020 1:24 AM13Painting outdoors10/22/2020 5:51 PM14Ature gardens10/22/2020 5:51 PM15Camping10/22/2020 5:35 PM16Hunting. Deer, turkey, dove, duck10/22/2020 5:32 PM17Hunting. Deer, turkey, dove, duck10/22/2020 5:32 PM18Na10/22/2020 5:32 PM19Dinicing10/22/2020 5:32 PM19Dinicing Company10/22/2020 5:32 PM19Mature gardens10/22/2020 5:32 PM19Na10/22/2020 5:32 PM19Na10/22/2020 5:32 PM19Dinicing. Deer, turkey, dove, duck10/22/2020 5:32 PM19Dinicing10/22/2020 5:32 PM19Dinicing10/22/2020 5:32 PM19Dinicing. Deer, turkey, dove, duck10/22/2020 5:32 PM19Dinicing10/22/2020 5:32 PM19Dinicing10/22/202	1		torcycle	3/15/2021 2:08 PM
4Quiet place to relax and reflect on the beauty and wonders of nature.11/22/2021 2:30 PM5Camping11/20/2020 7:11 PM6Activities with dogs11/20/2020 4:29 PM7uban camping managed sites 2-3 days up to 1 week as a tourist attraction to guest eg stock show week11/13/2020 1:26 AM8Trail Running11/13/2020 4:25 AM9Plant watching11/12/2020 9:58 PM10ATV/Motorcross Trails11/12/2020 9:58 PM11Photography11/12/2020 9:52 PM12Equine facilities like in Dallas10/22/2020 1:24 AM13Painting outdoors10/22/2020 5:51 PM14Nature gardens10/22/2020 5:51 PM15Camping10/22/2020 5:51 PM16Hunting10/22/2020 5:51 PM17Hunting Deer, turkey, dove, duck10/22/2020 5:35 PM18Na10/22/2020 1:37 AM19picnicing10/22/2020 7:25 PM19picnicing10/22/2020 7:25 PM20Stills Education10/22/2020 1:37 AM21Bicycling, learning about plants etc10/21/2020 7:25 PM	2	Be close to wildlife		3/15/2021 1:30 PM
5Camping11/20/202 7:11 PM6Activities with dogs11/20/202 4:29 PM7uban camping managed sites 2-3 days up to 1 week as a tourist attraction to guest eg stock11/13/202 1:26 AM8Trail Running11/13/202 0:25 AM9Plant watching11/12/202 9:58 PM10ATV/Motorcoss Trails11/12/202 9:58 PM11Photography11/12/202 9:59 PM12Equine facilities like in Dallas11/12/202 9:29 PM13Painting outdoors10/22/202 1:24 AM14Nature gardens10/22/202 0:51 PM15Camping10/22/202 0:551 PM16Hunting Outdoors10/22/202 0:551 PM17Hunting Deer, turkey, dove, duck10/22/202 0:53 PM18Na10/22/202 0:53 PM19pincing Deer, turkey, dove, duck10/22/202 0:25 PM19Dictoring Deer, turkey, dove, duck10/22/202 0:25 PM19Schills Education10/21/202 0:25 PM20Schills Education10/21/202 0:25 PM21Bicycling, learning about plants etc10/21/202 0:25 AM	3	Small group gatherings		11/22/2020 7:02 PM
6Activites with dogs11/20/202 4:29 PM7urban camping managed sites 2-3 days up to 1 week as a tourist attraction to guest eg stock show week11/18/202 11:26 AM8Trail Running11/13/2020 4:25 AM9Plant watching11/12/202 9:58 PM10ATV/Motorcross Trails11/12/202 0:32 PM11Photography11/12/202 0:229 PM12Equine facilities like in Dallas10/28/202 11:24 AM13Painting outdoors10/22/202 0:51 PM14Nature gardens10/22/202 0:551 PM15Camping10/22/202 0:53 PM16Hunting10/22/202 0:53 PM17Hunting Deer, turkey, dove, duck10/22/202 0:53 PM18Na10/22/202 1:37 AM19pincing10/21/202 1:24 PM20Outdoor Skills Education10/21/202 0:25 PM21Bioxing Learning about plants etc10/21/202 0:25 PM	4	Quiet place to relax and reflect on the beauty and wonders of nature.		11/22/2020 12:30 PM
7InfactorInfactor7InfactorInfactor8Trail RunningInfactor9Plant watchingInfactor10ATV/Motorcross TrailsInfactor11PhotographyInfactor12Equine facilities like in DallasInfactor13Painting outdoorsInfactor14Nature gardensInfactor15CampingInfactor16HuntingInfactor17Hunting Deer, turkey, dove, duckInfactor18NaInfactor19DiracingInfactor19DiracingInfactor10InfactorInfactor11InfactorInfactor11InfactorInfactor12InfactorInfactor13Painting outdoorsInfactor14Nature gardensInfactor15CampingInfactor16Hunting Deer, turkey, dove, duckInfactor17Hunting Deer, turkey, dove, duckInfactor18NaInfactorInfactor19DiracingInfactorInfactor20Outdoor Skills EducationInfactor21Bicycling, learning about plants etcInfactor21Bicycling, learning about plants etcInfactor	5	Camping		11/20/2020 7:11 PM
show week11/13/2020 4:25 AM9Plant watching11/12/2020 9:58 PM10ATV/Motorcross Trails11/12/2020 8:32 PM11Photography11/6/2020 2:29 PM12Equine facilities like in Dallas10/28/2020 11:24 AM13Painting outdoors10/22/2020 5:51 PM14Nature gardens10/22/2020 5:51 PM15Camping10/22/2020 3:53 PM16Hunting. Deer, turkey, dove, duck10/22/2020 3:53 PM17Hunting. Deer, turkey, dove, duck10/22/2020 1:24 AM18Na10/22/2020 1:37 AM19picnicing10/21/2020 1:24 PM20Outdoor Skills Education10/21/2020 9:53 AM21Bicycling, learning about plants etc10/21/2020 9:53 PM	6	Activities with dogs		11/20/2020 4:29 PM
9Plant watching11/12/2020 9:58 PM10ATV/Motocross Trails11/12/2020 8:32 PM11Photography11/6/2020 2:29 PM12Equine facilities like in Dallas10/28/2020 11:24 AM13Painting outdoors10/22/2020 5:51 PM14Nature gardens10/22/2020 4:56 PM15Camping10/22/2020 4:56 PM16Hunting10/22/2020 3:53 PM17Hunting Deer, turkey, dove, duck10/22/2020 1:37 AM18Na10/22/2020 1:37 AM19picnicing10/21/2020 1:2:44 PM20Outdoor Skills Education10/21/2020 1:32 AM21Bicycling, learning about plants etc10/21/2020 9:53 PM	7		stock	11/18/2020 11:26 AM
10ATV/Motorcross Trails11/12/202 8:32 PM11Photography11/6/202 0:29 PM12Equine facilities like in Dallas10/28/202 11:24 AM13Painting outdoors10/22/202 0:51 PM14Nature gardens10/22/202 0:55 PM15Camping10/22/202 0:53 PM16Hunting10/22/202 0:53 PM17Hunting. Deer, turkey, dove, duck10/22/202 0:53 PM18Na10/22/202 0:37 AM19picnicing10/21/202 0:25 PM20Outdoor Skills Education10/21/202 0:25 AM21Bicycling, learning about plants etc10/18/202 0:55 PM	8	Trail Running		11/13/2020 4:25 AM
11Photography11/6/202 0:29 PM12Equine facilities like in Dallas10/28/2020 11:24 AM13Painting outdoors10/22/2020 5:51 PM14Nature gardens10/22/2020 4:56 PM15Camping10/22/2020 4:56 PM16Hunting10/22/2020 3:53 PM17Hunting. Deer, turkey, dove, duck10/22/2020 1:37 AM18Na10/22/2020 1:37 PM19picnicing10/21/2020 1:37 PM20Outdoor Skills Education10/21/2020 1:24 PM21Bicycling, learning about plants etc10/21/2020 9:53 PM	9	Plant watching		11/12/2020 9:58 PM
12Equine facilities like in Dallas10/28/2020 11:24 AM13Painting outdoors10/22/2020 5:51 PM14Nature gardens10/22/2020 4:56 PM15Camping10/22/2020 3:53 PM16Hunting10/22/2020 3:53 PM17Hunting. Deer, turkey, dove, duck10/22/2020 1:37 AM18Na10/22/2020 1:37 AM19picnicing10/21/2020 1:24 PM20Outdoor Skills Education10/21/2020 1:35 AM21Bicycling, learning about plants etc10/18/2020 9:57 PM	10	ATV/Motorcross Trails		11/12/2020 8:32 PM
13Painting outdoors10/22/2020 5:51 PM14Nature gardens10/22/2020 4:56 PM15Camping10/22/2020 3:53 PM16Hunting. Deer, turkey, dove, duck10/22/2020 5:48 AM17Hunting. Deer, turkey, dove, duck10/22/2020 1:37 AM18Na10/22/2020 1:37 PM19picnicing10/21/2020 1:37 PM20Outdoor Skills Education10/21/2020 1:34 PM21Bicycling, learning about plants etc10/21/2020 1:35 PM	11	Photography		11/6/2020 2:29 PM
14 Nature gardens 10/22/2020 4:56 PM 15 Camping 10/22/2020 3:53 PM 16 Hunting 10/22/2020 5:48 AM 17 Hunting. Deer, turkey, dove, duck 10/22/2020 1:37 AM 18 Na 10/21/2020 1:37 PM 19 picnicing 10/21/2020 1:37 PM 20 Outdoor Skills Education 10/21/2020 1:244 PM 21 Bicycling, learning about plants etc 10/21/2020 9:57 PM	12	Equine facilities like in Dallas		10/28/2020 11:24 AM
15 Camping 10/22/2020 3:53 PM 16 Hunting 10/22/2020 5:48 AM 17 Hunting. Deer, turkey, dove, duck 10/22/2020 1:37 AM 18 Na 10/21/2020 7:25 PM 19 picnicing 10/21/2020 1:37 AM 20 Outdoor Skills Education 10/21/2020 1:2:44 PM 21 Bicycling, learning about plants etc 10/18/2020 9:57 PM	13	Painting outdoors		10/22/2020 5:51 PM
16 Hunting 10/22/2020 5:48 AM 17 Hunting. Deer, turkey, dove, duck 10/22/2020 1:37 AM 18 Na 10/21/2020 7:25 PM 19 picnicing 10/21/2020 12:44 PM 20 Outdoor Skills Education 10/21/2020 9:53 AM 21 Bicycling, learning about plants etc 10/18/2020 9:57 PM	14	Nature gardens		10/22/2020 4:56 PM
17Hunting. Deer, turkey, dove, duck10/22/2020 1:37 AM18Na10/21/2020 7:25 PM19picnicing10/21/2020 12:44 PM20Outdoor Skills Education10/21/2020 9:53 AM21Bicycling, learning about plants etc10/18/2020 9:57 PM	15	Camping		10/22/2020 3:53 PM
18 Na 10/21/2020 7:25 PM 19 picnicing 10/21/2020 12:44 PM 20 Outdoor Skills Education 10/21/2020 9:53 AM 21 Bicycling, learning about plants etc 10/18/2020 9:57 PM	16	Hunting		10/22/2020 5:48 AM
19 picnicing 10/21/2020 12:44 PM 20 Outdoor Skills Education 10/21/2020 9:53 AM 21 Bicycling, learning about plants etc 10/18/2020 9:57 PM	17	Hunting. Deer, turkey, dove, duck		10/22/2020 1:37 AM
20Outdoor Skills Education10/21/2020 9:53 AM21Bicycling, learning about plants etc10/18/2020 9:57 PM	18	Na		10/21/2020 7:25 PM
21 Bicycling, learning about plants etc 10/18/2020 9:57 PM	19	picnicing		10/21/2020 12:44 PM
	20	Outdoor Skills Education		10/21/2020 9:53 AM
22 Kayaks and canoes. No motorboats 10/18/2020 7:13 AM	21	Bicycling, learning about plants etc		10/18/2020 9:57 PM
	22	Kayaks and canoes. No motorboats		10/18/2020 7:13 AM

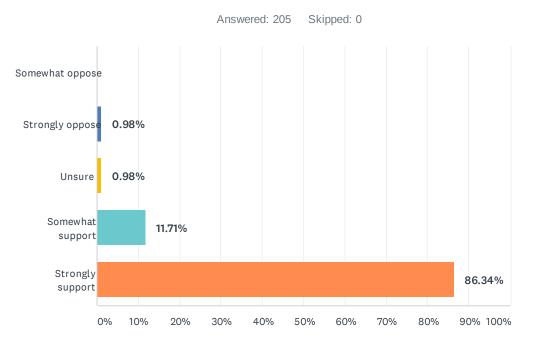
Q5 Which of the following amenities would you like to have in conserved natural areas?



ANSWER CHOICES	RESPONSES	
Other (please specify)	6.37%	13
Docks for boating and fishing	36.27%	74
Equipment rental	36.27%	74
Boardwalks	46.57%	95
Paved paths	47.06%	96
Camping areas	48.53%	99
Educational signage	59.80%	122
Bird watching/Wildlife viewing shelters	63.24%	129
Picnic areas	75.00%	153
Natural paths/trails	89.22%	182
Total Respondents: 204		

#	OTHER (PLEASE SPECIFY)	DATE
1	Children's Playground, trash cans	3/15/2021 2:08 PM
2	Natural sites that do not include large infrastructure, electrical, water, etc.	12/18/2020 7:18 AM
3	cycling	11/22/2020 12:30 PM
4	Nature photography	11/22/2020 10:23 AM
5	Bike repair station, accesible clean water throughout	11/13/2020 4:25 AM
6	ATV trails	11/12/2020 8:32 PM
7	Accessible areas for all	11/9/2020 10:21 AM
8	Horse riding like in Dallas	10/28/2020 11:24 AM
9	Conservation and biodiversity focused activities	10/28/2020 7:51 AM
10	Handicapped access	10/22/2020 5:54 PM
11	Units for hunting	10/22/2020 5:48 AM
12	Na	10/21/2020 7:25 PM
13	A place for young children to explore safely, by foot and/or by bike, without being injured by speeding cyclists (like on the Trinity trails)	10/8/2020 2:47 PM

Q6 In general, would you support or oppose the City of Fort Worth dedicating public funding for land conservation to protect natural areas, water, and wildlife in Fort Worth?



ANSWER CHOICES	RESPONSES	
Somewhat oppose	0.00%	0
Strongly oppose	0.98%	2
Unsure	0.98%	2
Somewhat support	11.71%	24
Strongly support	86.34%	177
TOTAL		205

Q7 Are there specific natural places or features around Fort Worth you would like to see protected for future generations? If so, where?

Answered: 80 Skipped: 125

ANSWER CHOICES	RESPONSES	
Suggestion #1	100.00%	80
Suggestion #2	53.75%	43
Suggestion #3	28.75%	23

#	SUGGESTION #1	DATE
1	Tandy Hills Natural Area	3/15/2021 2:08 PM
2	Lakes	3/15/2021 1:11 PM
3	Trinity River	3/15/2021 12:23 PM
4	Trinity River and its streams and other rivers that feed into it	2/15/2021 11:06 AM
5	Glenwood Park	2/11/2021 11:14 AM
6	trinity river	1/18/2021 8:05 PM
7	The native prairie around Benbrook	12/18/2020 7:18 AM
8	Botanical Gardens	12/12/2020 9:15 AM
9	Tandy hills	12/3/2020 7:43 PM
10	Gateway Park expansion would be nice.	12/3/2020 5:22 PM
11	I would like to see the trees protected all around Fort Worth there are too many homes and business that are destroying the trees ability to complete photosynthesis - by the over "trimming" of the trees taking away from the trees health and the beauty of the trees that they once had.	11/24/2020 9:54 AM
12	PARKS	11/24/2020 9:20 AM
13	Tandy Hills Natural Area	11/23/2020 3:09 PM
14	Glenwood Park	11/22/2020 10:02 PM
15	Glenwood Park	11/22/2020 7:02 PM
16	Tandy Hills	11/22/2020 3:03 PM
17	Casino Beach	11/22/2020 12:30 PM
18	I would like to see Glenwood park attached as a component to be preserved. There are owl that have nest in the park.	11/22/2020 10:23 AM
19	Trinity space for picnic & walking trails	11/22/2020 6:48 AM
20	Eagle mountain park	11/20/2020 4:33 PM
21	West fork ranch community	11/20/2020 4:29 PM
22	Open areas around residential neighborhoods	11/20/2020 4:04 PM
23	By wfr	11/20/2020 4:01 PM
24	Cobb Park	11/19/2020 8:41 PM
25	All of the Trinity Trails	11/18/2020 4:20 PM

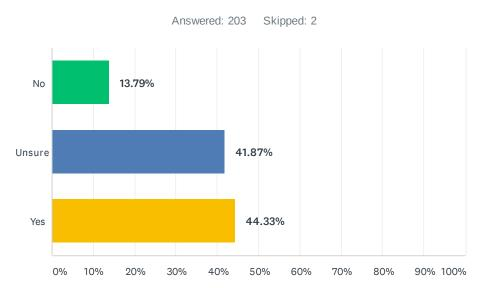
26	sycamore creek watershed trail	11/18/2020 11:26 AM
27	Evans Ave. Plaza	11/18/2020 6:44 AM
28	Lake Como Park and its surroundings	11/17/2020 3:54 PM
29	Trinity Trails	11/17/2020 10:25 AM
30	Ft worth nature center	11/14/2020 1:01 PM
31	Friends of Fort Worth Natural Center & Refuge	11/13/2020 12:03 PM
32	Near Benbrook area- expand the current park	11/13/2020 8:46 AM
33	Tandy Hills	11/13/2020 4:25 AM
34	Fort Worth Nature Center	11/12/2020 8:32 PM
35	Gateway park	11/12/2020 7:51 PM
36	Prairies	11/12/2020 7:07 PM
37	Lake Como Park	11/3/2020 4:14 PM
38	Samson Park	10/31/2020 9:32 PM
39	Chisholm Trail Community Park area	10/30/2020 7:20 PM
10	SW Fort Worth	10/30/2020 3:08 PM
11	Trinity Park	10/30/2020 12:20 PM
2	Trinity river	10/29/2020 11:54 AM
13	East side	10/28/2020 10:41 PM
4	Trinity River	10/28/2020 2:18 PM
5	Wildlife	10/28/2020 12:49 PM
6	Mary's Creek	10/28/2020 11:24 AM
17	Trails area around Rockwood Park Drive	10/28/2020 10:56 AM
18	Many areas West of 377 to Parker Co	10/28/2020 7:51 AM
19	Southwest FW	10/22/2020 9:50 PM
60	Trinity river	10/22/2020 5:51 PM
51	Burton Hills	10/22/2020 5:33 PM
52	Grassland on Bonds Ranch Road	10/22/2020 4:59 PM
53	Burton hills neighborhood trails	10/22/2020 4:56 PM
54	The cultural district	10/22/2020 4:31 PM
55	Riverways	10/22/2020 4:00 PM
56	Trinity Park, Duck Pond	10/22/2020 3:53 PM
57	Trinity Park	10/22/2020 3:14 PM
58	Marine creek area	10/21/2020 7:25 PM
59	Fort Worth Nature Center and Refuge	10/21/2020 6:23 PM
60	Stockyards area	10/21/2020 3:40 PM
61	River area	10/21/2020 3:29 PM
62	Trinity River	10/21/2020 2:13 PM
63	Fort Worth Nature Refuge	10/21/2020 12:51 PM

64	Along Trinity River	10/21/2020 10:18 AM
65	Riparian zones	10/21/2020 9:53 AM
66	Boat club golf nine hole	10/21/2020 9:50 AM
67	7407 Golf Club Drive	10/21/2020 9:48 AM
68	3300 Golf Club Drive (old back Nine of Fort Worth Country Club)	10/21/2020 8:31 AM
69	Trinity River Corridor	10/21/2020 6:21 AM
70	Property along Bonds Ranch Rd, west of Business 287, all the way to Morris Dido Newark Rd, that whole area	10/19/2020 8:21 AM
71	Tandy hills	10/18/2020 7:13 AM
72	Eagle mountain	10/17/2020 8:37 PM
73	Trinity River/Forest Park Area	10/16/2020 5:40 PM
74	Natural area with amenities on the Northside of Fort Worth	10/16/2020 2:48 PM
75	mark IV/Western Center	10/15/2020 4:21 PM
76	Cross timbers and prairie in west Fort Worth close to Walsh ranch	10/15/2020 12:36 AM
77	Trinity trails	10/14/2020 8:26 PM
78	As I get older I find myself enjoying the outdoors and I feel like we do very little about this and only care for the night life which for me kind get old not much going for fort Worth	10/13/2020 9:37 PM
79	Atlanta, GA is a great model for green spaces and an extensive in-town trail system (especially the old railroad tracks they converted to parks and paths).	10/8/2020 2:47 PM
80	Stella Rowan	10/8/2020 2:23 PM
#	SUGGESTION #2	DATE
1	Wildlife Parks	3/15/2021 1:11 PM
2	Fort Worth Nature Center & Refuge	3/15/2021 12:23 PM
3	Hillside Park	2/11/2021 11:14 AM
4	Sites around the Trinity River	12/18/2020 7:18 AM
5	Trinity River & Parks & Trails	12/12/2020 9:15 AM
6	Riverside Park improvements would be nice.	12/3/2020 5:22 PM
7	Marion Samson Park	11/23/2020 3:09 PM
8	Fort Worth Nature Center & Refuge	11/22/2020 12:30 PM
9	Fort Worth Nature Center	11/18/2020 4:20 PM
10	greenspace connection to downtown and Will Rodgers and Stockyard with Sycamore Creek	11/18/2020 11:26 AM
11	Southside Neighborhood	11/18/2020 6:44 AM
12	Some areas around lakes to establish walking and hiking paths	11/14/2020 1:01 PM
13	North Fort Worth	11/13/2020 8:46 AM
14	Trinity River Greenbelt; more trees on trail	11/13/2020 4:25 AM
15	SW Fort Worth	11/12/2020 8:32 PM
16	Samson Park	11/12/2020 7:51 PM
17	Trinity River bottomlands	11/12/2020 7:07 PM
18	Lake Como below the dam	11/3/2020 4:14 PM
19	Fort Worth recreational preserve	10/31/2020 9:32 PM

20	Heritage Park	10/30/2020 12:20 PM
21	Tandy Hills/Broadcast hill	10/29/2020 11:54 AM
22	Marshes	10/28/2020 2:18 PM
23	Open land - utilize parts of city already urbanized before planning on untouched land	10/28/2020 12:49 PM
24	Clear Fork Trinity River	10/28/2020 11:24 AM
25	Trails Area at 'Bomber Falls'	10/28/2020 10:56 AM
26	White Settlement beyond 820	10/28/2020 7:51 AM
27	West FW	10/22/2020 9:50 PM
28	RiverOaks trails	10/22/2020 5:51 PM
29	Samson Park	10/22/2020 5:33 PM
30	Samson park	10/22/2020 4:56 PM
31	wetlands	10/22/2020 4:00 PM
32	Near Greenbriar Recreation Center	10/22/2020 3:53 PM
33	Gateway Park South	10/22/2020 3:14 PM
34	Tandy Hills Natural Area	10/21/2020 6:23 PM
35	Heritaga park\	10/21/2020 3:40 PM
36	Trinity Trails and Parks	10/21/2020 12:51 PM
37	Native habitats	10/21/2020 9:53 AM
38	Marion Samson	10/18/2020 7:13 AM
39	marine creek	10/17/2020 8:37 PM
40	Areas near Gateway Park	10/16/2020 5:40 PM
41	Basswood/35 inside loop	10/15/2020 4:21 PM
42	Trinity river corridor near Dfw airport all the way south towards the centerport station	10/15/2020 12:36 AM
43	Carter Park Area	10/8/2020 2:23 PM
#	SUGGESTION #3	DATE
1	Broadcast Hill	11/23/2020 3:09 PM
2	Tandy Hills	11/22/2020 12:30 PM
3	invite trail sponsors and colloration with parks to manage	11/18/2020 11:26 AM
4	Fort Worth Area in between Lakeside and I-20	11/13/2020 8:46 AM
5	Marion Sansom Park	11/13/2020 4:25 AM
6	Fort Worth natural area	11/12/2020 7:51 PM
7	Cross Timbers	11/12/2020 7:07 PM
8	Trinity Park and trails	10/31/2020 9:32 PM
9	I'd like to see more done to encourage fishing as it has become a popular form of recreation around bodies of water.	10/30/2020 12:20 PM
10	Forested/tree habitats	10/28/2020 2:18 PM
11	Open prairie in Far West Fort Worth, open land in East Fort Worth	10/28/2020 11:24 AM
12	North FW	10/22/2020 9:50 PM
13	Trinity trails	10/22/2020 5:33 PM

14	Diamond hill Jarvis area	10/22/2020 4:56 PM
15	prairies	10/22/2020 4:00 PM
16	Rockwood Golf Course river area	10/22/2020 3:53 PM
17	Titus Paulsel Park	10/22/2020 3:14 PM
18	City parks system along the Trinity	10/21/2020 6:23 PM
19	Grove street area \	10/21/2020 3:40 PM
20	Outdoor skills education- These areas will be critical habitat for future stewards of natural places.	10/21/2020 9:53 AM
21	Cantrell Samson Rd/Old Denton Rd	10/15/2020 4:21 PM
22	Intact biological corridors that exist	10/15/2020 12:36 AM
23	Cobb Park	10/8/2020 2:23 PM

Q8 Would you be interested in volunteering with the Open Space Conservation Program in Fort Worth?



ANSWER CHOICES	RESPONSES	
No	13.79%	28
Unsure	41.87%	85
Yes	44.33%	90
TOTAL		203

Q9 What is your zip code?

Answered: 202 Skipped: 3

#	RESPONSES	DATE
1	76119	3/15/2021 2:09 PM
2	76119	3/15/2021 2:00 PM
3	76133	3/15/2021 1:42 PM
4	76119	3/15/2021 1:36 PM
5	76119	3/15/2021 1:30 PM
6	76134	3/15/2021 1:23 PM
7	76010	3/15/2021 1:16 PM
8	70108	3/15/2021 1:11 PM
9	76123	3/15/2021 12:50 PM
10	75206	3/15/2021 12:42 PM
11	76131	3/15/2021 12:35 PM
12	76110	3/15/2021 12:25 PM
13	76115	2/16/2021 9:06 AM
14	76102	2/15/2021 11:41 AM
15	76107	2/15/2021 11:06 AM
16	76115	2/13/2021 3:26 PM
17	76110	2/11/2021 6:07 PM
18	76105	2/11/2021 12:07 PM
19	76104	2/11/2021 11:15 AM
20	76134	2/11/2021 10:59 AM
21	76102	2/11/2021 10:56 AM
22	76110	1/30/2021 4:14 PM
23	76112	1/28/2021 5:39 PM
24	76131	1/24/2021 11:00 PM
25	76006	1/18/2021 8:05 PM
26	76085	12/18/2020 7:19 AM
27	76117	12/12/2020 9:16 AM
28	76036	12/7/2020 2:29 PM
29	76036	12/7/2020 1:25 PM
30	76036	12/5/2020 9:30 AM
31	76036	12/4/2020 3:28 PM
32	76036	12/4/2020 2:44 PM
33	76102	12/3/2020 8:22 PM

34	76103	12/3/2020 7:44 PM
35	76108	12/3/2020 7:37 PM
36	76111	12/3/2020 5:22 PM
37	76244	11/30/2020 2:11 PM
38	76133	11/24/2020 8:38 PM
39	76179	11/24/2020 12:16 PM
40	76107	11/24/2020 9:56 AM
41	76104	11/24/2020 9:21 AM
42	76105	11/23/2020 3:49 PM
43	76131	11/23/2020 11:42 AM
14	76116	11/23/2020 6:59 AM
45	76131	11/23/2020 6:39 AM
46	76104	11/22/2020 10:02 PM
47	76131	11/22/2020 7:02 PM
48	76104	11/22/2020 5:03 PM
19	76104	11/22/2020 3:04 PM
50	76104	11/22/2020 1:17 PM
51	76109	11/22/2020 12:30 PM
52	73131	11/22/2020 10:30 AM
53	76104	11/22/2020 10:24 AM
54	76104	11/22/2020 7:05 AM
55	76111	11/22/2020 6:48 AM
56	76131	11/21/2020 8:46 AM
57	76131	11/21/2020 7:55 AM
58	76131	11/21/2020 6:02 AM
59	76131	11/21/2020 6:02 AM
60	76131	11/20/2020 8:41 PM
61	76131	11/20/2020 7:12 PM
62	76131	11/20/2020 5:39 PM
63	76131	11/20/2020 4:44 PM
64	76131	11/20/2020 4:33 PM
65	76131	11/20/2020 4:30 PM
66	76131	11/20/2020 4:05 PM
67	76131	11/20/2020 4:01 PM
68	76131	11/20/2020 3:38 PM
69	76131	11/20/2020 3:28 PM
70	76131	11/20/2020 3:00 PM
71	76119	11/19/2020 8:42 PM

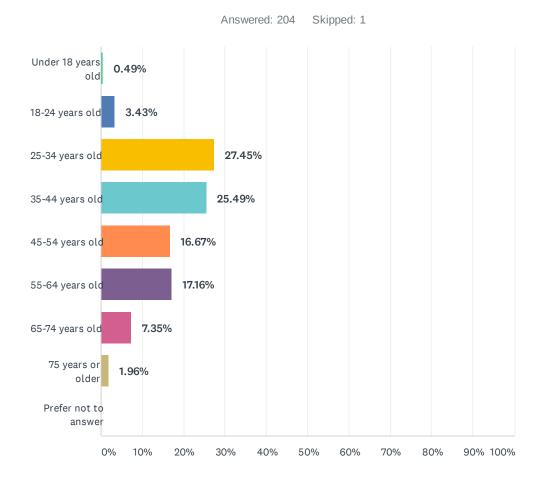
73 76114 11/18/2020 4/20 PM 74 76112 11/18/2020 1/2.30 FM 75 76119 11/18/2020 1/2.30 FM 76 76051 11/18/2020 4/2.0 AM 77 76051 11/18/2020 4/2.0 AM 78 76109 11/17/2020 10.49 FM 79 76112 11/17/2020 10.49 FM 80 76107 11/17/2020 11.2P M 81 75219 11/17/2020 11.2P M 82 76133 11/17/2020 11.2P M 83 76111 11/17/2020 10.2P M 84 76065 11/17/2020 10.2P M 85 7619 11/17/2020 10.2P M 86 7619 11/17/2020 10.2P M 87 76020 11/13/2020 10.2P M 88 76137 11/13/2020 10.2P M 89 76123 11/13/2020 10.2P M 81 76137 11/13/2020 10.2P M 82 76137 11/13/2020 10.2P M 83 76137 11/13/2020 10.2P M 84 76137 11/13/2020 10.2P M 85 76137 11/13/2020 10.2P M	72	76119	11/19/2020 6:47 PM
75 76119 11/18/2020 11:26 AM 76 76017 11/18/2020 6:45 AM 77 76051 11/18/2020 4:20 AM 78 76109 11/17/2020 10:49 PM 79 76112 11/17/2020 3:55 PM 80 76107 11/17/2020 11:24 PM 81 75219 11/17/2020 11:24 PM 82 76133 11/17/2020 11:24 PM 83 76111 11/17/2020 11:24 PM 84 76065 11/17/2020 10:25 AM 84 76065 11/17/2020 10:25 AM 85 76109 11/17/2020 10:25 AM 86 7604 11/17/2020 10:25 AM 87 76137 11/13/2020 10:24 AM 89 76133 11/13/2020 10:24 AM 89 76133 11/13/2020 10:24 AM 90 76020 11/13/2020 10:24 AM 91 76053 11/13/2020 10:24 AM 92 76114 11/13/2020 7:30 AM 93 76137 11/13/2020 7:30 AM 94 76116 11/12/2020 8:39 PM 95 76053 11/12/2020 8:39 PM </td <td>73</td> <td>76114</td> <td>11/18/2020 4:20 PM</td>	73	76114	11/18/2020 4:20 PM
76 76017 11/18/2020 6.45 AM 77 76061 11/18/2020 4.20 AM 78 76109 11/17/2020 10.49 PM 79 76112 11/17/2020 10.29 PM PM 80 76107 11/17/2020 3.55 PM 81 75219 11/17/2020 11.2 PM 82 76133 11/17/2020 11.2 PM 83 76111 11/17/2020 11.2 PM 84 76065 11/17/2020 11.2 PM 85 76109 11/17/2020 11.2 PM 86 76044 11/17/2020 10.25 AM 87 76040 11/17/2020 10.2 PM 87 76020 11/13/2020 10.2 QM 88 76031 11/13/2020 10.2 QM 89 76123 11/13/2020 10.2 QM 90 76020 11/13/2020 1.0 PM 91 76653 11/13/2020 1.0 PM 93 76137 11/13/2020 1.0 PM 94 76114 11/13/2020 7.3 MM 93 76137 11/13/2020 7.3 PM 94 76165 11/12/2020 7.5 PM 95 76053 11/12/2020 7.5 PM	74	76112	11/18/2020 12:30 PM
77 76051 11/13/2020 4:20 AM 78 76109 11/17/2020 10:49 PM 79 76112 11/17/2020 9:08 PM 80 76107 11/17/2020 3:35 PM 81 75219 11/17/2020 11:2 PM 82 76133 11/17/2020 11:2 PM 83 76111 11/17/2020 11:2 PM 84 76055 11/17/2020 11:2 PM 85 76109 11/17/2020 11:2 PM 86 76044 11/17/2020 11:2 PM 87 76020 11/17/2020 11:2 PM 88 76137 11/17/2020 11:2 PM 89 76109 11/17/2020 11:2 PM 89 76109 11/17/2020 11:2 PM 81 76109 11/17/2020 11:2 PM 82 76130 11/17/2020 11:0 PM 83 76137 11/13/2020 11:0 PM 84 76020 11/13/2020 11:0 PM 85 76137 11/13/2020 11:0 PM 90 76020 11/13/2020 11:0 PM 91 76137 11/13/2020 11:0 PM 92 76114 11/13/2020 01:0 PM	75	76119	11/18/2020 11:26 AM
78 76109 11/17/2020 10.49 PM 79 76112 11/17/2020 9.08 PM 80 76107 11/17/2020 3.55 PM 81 75219 11/17/2020 1.12 PM 82 76133 11/17/2020 10.25 AM 84 76065 11/17/2020 9.00 AM 85 76109 11/17/2020 9.00 AM 86 7604 11/17/2020 9.10 AM 87 76020 11/17/2020 9.10 AM 88 76137 11/17/2020 9.10 AM 89 76123 11/17/2020 9.10 AM 89 76123 11/17/2020 9.10 AM 90 76020 11/17/2020 9.10 AM 91 76020 11/17/2020 9.10 AM 92 76123 11/17/2020 9.10 AM 93 76137 11/17/2020 9.10 AM 94 76053 11/17/2020 9.10 AM 95 76136 11/17/2020 9.10 AM 96 76137 11/13/2020 7.20 AM 97 76123 11/12/2020 7.50 PM 98 76106 11/12/2020 7.50 PM 99 76105 11/12/2020 7.50 PM	76	76017	11/18/2020 6:45 AM
79 76112 11/17/2020 9.08 PM 80 76107 11/17/2020 3.55 PM 81 75219 11/17/2020 1.12 PM 82 76133 11/17/2020 1.12 AM 83 76111 11/17/2020 9.12 PM 84 76055 11/17/2020 9.12 AM 85 76109 11/17/2020 9.50 AM 86 76044 11/17/2020 10.12 AM 87 76020 11/13/2020 10.42 AM 89 76123 11/13/2020 10.42 AM 90 76020 11/13/2020 9.44 AM 91 76020 11/13/2020 7.47 AM 92 76114 11/13/2020 7.47 AM 93 76137 11/13/2020 7.45 AM 94 76161 11/13/2020 7.45 AM 95 76053 11/13/2020 7.45 PM 96 76135 11/13/2020 7.55 PM 97 76123 11/12/2020 7.55 PM 98 76106 11/12/2020 7.51 PM 100 76118 11/12/2020 7.51 PM 101 76116 11/12/2020 7.51 PM 102 76114 11/12/2020 7.50 PM	77	76051	11/18/2020 4:20 AM
80 76107 11/17/2020 3:55 PM 81 75219 11/17/2020 1:12 PM 82 76133 11/17/2020 1:12 PM 83 76111 11/17/2020 10:25 AM 84 76055 11/17/2020 3:49 PM 85 76109 11/14/2020 3:49 PM 86 76044 11/14/2020 1:01 PM 87 76020 11/13/2020 1:02 AM 88 76137 11/13/2020 1:02 AM 89 76123 11/13/2020 1:02 AM 90 76020 11/13/2020 1:02 AM 91 76053 11/13/2020 1:02 AM 92 76114 11/13/2020 1:02 AM 93 76137 11/13/2020 7:30 AM 94 76116 11/13/2020 7:30 PM 95 76053 11/12/2020 8:30 PM 96 76135 11/12/2020 7:51 PM 97 76123 11/12/2020 7:51 PM 98 76106 11/12/2020 7:25 PM 99 76105 11/12/2020 7:26 PM 101 76116 11/12/2020 7:26 PM	78	76109	11/17/2020 10:49 PM
81 75219 11/17/2020 1:12 PM 82 76133 11/17/2020 11:14 AM 83 76111 11/17/2020 10:25 AM 84 76055 11/17/2020 3:49 PM 85 76109 11/17/2020 1:01 PM 86 76044 11/14/2020 1:01 PM 87 76020 11/13/2020 1:02 AM 88 76137 11/13/2020 1:02 AM 90 76020 11/13/2020 1:02 AM 91 76053 11/13/2020 1:02 AM 92 76114 11/13/2020 1:02 AM 93 76137 11/13/2020 1:02 AM 94 76053 11/13/2020 1:02 AM 95 76053 11/13/2020 7:37 AM 94 76116 11/13/2020 7:30 AM 95 76053 11/12/2020 9:59 PM 96 76135 11/12/2020 9:59 PM 97 76123 11/12/2020 7:51 PM 98 76105 11/12/2020 7:51 PM 99 76105 11/12/2020 7:32 PM 91 76118 11/12/2020 7:32 PM 102 76118 11/12/2020 7:32 PM <tr< td=""><td>79</td><td>76112</td><td>11/17/2020 9:08 PM</td></tr<>	79	76112	11/17/2020 9:08 PM
82 76133 11/17/2020 11:14 AM 83 76111 11/17/2020 10:25 AM 84 76065 11/17/2020 9:50 AM 85 76109 11/14/2020 3:49 PM 86 76044 11/14/2020 1:21 PM 87 76020 11/13/2020 1:2:03 PM 88 76137 11/13/2020 1:2:03 PM 89 76123 11/13/2020 1:2:04 PM 90 76020 11/13/2020 1:2:03 PM 91 76053 11/13/2020 1:2:03 PM 92 76144 11/13/2020 1:2:04 PM 93 76137 11/13/2020 7:30 AM 94 76053 11/13/2020 7:30 AM 95 76053 11/12/2020 4:26 AM 94 76116 11/12/2020 4:26 AM 95 76053 11/12/2020 4:26 AM 96 76135 11/12/2020 7:59 PM 97 76123 11/12/2020 7:59 PM 98 76106 11/12/2020 7:29 PM 99 76105 11/12/2020 7:31 PM 101 76118 11/12	80	76107	11/17/2020 3:55 PM
83 76111 11/17/2020 10:25 AM 84 76065 11/17/2020 9:50 AM 85 76109 11/14/2020 3:49 PM 86 76044 11/14/2020 1:01 PM 87 76020 11/13/2020 1:2:03 PM 88 76137 11/13/2020 1:2:03 PM 89 76123 11/13/2020 9:24 AM 90 76020 11/13/2020 9:24 AM 91 76053 11/13/2020 7:47 AM 92 76114 11/13/2020 7:30 AM 93 76137 11/12/2020 8:50 PM 94 76116 11/12/2020 8:50 PM 95 76053 11/12/2020 8:39 PM 96 76135 11/12/2020 7:59 PM 97 76123 11/12/2020 7:59 PM 98 76106 11/12/2020 7:59 PM 99 76116 11/12/2020 7:59 PM 91 76123 11/12/2020 7:59 PM 92 76105 11/12/2020 7:59 PM 93 76106 11/12/2020 7:59 PM 94 76108 11/12/2020 7:20	81	75219	11/17/2020 1:12 PM
84 76065 11/17/2020 9:50 AM 85 76109 11/14/2020 3:49 PM 86 76044 11/14/2020 1:01 PM 87 76020 11/13/2020 1:2:03 PM 88 76137 11/13/2020 1:2:03 PM 89 76123 11/13/2020 9:24 AM 90 76020 11/13/2020 9:24 AM 91 76053 11/13/2020 7:47 AM 92 76114 11/13/2020 7:30 AM 93 76137 11/13/2020 9:59 PM 94 76116 11/12/2020 8:50 PM 95 76053 11/12/2020 8:39 PM 96 76135 11/12/2020 8:39 PM 97 76123 11/12/2020 7:59 PM 98 76108 11/12/2020 7:59 PM 99 76105 11/12/2020 7:59 PM 99 76108 11/12/2020 7:59 PM 100 7618 11/12/2020 7:26 PM 101 7616 11/12/2020 7:37 PM 102 76114 11/12/2020 7:26 PM 103 76020 11/12/2020 7:3	82	76133	11/17/2020 11:14 AM
85 76109 11/14/2020 3:49 PM 86 76044 11/14/2020 1:01 PM 87 76020 11/13/2020 1:2:03 PM 88 76137 11/13/2020 1:2:04 PM 89 76123 11/13/2020 9:24 AM 90 76020 11/13/2020 9:24 AM 91 76053 11/13/2020 7:47 AM 92 76114 11/13/2020 7:30 AM 93 76137 11/13/2020 9:59 PM 94 76116 11/12/2020 9:59 PM 95 76053 11/12/2020 9:59 PM 96 76135 11/12/2020 8:30 PM 97 76123 11/12/2020 8:32 PM 98 76108 11/12/2020 7:59 PM 99 76105 11/12/2020 7:59 PM 91 76116 11/12/2020 7:59 PM 92 76114 11/12/2020 7:51 PM 100 76118 11/12/2020 7:26 PM 101 76116 11/12/2020 7:26 PM 102 76114 11/12/2020 7:26 PM 103 76020 11/12/2020 7:26 PM 104 76006 11/12/2020 7:30 PM	83	76111	11/17/2020 10:25 AM
66 7604 11/14/2020 1:01 PM 87 76020 11/13/2020 12:03 PM 88 76137 11/13/2020 10:42 AM 99 76123 11/13/2020 9:24 AM 90 76020 11/13/2020 9:24 AM 91 76053 11/13/2020 9:24 AM 92 76114 11/13/2020 7:47 AM 93 76137 11/13/2020 7:30 AM 94 76116 11/12/2020 9:59 PM 95 76053 11/12/2020 9:59 PM 96 76135 11/12/2020 8:30 PM 97 76123 11/12/2020 8:32 PM 98 76108 11/12/2020 7:51 PM 100 76118 11/12/2020 7:51 PM 101 76161 11/12/2020 7:13 PM 102 76114 11/12/2020 7:26 PM 103 76020 11/12/2020 7:28 PM 104 76006 11/12/2020 7:20 AM 105 76132 11/12/2020 7:20 AM 106 76107 11/13/2020 1:02 24 M 105 76132 11/12/202	84	76065	11/17/2020 9:50 AM
87 76020 11/13/2020 12:03 PM 88 76137 11/13/2020 9:24 AM 89 76123 11/13/2020 9:24 AM 90 76020 11/13/2020 7:47 AM 91 76053 11/13/2020 7:47 AM 92 76114 11/13/2020 7:47 AM 93 76137 11/13/2020 7:47 AM 94 76116 11/12/2020 7:30 AM 95 76053 11/12/2020 9:59 PM 96 76135 11/12/2020 8:50 PM 97 76123 11/12/2020 8:32 PM 98 76108 11/12/2020 7:59 PM 99 76105 11/12/2020 7:51 PM 100 76118 11/12/2020 7:51 PM 101 76116 11/12/2020 7:26 PM 102 76114 11/12/2020 7:26 PM 103 76020 11/12/2020 7:26 PM 104 76006 11/12/2020 7:30 PM 105 76132 11/12/2020 7:30 PM 106 76107 11/12/2020 7:30 PM 106 76107 11/12/2020 7:20 AM 107 76123 11/12/2020 7:20 AM	85	76109	11/14/2020 3:49 PM
88 76137 11/13/2020 10.42 AM 89 76123 11/13/2020 9.24 AM 90 76020 11/13/2020 8.46 AM 91 76053 11/13/2020 7.47 AM 92 76114 11/13/2020 7.30 AM 93 76137 11/13/2020 7.30 AM 94 76116 11/12/2020 9.59 PM 95 76053 11/12/2020 8.50 PM 96 76135 11/12/2020 8.39 PM 97 76123 11/12/2020 8.32 PM 98 76108 11/12/2020 7.59 PM 99 76105 11/12/2020 7.59 PM 91 76123 11/12/2020 7.59 PM 92 76108 11/12/2020 7.59 PM 93 76108 11/12/2020 7.59 PM 94 76108 11/12/2020 7.51 PM 100 76118 11/12/2020 7.26 PM 101 76116 11/12/2020 7.26 PM 102 76114 11/12/2020 7.26 PM 103 76020 11/12/2020 7.26 PM 104 76006 11/12/2020 7.20 PM 105 76132 11/12/2020 7.20 AM	86	76044	11/14/2020 1:01 PM
89 76123 11/13/2020 9:24 AM 90 76020 11/13/2020 8:46 AM 91 76053 11/13/2020 7:47 AM 92 76114 11/13/2020 7:30 AM 93 76137 11/13/2020 9:59 PM 94 76116 11/12/2020 8:50 PM 95 76053 11/12/2020 8:50 PM 96 76135 11/12/2020 8:32 PM 97 76123 11/12/2020 7:51 PM 98 76108 11/12/2020 7:51 PM 99 76105 11/12/2020 7:51 PM 100 76118 11/12/2020 7:26 PM 101 76116 11/12/2020 7:51 PM 102 76114 11/12/2020 7:51 PM 103 76020 11/12/2020 7:26 PM 104 76006 11/12/2020 7:08 PM 105 76132 11/12/2020 7:08 PM 106 76107 11/12/2020 7:20 AM 107 76123 11/12/2020 7:20 AM 108 76107 11/12/2020 7:20 AM	87	76020	11/13/2020 12:03 PM
907602011/13/2020 8:46 AM917605311/13/2020 7:37 AM927611411/13/2020 7:30 AM937613711/13/2020 4:26 AM947611611/12/2020 9:59 PM957605311/12/2020 8:50 PM967613511/12/2020 8:39 PM977612311/12/2020 8:32 PM987610811/12/2020 7:51 PM1007611811/12/2020 7:51 PM1017611611/12/2020 7:26 PM1027611411/12/2020 7:31 PM1037602011/12/2020 7:08 PM1047600611/9/2020 10:22 AM1057613211/6/2020 2:30 PM1067610711/3/2020 4:15 PM1077612311/2/2020 7:20 AM1087610711/2/2020 7:20 PM	88	76137	11/13/2020 10:42 AM
917605311/13/2020 7:47 AM927611411/13/2020 7:30 AM937613711/13/2020 4:26 AM947611611/12/2020 9:59 PM957605311/12/2020 8:50 PM967613511/12/2020 8:32 PM977612311/12/2020 8:32 PM987610811/12/2020 7:59 PM997610511/12/2020 7:51 PM1007611811/12/2020 7:51 PM1017611611/12/2020 7:54 PM1027611411/12/2020 7:54 PM1037602011/12/2020 7:30 PM1047600611/9/2020 10:22 AM1057613211/6/2020 2:30 PM1067610711/3/2020 4:15 PM1077612311/12/2020 7:20 AM1087610711/2/2020 7:20 PM	89	76123	11/13/2020 9:24 AM
927611411/13/2020 7:30 AM937613711/13/2020 4:26 AM947611611/12/2020 9:59 PM957605311/12/2020 8:50 PM967613511/12/2020 8:39 PM977612311/12/2020 8:32 PM987610811/12/2020 7:59 PM997610511/12/2020 7:59 PM1007611811/12/2020 7:51 PM1017611611/12/2020 7:47 PM1027611411/12/2020 7:26 PM1037602011/12/2020 7:30 PM1047600611/9/2020 10:22 AM1057613211/6/2020 2:30 PM1067610711/3/2020 4:15 PM1077612311/2/2020 7:20 AM1087610710/31/2020 9:32 PM	90	76020	11/13/2020 8:46 AM
937613711/13/2020 4:26 AM947611611/12/2020 9:59 PM957605311/12/2020 8:50 PM967613511/12/2020 8:39 PM977612311/12/2020 8:32 PM987610811/12/2020 7:59 PM997610511/12/2020 7:51 PM1007611811/12/2020 7:47 PM1017611611/12/2020 7:47 PM1027611411/12/2020 7:32 PM1037602011/12/2020 7:08 PM1047600611/12/2020 7:08 PM1057613211/16/2020 2:30 PM1067610711/3/2020 4:15 PM1077612311/2/2020 7:20 AM1087610711/3/2020 9:32 PM	91	76053	11/13/2020 7:47 AM
947611611/12/2020 9:59 PM957605311/12/2020 8:50 PM967613511/12/2020 8:39 PM977612311/12/2020 8:32 PM987610811/12/2020 7:59 PM997610511/12/2020 7:51 PM1007611811/12/2020 7:26 PM1017611611/12/2020 7:26 PM1027611411/12/2020 7:26 PM1037602011/12/2020 7:08 PM1047600611/9/2020 10:22 AM1057613211/6/2020 2:30 PM1067610711/3/2020 4:15 PM1077612311/2/2020 7:20 AM1087610711/3/2020 9:32 PM	92	76114	11/13/2020 7:30 AM
957605311/12/2020 8:50 PM967613511/12/2020 8:39 PM977612311/12/2020 8:32 PM987610811/12/2020 7:59 PM997610511/12/2020 7:51 PM1007611811/12/2020 7:26 PM1017611611/12/2020 7:26 PM1027611411/12/2020 7:13 PM1037602011/12/2020 7:08 PM1047600611/12/2020 7:08 PM1057613211/6/2020 2:30 PM1067610711/3/2020 4:15 PM1077612311/2/2020 7:20 AM1087610711/3/2020 9:32 PM	93	76137	11/13/2020 4:26 AM
967613511/12/2020 8:39 PM977612311/12/2020 8:32 PM987610811/12/2020 7:59 PM997610511/12/2020 7:51 PM1007611811/12/2020 7:47 PM1017611611/12/2020 7:26 PM1027611411/12/2020 7:13 PM1037602011/12/2020 7:08 PM1047600611/9/2020 10:22 AM1057613211/6/2020 2:30 PM1067610711/3/2020 4:15 PM1077612311/2/2020 7:20 AM1087610710/31/2020 9:32 PM	94	76116	11/12/2020 9:59 PM
977612311/12/2020 8:32 PM987610811/12/2020 7:59 PM997610511/12/2020 7:51 PM1007611811/12/2020 7:47 PM1017611611/12/2020 7:26 PM1027611411/12/2020 7:13 PM1037602011/12/2020 7:08 PM1047600611/9/2020 10:22 AM1057613211/6/2020 2:30 PM1067610711/3/2020 4:15 PM1077612311/2/2020 7:20 AM1087610710/31/2020 9:32 PM	95	76053	11/12/2020 8:50 PM
987610811/12/2020 7:59 PM997610511/12/2020 7:51 PM1007611811/12/2020 7:47 PM1017611611/12/2020 7:26 PM1027611411/12/2020 7:13 PM1037602011/12/2020 7:08 PM1047600611/9/2020 10:22 AM1057613211/6/2020 2:30 PM1067610711/3/2020 4:15 PM1077612311/2/2020 7:20 AM1087610710/31/2020 9:32 PM	96	76135	11/12/2020 8:39 PM
997610511/12/2020 7:51 PM1007611811/12/2020 7:47 PM1017611611/12/2020 7:26 PM1027611411/12/2020 7:13 PM1037602011/12/2020 7:08 PM1047600611/9/2020 10:22 AM1057613211/6/2020 2:30 PM1067610711/3/2020 4:15 PM1077612311/2/2020 7:20 AM1087610710/31/2020 9:32 PM	97	76123	11/12/2020 8:32 PM
1007611811/12/2020 7:47 PM1017611611/12/2020 7:26 PM1027611411/12/2020 7:13 PM1037602011/12/2020 7:08 PM1047600611/9/2020 10:22 AM1057613211/6/2020 2:30 PM1067610711/3/2020 4:15 PM1077612311/2/2020 7:20 AM1087610710/31/2020 9:32 PM	98	76108	11/12/2020 7:59 PM
1017611611/12/2020 7:26 PM1027611411/12/2020 7:13 PM1037602011/12/2020 7:08 PM1047600611/9/2020 10:22 AM1057613211/6/2020 2:30 PM1067610711/3/2020 4:15 PM1077612311/2/2020 7:20 AM1087610710/31/2020 9:32 PM	99	76105	11/12/2020 7:51 PM
1027611411/12/2020 7:13 PM1037602011/12/2020 7:08 PM1047600611/9/2020 10:22 AM1057613211/6/2020 2:30 PM1067610711/3/2020 4:15 PM1077612311/2/2020 7:20 AM1087610710/31/2020 9:32 PM	100	76118	11/12/2020 7:47 PM
1037602011/12/2020 7:08 PM1047600611/9/2020 10:22 AM1057613211/6/2020 2:30 PM1067610711/3/2020 4:15 PM1077612311/2/2020 7:20 AM1087610710/31/2020 9:32 PM	101	76116	11/12/2020 7:26 PM
1047600611/9/2020 10:22 AM1057613211/6/2020 2:30 PM1067610711/3/2020 4:15 PM1077612311/2/2020 7:20 AM1087610710/31/2020 9:32 PM	102	76114	11/12/2020 7:13 PM
1057613211/6/2020 2:30 PM1067610711/3/2020 4:15 PM1077612311/2/2020 7:20 AM1087610710/31/2020 9:32 PM	103	76020	11/12/2020 7:08 PM
106 76107 11/3/2020 4:15 PM 107 76123 11/2/2020 7:20 AM 108 76107 10/31/2020 9:32 PM	104	76006	11/9/2020 10:22 AM
107 76123 11/2/2020 7:20 AM 108 76107 10/31/2020 9:32 PM	105	76132	11/6/2020 2:30 PM
108 76107 10/31/2020 9:32 PM	106	76107	11/3/2020 4:15 PM
	107	76123	11/2/2020 7:20 AM
109 76123 10/30/2020 7:20 PM	108	76107	10/31/2020 9:32 PM
	109	76123	10/30/2020 7:20 PM

110	76106	10/30/2020 3:11 PM
111	76132	10/30/2020 3:08 PM
112	76131	10/30/2020 3:01 PM
113	76247	10/30/2020 2:24 PM
114	76117	10/30/2020 12:37 PM
115	76102	10/30/2020 12:20 PM
116	76107	10/29/2020 12:24 PM
117	76103	10/29/2020 11:55 AM
118	76182	10/29/2020 7:46 AM
119	76103	10/28/2020 10:43 PM
120	76080	10/28/2020 9:38 PM
121	75219	10/28/2020 9:15 PM
122	76131	10/28/2020 7:22 PM
123	76107	10/28/2020 5:21 PM
124	76133	10/28/2020 4:58 PM
125	76155	10/28/2020 2:19 PM
126	76115	10/28/2020 12:56 PM
127	76133	10/28/2020 12:49 PM
128	76008	10/28/2020 11:25 AM
129	76107	10/28/2020 10:57 AM
130	76103	10/28/2020 10:06 AM
131	76116	10/28/2020 9:39 AM
132	76036	10/28/2020 9:32 AM
133	76105	10/28/2020 8:01 AM
134	76110	10/28/2020 7:52 AM
135	76135	10/28/2020 6:06 AM
136	76104	10/26/2020 3:36 PM
137	76140	10/23/2020 8:35 AM
138	76123	10/22/2020 9:51 PM
139	76112	10/22/2020 6:32 PM
140	76111	10/22/2020 6:12 PM
141	76107	10/22/2020 5:55 PM
142	76164	10/22/2020 5:51 PM
143	76114	10/22/2020 5:33 PM
144	76107	10/22/2020 4:59 PM
144 145	76107 76114	10/22/2020 4:59 PM 10/22/2020 4:57 PM

111 76132 10/30/2020 3.08 PM 112 76131 10/30/2020 3.01 PM 113 76247 10/30/2020 1.23 PM 114 76107 10/30/2020 1.23 PM 115 76102 10/30/2020 1.23 PM 116 76107 10/29/2020 1.23 PM 117 76103 10/29/2020 1.23 PM 118 76182 10/29/2020 1.43 PM 119 76103 10/29/2020 1.43 PM 120 76080 10/29/2020 1.43 PM 121 75219 10/28/2020 1.43 PM 122 76131 10/28/2020 1.43 PM 123 76197 10/28/2020 1.43 PM 124 76133 10/28/2020 1.43 PM 125 76155 10/28/2020 1.52 PM 126 76131 10/28/2020 1.24 PM 127 76133 10/28/2020 1.25 PM 128 76066 10/28/2020 1.25 PM 129 76107 10/28/2020 1.25 AM 130 76133 10/28/2020 1.25 AM 132 76133 10/28/2020 1.25 AM 133 76105 10/28/2020 1.05 AM <th>110</th> <th>76106</th> <th>10/30/2020 3:11 PM</th>	110	76106	10/30/2020 3:11 PM
113 76247 10/30/2020 2:24 PM 114 76117 10/30/2020 12:37 PM 115 76102 10/30/2020 12:20 PM 116 76107 10/29/2020 12:24 PM 117 76103 10/29/2020 12:37 PM 118 76102 10/29/2020 12:24 PM 119 76103 10/29/2020 12:37 PM 119 76103 10/29/2020 12:34 PM 119 76103 10/29/2020 7:46 AM 120 76680 10/28/2020 9:38 PM 121 75219 10/28/2020 9:32 PM 122 76131 10/28/2020 9:32 PM 123 76107 10/28/2020 5:21 PM 124 76133 10/28/2020 5:21 PM 125 76155 10/28/2020 5:21 PM 126 76115 10/28/2020 5:21 PM 127 76133 10/28/2020 12:56 PM 128 76060 10/28/2020 12:54 PM 129 76103 10/28/2020 10:26 AM 130 76103 10/28/2020 10:26 AM 131 76116 10/28/2020 10:26 AM 132 76036 10/28/2020	111	76132	10/30/2020 3:08 PM
114 76117 10/30/2020 12:37 PM 115 76102 10/30/2020 12:20 PM 116 76107 10/29/2020 12:24 PM 117 76103 10/29/2020 12:24 PM 118 76182 10/29/2020 12:24 PM 119 76103 10/29/2020 12:55 AM 119 76103 10/29/2020 7:46 AM 120 76080 10/28/2020 9:33 PM 121 75219 10/28/2020 9:32 PM 122 76131 10/28/2020 9:32 PM 124 76133 10/28/2020 9:32 PM 125 76155 10/28/2020 12:26 PM 126 76151 10/28/2020 12:26 PM 127 76133 10/28/2020 12:26 PM 128 76008 10/28/2020 12:26 PM 129 76107 10/28/2020 12:56 PM 127 76133 10/28/2020 12:56 PM 138 76103 10/28/2020 12:56 PM 139 76103 10/28/2020 12:56 PM 131 76116 10/28/2020 12:57 AM 132 76103 10/28/2020 10:57 AM 133 76103 10/28/	112	76131	10/30/2020 3:01 PM
115 76102 10/30/2020 12:20 PM 116 76107 10/29/2020 12:24 PM 117 76103 10/29/2020 11:55 AM 118 76182 10/29/2020 7:46 AM 119 76103 10/29/2020 7:46 AM 120 76680 10/28/2020 9:38 PM 121 75219 10/28/2020 7:22 PM 122 76131 10/28/2020 7:22 PM 123 76107 10/28/2020 7:22 PM 124 76133 10/28/2020 1:25 PM 125 76155 10/28/2020 1:25 PM 126 76113 10/28/2020 1:25 PM 127 76133 10/28/2020 1:25 PM 128 76008 10/28/2020 1:25 PM 129 76107 10/28/2020 1:25 PM 130 76103 10/28/2020 1:25 PM 131 76116 10/28/2020 1:25 PM 132 76008 10/28/2020 1:25 AM 133 76107 10/28/2020 1:25 AM 134 76116 10/28/2020 1:05 AM 135 76135 10/28/2020 1:05 AM 136 76104 10/28/2020 0:05 PM<	113	76247	10/30/2020 2:24 PM
116 76107 10/29/2020 12:24 PM 117 76103 10/29/2020 11:55 AM 118 76182 10/29/2020 7:46 AM 119 76103 10/28/2020 10:43 PM 120 76000 10/28/2020 9:39 PM 121 75219 10/28/2020 9:39 PM 122 76131 10/28/2020 7:22 PM 123 76107 10/28/2020 7:22 PM 124 76133 10/28/2020 7:22 PM 125 76155 10/28/2020 12:49 PM 126 76115 10/28/2020 12:56 PM 127 76133 10/28/2020 12:49 PM 128 76008 10/28/2020 12:49 PM 129 76107 10/28/2020 12:56 PM 129 76103 10/28/2020 10:57 AM 129 76104 10/28/2020 10:57 AM 130 76103 10/28/2020 10:57 AM 131 76116 10/28/2020 10:57 AM 132 76036 10/28/2020 10:57 AM 133 76105 10/28/2020 10:57 AM 134 76110 10/28/2020 10:53 PM 135 76135 10/28/2	114	76117	10/30/2020 12:37 PM
117 76103 10/29/2020 11:55 AM 118 76182 10/29/2020 7:46 AM 119 76103 10/28/2020 10:43 PM 120 76080 10/28/2020 9:38 PM 121 75219 10/28/2020 7:22 PM 122 76131 10/28/2020 7:22 PM 123 76107 10/28/2020 7:22 PM 124 76133 10/28/2020 7:22 PM 125 76155 10/28/2020 7:22 PM 126 76115 10/28/2020 7:22 PM 127 76133 10/28/2020 12:56 PM 128 76008 10/28/2020 12:56 PM 129 76107 10/28/2020 10:57 AM 130 76107 10/28/2020 10:57 AM 131 761616 10/28/2020 10:57 AM 132 76036 10/28/2020 10:57 AM 133 76115 10/28/2020 3:36 PM 134 76116 10/28/202	115	76102	10/30/2020 12:20 PM
118 76182 10/29/2020 7.46 AM 119 76103 10/28/2020 10.43 PM 120 76080 10/28/2020 9.38 PM 121 75219 10/28/2020 9.15 PM 122 76131 10/28/2020 5.21 PM 123 76107 10/28/2020 5.21 PM 124 76133 10/28/2020 1.25 PM 125 76155 10/28/2020 1.25 PM 126 76115 10/28/2020 1.25 PM 127 76133 10/28/2020 1.25 PM 128 76008 10/28/2020 1.25 PM 129 76107 10/28/2020 1.25 PM 130 76133 10/28/2020 1.25 PM 131 76161 10/28/2020 1.25 PM 132 76008 10/28/2020 1.25 PM 133 76103 10/28/2020 1.05 FAM 134 76116 10/28/2020 1.05 FAM 133 76105 10/28/2020 1.05 AM 134 76116 10/28/2020 1.5 PM 135 76135 10/28/2020 1.5 AM 136 76140 10/28/2020 3.5 PM 137 76140 10/28/2020 3.5 PM	116	76107	10/29/2020 12:24 PM
119 76103 10/28/2020 10.43 PM 120 76080 10/28/2020 9.38 PM 121 75219 10/28/2020 9.15 PM 122 76131 10/28/2020 7.22 PM 123 76107 10/28/2020 5.21 PM 124 76133 10/28/2020 2.15 PM 125 76155 10/28/2020 12.56 PM 126 76115 10/28/2020 12.56 PM 127 76133 10/28/2020 12.56 PM 128 76008 10/28/2020 12.56 PM 129 76107 10/28/2020 12.57 AM 130 76103 10/28/2020 10.57 AM 131 76161 10/28/2020 10.56 AM 132 76036 10/28/2020 9.39 AM 133 76105 10/28/2020 9.32 AM 134 76110 10/28/2020 9.32 AM 135 76135 10/28/2020 3.36 PM 136 7614 10/22/2020 6.66 AM 137 76140 10/22/2020 8.35 AM 138 7612 10/22/2020 8.35 PM 139 76112 10/22/2020 8.35 PM 140 76110 10/22/2020 5.55	117	76103	10/29/2020 11:55 AM
120 76090 10/28/2020 9:38 PM 121 75219 10/28/2020 9:15 PM 122 76131 10/28/2020 7:22 PM 123 76107 10/28/2020 5:21 PM 124 76133 10/28/2020 2:19 PM 125 76155 10/28/2020 2:19 PM 126 76115 10/28/2020 1:2:60 PM 127 76133 10/28/2020 1:2:60 PM 128 76008 10/28/2020 1:2:49 PM 129 76107 10/28/2020 1:2:49 PM 128 76008 10/28/2020 1:0:57 AM 139 76107 10/28/2020 1:0:57 AM 131 76116 10/28/2020 1:0:54 AM 132 76036 10/28/2020 1:0:54 AM 133 76105 10/28/2020 1:0:54 AM 134 76110 10/28/2020 1:0:54 AM 135 76135 10/28/2020 1:35 AM 136 76140 10/28/2020 1:52 AM 137 76140 10/22/2020 5:51 PM 138 76123 10/22/2020 5:51 PM 139 76	118	76182	10/29/2020 7:46 AM
121 75219 10/28/2020 9:15 PM 122 76131 10/28/2020 7:22 PM 123 76107 10/28/2020 5:21 PM 124 76133 10/28/2020 2:19 PM 125 76155 10/28/2020 2:19 PM 126 76115 10/28/2020 12:56 PM 127 76133 10/28/2020 12:56 PM 128 76008 10/28/2020 12:54 AM 129 76107 10/28/2020 10:57 AM 130 76103 10/28/2020 10:57 AM 131 76116 10/28/2020 10:06 AM 132 76036 10/28/2020 9:32 AM 133 76105 10/28/2020 9:32 AM 134 76110 10/28/2020 9:32 AM 135 76135 10/28/2020 9:32 AM 136 76104 10/28/2020 8:36 AM 137 76140 10/28/2020 8:35 AM 138 76123 10/28/2020 8:35 AM 139 76112 10/22/2020 8:35 AM 140 76107 10/22/2020 8:35 PM 141 76107 10/22/2020 8:35 PM 142 76164 10/22/2020 5:55	119	76103	10/28/2020 10:43 PM
122 76131 10/28/2020 7.22 PM 123 76107 10/28/2020 6.21 PM 124 76133 10/28/2020 2.19 PM 125 76155 10/28/2020 12.56 PM 127 76133 10/28/2020 12.56 PM 128 76008 10/28/2020 12.54 PM 129 76107 10/28/2020 12.54 PM 130 76103 10/28/2020 10.57 AM 131 76116 10/28/2020 10.06 AM 131 76116 10/28/2020 9.32 AM 133 76105 10/28/2020 8.35 AM 134 76110 10/28/2020 8.35 AM 135 76135 10/28/2020 8.35 AM 136 76140 10/22/2020 8.35 AM 137 76140 10/22/2020 8.35 AM 138 7612 10/22/2020 8.35 AM 139 76112 10/22/2020 8.35 PM 141 76107 10/22/2020 8.55 PM 142 76164 10/22/2020 5.51 PM 143 76114 10/22/2020 4.52 PM 144 76107 10/22/2020 4.53 PM 144 76107 10/22/2020 4.53 P	120	76080	10/28/2020 9:38 PM
123 76107 10/28/2020 5.21 PM 124 76133 10/28/2020 2.19 PM 125 76155 10/28/2020 12.56 PM 127 76133 10/28/2020 12.56 PM 128 76008 10/28/2020 12.54 PM 129 76107 10/28/2020 13.25 AM 130 76103 10/28/2020 10.57 AM 131 76116 10/28/2020 10.06 AM 133 76103 10/28/2020 9.32 AM 134 76110 10/28/2020 9.32 AM 135 76135 10/28/2020 9.32 AM 136 76104 10/28/2020 9.32 AM 137 76140 10/28/2020 9.32 AM 138 7612 10/28/2020 9.51 PM 139 76140 10/28/2020 9.53 AM 138 7612 10/22/2020 6.32 PM 140 76111 10/22/2020 5.55 PM 141 76107 10/22/2020 5.55 PM 142 76164 10/22/2020 5.51 PM 143 76114 10/22/2020 5.51 PM 144 76107 10/22/2020 5.53 PM 144 76107 10/22/2020 5.51 PM	121	75219	10/28/2020 9:15 PM
124 76133 10/28/2020 4:58 PM 125 76155 10/28/2020 2:19 PM 126 76115 10/28/2020 12:56 PM 127 76133 10/28/2020 12:49 PM 128 76008 10/28/2020 12:54 AM 129 76107 10/28/2020 10:57 AM 130 76103 10/28/2020 9:39 AM 131 76116 10/28/2020 9:39 AM 132 76036 10/28/2020 9:32 AM 133 76105 10/28/2020 9:32 AM 134 76110 10/28/2020 9:32 AM 135 76135 10/28/2020 9:32 AM 136 76104 10/28/2020 9:32 AM 137 76140 10/28/2020 9:32 AM 138 7612 10/28/2020 8:35 AM 139 76140 10/28/2020 8:35 AM 139 7612 10/22/2020 9:51 PM 140 76107 10/22/2020 5:55 PM 142 76164 10/22/2020 5:55 PM 143 76114 10/22/2020 5:51 PM 144 76107 10/22/2020 5:33 PM 144 76107 10/22/2020 4:57 PM </td <td>122</td> <td>76131</td> <td>10/28/2020 7:22 PM</td>	122	76131	10/28/2020 7:22 PM
1257615510/28/2020 2:19 PM1267611510/28/2020 12:56 PM1277613310/28/2020 12:49 PM1287600810/28/2020 12:49 PM1297610710/28/2020 10:57 AM1307610310/28/2020 10:66 AM1317611610/28/2020 9:39 AM1327603610/28/2020 9:32 AM1337610510/28/2020 7:52 AM1347611010/28/2020 7:52 AM1357613510/28/2020 7:52 AM1367610410/28/2020 3:36 PM1377614010/22/2020 8:35 AM1387612310/22/2020 8:35 AM1397611210/22/2020 6:32 PM1407611110/22/2020 6:32 PM1417610710/22/2020 5:55 PM1427616410/22/2020 5:55 PM1437611410/22/2020 5:51 PM1447610710/22/2020 5:33 PM1447610710/22/2020 5:37 PM1457611410/22/2020 5:37 PM1467613110/22/2020 5:37 PM	123	76107	10/28/2020 5:21 PM
126 76115 10/28/2020 12:56 PM 127 76133 10/28/2020 12:49 PM 128 76008 10/28/2020 11:25 AM 129 76107 10/28/2020 10:57 AM 130 76103 10/28/2020 10:66 AM 131 76116 10/28/2020 9:39 AM 132 76036 10/28/2020 9:32 AM 133 76105 10/28/2020 9:32 AM 134 76110 10/28/2020 7:52 AM 135 76135 10/28/2020 7:52 AM 136 76104 10/28/2020 3:36 PM 137 76140 10/28/2020 8:35 AM 138 7612 10/22/2020 8:35 AM 139 76112 10/22/2020 8:35 AM 140 76111 10/22/2020 8:35 AM 141 76107 10/22/2020 6:32 PM 142 76164 10/22/2020 5:55 PM 142 76164 10/22/2020 5:51 PM 143 76114 10/22/2020 5:51 PM 144 76107 10/22/2020 5:51 PM 144 76107 10/22/2020 5:51 PM 145 76114 10/22/2020 4:57 PM	124	76133	10/28/2020 4:58 PM
1277613310/28/2020 12:49 PM1287600810/28/2020 11:25 AM1297610710/28/2020 10:57 AM1307610310/28/2020 10:06 AM1317611610/28/2020 9:39 AM1327603610/28/2020 9:32 AM1337610510/28/2020 7:52 AM1347611010/28/2020 7:52 AM1357613510/28/2020 7:52 AM1367610410/28/2020 3:36 PM1377614010/22/2020 8:35 AM1387612310/22/2020 9:51 PM1397611210/22/2020 5:55 PM1417610710/22/2020 5:55 PM1437611410/22/2020 5:51 PM1447610710/22/2020 5:51 PM1457611410/22/2020 5:51 PM1467613110/22/2020 4:52 PM	125	76155	10/28/2020 2:19 PM
1287600810/28/2020 11:25 AM1297610710/28/2020 10:57 AM1307610310/28/2020 10:06 AM1317611610/28/2020 9:39 AM1327603610/28/2020 9:32 AM1337610510/28/2020 8:01 AM1347611010/28/2020 7:52 AM1357613510/28/2020 7:52 AM1367610410/28/2020 8:06 AM1377614010/28/2020 8:35 AM1387612310/22/2020 8:35 AM1397611210/22/2020 8:32 PM1407611110/22/2020 6:32 PM1417610710/22/2020 5:55 PM1427616410/22/2020 5:55 PM1447610710/22/2020 5:55 PM1457611410/22/2020 4:57 PM1467613110/22/2020 4:52 PM	126	76115	10/28/2020 12:56 PM
1297610710/28/2020 10:57 AM1307610310/28/2020 10:06 AM1317611610/28/2020 9:39 AM1327603610/28/2020 9:32 AM1337610510/28/2020 8:01 AM1347611010/28/2020 7:52 AM1357613510/28/2020 6:06 AM1367610410/28/2020 8:35 AM1377614010/22/2020 8:35 AM1387612310/22/2020 6:32 PM1407611110/22/2020 6:32 PM1417610710/22/2020 5:55 PM1427616410/22/2020 5:55 PM1437611410/22/2020 5:33 PM1447610710/22/2020 4:59 PM1457611410/22/2020 4:59 PM1467613110/22/2020 4:32 PM	127	76133	10/28/2020 12:49 PM
1307610310/28/2020 10:06 AM1317611610/28/2020 9:39 AM1327603610/28/2020 9:32 AM1337610510/28/2020 8:01 AM1347611010/28/2020 7:52 AM1357613510/28/2020 6:06 AM1367610410/26/2020 3:36 PM1377614010/22/2020 9:51 PM1387612310/22/2020 9:51 PM1397611210/22/2020 6:32 PM1407611110/22/2020 6:32 PM1417610710/22/2020 5:55 PM1427616410/22/2020 5:55 PM1437611410/22/2020 4:59 PM1447610710/22/2020 4:59 PM1457611410/22/2020 4:59 PM1467613110/22/2020 4:57 PM	128	76008	10/28/2020 11:25 AM
1317611610/28/2020 9:39 AM1327603610/28/2020 9:32 AM1337610510/28/2020 8:01 AM1347611010/28/2020 7:52 AM1357613510/28/2020 6:06 AM1367610410/28/2020 8:35 AM1377614010/22/2020 8:35 AM1387612310/22/2020 9:51 PM1397611210/22/2020 6:12 PM1407611110/22/2020 6:12 PM1417610710/22/2020 5:55 PM1427616410/22/2020 5:33 PM1447610710/22/2020 4:57 PM1457611410/22/2020 4:57 PM1467613110/22/2020 4:52 PM	129	76107	10/28/2020 10:57 AM
1327603610/28/2020 9:32 AM1337610510/28/2020 8:01 AM1347611010/28/2020 7:52 AM1357613510/28/2020 6:06 AM1367610410/26/2020 3:36 PM1377614010/22/2020 8:35 AM1387612310/22/2020 9:51 PM1397611210/22/2020 6:32 PM1407611110/22/2020 6:32 PM1417610710/22/2020 5:55 PM1427616410/22/2020 5:55 PM1437611410/22/2020 5:51 PM1447610710/22/2020 5:37 PM1457611410/22/2020 4:57 PM1467613110/22/2020 4:57 PM	130	76103	10/28/2020 10:06 AM
1337610510/28/2020 8:01 AM1347611010/28/2020 7:52 AM1357613510/28/2020 6:06 AM1367610410/26/2020 3:36 PM1377614010/23/2020 8:35 AM1387612310/22/2020 9:51 PM1397611210/22/2020 6:32 PM1407611110/22/2020 6:32 PM1417610710/22/2020 6:55 PM1427616410/22/2020 5:55 PM1437611410/22/2020 5:35 PM1447610710/22/2020 5:35 PM1457611410/22/2020 4:57 PM1467613110/22/2020 4:32 PM	131	76116	10/28/2020 9:39 AM
1347611010/28/2020 7:52 AM1357613510/28/2020 6:06 AM1367610410/26/2020 3:36 PM1377614010/23/2020 8:35 AM1387612310/22/2020 9:51 PM1397611210/22/2020 6:32 PM1407611110/22/2020 6:32 PM1417610710/22/2020 5:55 PM1427616410/22/2020 5:51 PM1437611410/22/2020 5:33 PM1447610710/22/2020 5:33 PM1457611410/22/2020 4:57 PM1467613110/22/2020 4:32 PM	132	76036	10/28/2020 9:32 AM
1357613510/28/2020 6:06 AM1367610410/26/2020 3:36 PM1377614010/23/2020 8:35 AM1387612310/22/2020 9:51 PM1397611210/22/2020 6:32 PM1407611110/22/2020 6:12 PM1417610710/22/2020 5:55 PM1427616410/22/2020 5:51 PM1437611410/22/2020 5:33 PM1447610710/22/2020 5:33 PM1457611410/22/2020 4:59 PM1467613110/22/2020 4:32 PM	133	76105	10/28/2020 8:01 AM
1367610410/26/2020 3:36 PM1377614010/23/2020 8:35 AM1387612310/22/2020 9:51 PM1397611210/22/2020 6:32 PM1407611110/22/2020 6:32 PM1417610710/22/2020 5:55 PM1427616410/22/2020 5:51 PM1437611410/22/2020 5:33 PM1447610710/22/2020 5:33 PM1457611410/22/2020 4:57 PM1457613110/22/2020 4:32 PM	134	76110	10/28/2020 7:52 AM
1377614010/23/2020 8:35 AM1387612310/22/2020 9:51 PM1397611210/22/2020 6:32 PM1407611110/22/2020 6:12 PM1417610710/22/2020 5:55 PM1427616410/22/2020 5:51 PM1437611410/22/2020 5:33 PM1447610710/22/2020 4:59 PM1457611410/22/2020 4:59 PM1467613110/22/2020 4:32 PM	135	76135	10/28/2020 6:06 AM
1387612310/22/2020 9:51 PM1397611210/22/2020 6:32 PM1407611110/22/2020 6:12 PM1417610710/22/2020 5:55 PM1427616410/22/2020 5:51 PM1437611410/22/2020 5:33 PM1447610710/22/2020 4:59 PM1457611410/22/2020 4:59 PM1467613110/22/2020 4:32 PM	136	76104	10/26/2020 3:36 PM
1397611210/22/2020 6:32 PM1407611110/22/2020 6:12 PM1417610710/22/2020 5:55 PM1427616410/22/2020 5:51 PM1437611410/22/2020 5:33 PM1447610710/22/2020 4:59 PM1457611410/22/2020 4:57 PM1467613110/22/2020 4:32 PM	137	76140	10/23/2020 8:35 AM
1407611110/22/2020 6:12 PM1417610710/22/2020 5:55 PM1427616410/22/2020 5:51 PM1437611410/22/2020 5:33 PM1447610710/22/2020 4:59 PM1457611410/22/2020 4:57 PM1467613110/22/2020 4:32 PM	138	76123	10/22/2020 9:51 PM
1417610710/22/2020 5:55 PM1427616410/22/2020 5:51 PM1437611410/22/2020 5:33 PM1447610710/22/2020 4:59 PM1457611410/22/2020 4:57 PM1467613110/22/2020 4:32 PM	139	76112	10/22/2020 6:32 PM
1427616410/22/2020 5:51 PM1437611410/22/2020 5:33 PM1447610710/22/2020 4:59 PM1457611410/22/2020 4:57 PM1467613110/22/2020 4:32 PM	140	76111	10/22/2020 6:12 PM
1437611410/22/2020 5:33 PM1447610710/22/2020 4:59 PM1457611410/22/2020 4:57 PM1467613110/22/2020 4:32 PM	141	76107	10/22/2020 5:55 PM
144 76107 10/22/2020 4:59 PM 145 76114 10/22/2020 4:57 PM 146 76131 10/22/2020 4:32 PM	142	76164	10/22/2020 5:51 PM
145 76114 10/22/2020 4:57 PM 146 76131 10/22/2020 4:32 PM	143	76114	10/22/2020 5:33 PM
146 76131 10/22/2020 4:32 PM	144	76107	10/22/2020 4:59 PM
	145	76114	10/22/2020 4:57 PM
147 76123 10/22/2020 4:00 PM	146	76131	10/22/2020 4:32 PM
	147	76123	10/22/2020 4:00 PM

148	76135	10/22/2020 3:54 PM
149	76104	10/22/2020 3:41 PM
150	76107	10/22/2020 3:14 PM
151	76112	10/22/2020 9:45 AM
152	76111	10/22/2020 8:10 AM
153	75061	10/22/2020 5:48 AM
154	76230	10/22/2020 1:38 AM
155	76179	10/21/2020 10:06 PM
156	76179	10/21/2020 7:26 PM
157	75054	10/21/2020 6:24 PM
158	76164	10/21/2020 3:40 PM
159	76109	10/21/2020 3:30 PM
160	76137	10/21/2020 2:14 PM
161	76131	10/21/2020 12:52 PM
162	76109	10/21/2020 12:47 PM
163	76133	10/21/2020 12:44 PM
164	76129	10/21/2020 11:33 AM
165	76132	10/21/2020 11:15 AM
166	776109	10/21/2020 10:44 AM
167	76133	10/21/2020 10:39 AM
168	76109	10/21/2020 10:33 AM
169	76133	10/21/2020 10:19 AM
170	76116	10/21/2020 9:54 AM
171	76179	10/21/2020 9:51 AM
172	76179	10/21/2020 9:48 AM
173	76126	10/21/2020 8:48 AM
174	76133	10/21/2020 8:44 AM
175	76179	10/21/2020 8:32 AM
176	76248	10/21/2020 6:21 AM
177	76115	10/21/2020 5:54 AM
178	76133	10/20/2020 8:04 PM
179	76177	10/20/2020 6:32 PM
180	76133	10/19/2020 8:39 PM
181	76244	10/19/2020 1:30 PM
182	76179	10/19/2020 8:22 AM
182 183	76179 76118	10/19/2020 8:22 AM 10/18/2020 9:58 PM

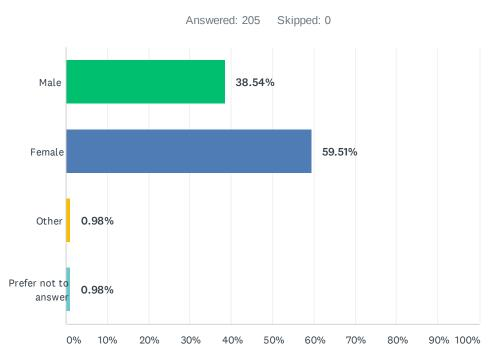
186	76179	10/17/2020 8:38 PM
187	76109	10/17/2020 1:30 PM
188	76120	10/17/2020 10:04 AM
189	76104	10/17/2020 9:17 AM
190	76114	10/17/2020 8:23 AM
191	76036	10/16/2020 5:40 PM
192	76104	10/16/2020 2:49 PM
193	76244	10/16/2020 8:38 AM
194	76131	10/15/2020 4:21 PM
195	75206	10/15/2020 2:53 PM
196	76132	10/15/2020 7:05 AM
197	76129	10/15/2020 12:36 AM
198	76103	10/14/2020 8:27 PM
199	76137	10/13/2020 9:38 PM
200	76110	10/8/2020 2:48 PM
201	76116	10/8/2020 2:27 PM
202	76115	10/8/2020 2:23 PM



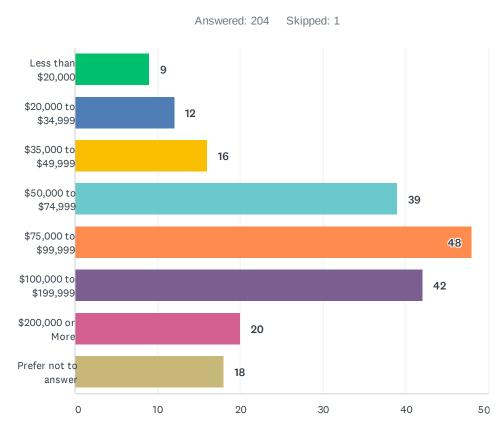
Q10 How old are you?

ANSWER CHOICES	RESPONSES	
Under 18 years old	0.49%	1
18-24 years old	3.43%	7
25-34 years old	27.45%	56
35-44 years old	25.49%	52
45-54 years old	16.67%	34
55-64 years old	17.16%	35
65-74 years old	7.35%	15
75 years or older	1.96%	4
Prefer not to answer	0.00%	0
TOTAL	2	204

Q11 What is your gender?

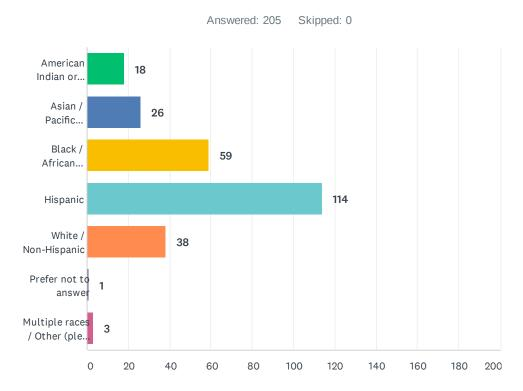


ANSWER CHOICES	RESPONSES	
Male	38.54% 79	
Female	59.51% 122	
Other	0.98% 2	
Prefer not to answer	0.98% 2	
TOTAL	205	



Q12 What is your annual household income?

ANSWER CHOICES	RESPONSES	
Less than \$20,000	4.41%	9
\$20,000 to \$34,999	5.88%	12
\$35,000 to \$49,999	7.84%	16
\$50,000 to \$74,999	19.12%	39
\$75,000 to \$99,999	23.53%	48
\$100,000 to \$199,999	20.59%	42
\$200,000 or More	9.80%	20
Prefer not to answer	8.82%	18
TOTAL		204



Q13 What is your race/ethnicity? Please select all that apply.

ANSWER CHOICES	RESPONSES	
American Indian or Alaskan Native	8.78%	18
Asian / Pacific Islander	12.68%	26
Black / African American	28.78%	59
Hispanic	55.61%	114
White / Non-Hispanic	18.54%	38
Prefer not to answer	0.49%	1
Multiple races / Other (please specify)	1.46%	3
Total Respondents: 205		

#	MULTIPLE RACES / OTHER (PLEASE SPECIFY)	DATE
1	European	11/24/2020 9:56 AM
2	White	10/18/2020 7:14 AM
3	Black and white	10/17/2020 8:23 AM

Appendix 2 POLICY RESEARCH QUESTIONS

GENERAL

- 1. How does your city define open space and where is that definition codified?
- 2. How many acres of open space do you manage?
- 3. Do you have a dedicated open space team?
 - If not: What city department(s) manages your open space?
 - Why haven't you created an open space team?
 - How many staff work on open space?
 - If yes: what led to the creation of the open space team?
 - Why and when did you choose to create an open space team?
 - What have been the benefits (or drawbacks) of creating a dedicated open space team?
- 4. Do you have a charter, mission statement, city ordinances, other plans/documents guiding the acquisition and management of open space?
- 5. What outcomes are you seeking to achieve through open space management? (e.g, project high-quality natural areas, protect water quality, wildlife habitat, public access to nature, etc.).
- 6. What is the decision-making process for acquiring/managing open space?
 - e.g., a panel/commission, city leader, dept. head, etc., is there a formal SOP/ordinance?
- 7. What's your strategy for community and stakeholder involvement/engagement?
- 8. For TX cities: what state policies/laws/regulations should we be aware of in terms of creating/maintaining open space?

ACQUISITION

- 9. How do you identify and prioritize open space for preservation/acquisition?
- 10. Do you have city policies that require open space protection for mitigation/development?
- 11. Does your city have a process for the dedication/donation of land?
- 12. What partners do you work with to acquire land? e.g., land trusts, state agencies, etc.

MANAGEMENT

- 13. Who is responsible for management?
- 14. How active/passive are your management practices? Integrated pest management, pesticide/herbicide use, mowing, Invasive removal/native plantings, etc.
- 15. What types of passive/active recreation occurs on open space?
- 16. What are the restrictions you place on conserved open space? (management, use, retention, etc.)
- 17. Do you partner with federal, state, or local agencies/NPO/NGOs to inform land management practices?

FUNDING

- 18. How much do you spend on open space acquisition vs maintenance each year? (total budget, cost of maintenance)
 - Breakdown of cost for passive/active management and recreation
- 19. What are the funding sources for acquisition and management (and are they different)? (e.g., bonds, grants, general fund, special fund)

LESSONS LEARNED

20. If no dedicated open-space team:

- What's some key advice you have for a city managing increasing amount of open space but without a
 dedicated team?
- What roles do partners play in the management of the program?
- 21. If they do have a dedicated open-space team:
 - What type of technology have you found most useful? GIS, Open Cities, basic maps, etc.
 - Is there a threshold (acres of land, funding acquired, etc.) that if/when reached, it makes sense to launch an open space team? At what point did they decide they needed a dedicated team?
 - What's some key advice you have for a city considering launching a dedicated open space team?
 - What is the most important thing you have done (or plan to do) to build community support for open space protection?
 - What are the biggest challenges you've faced, and what solutions did you develop? (e.g., illegal dumping, homelessness, gentrification, pest management etc.)

Appendix 3 EXISTING PLANS WITH OPEN SPACE RECOMMENDATIONS

The City of Fort Worth has nearly a dozen existing plans and reports that include open space goals, policies, and/or recommendations. Recent plans that were reviewed to help inform the findings in this report and the goals that guided the GIS prioritization analysis include:

- 2020 Comprehensive Plan
- 2015 Park, Recreation and Open Space Master Plan
- 2018 Stormwater Management Program Master Plan
- 2016 Floodplain Management Plan
- Trinity River Strategic Master Plan
- 2014 Lake Worth Vision Plan & Greenprint and Lake Arlington Greenprint¹
- 2017 Economic Development Strategic Plan: City of Fort Worth, Texas
- Preserving Native Texas: A master Plan for the Fort Worth Nature Center and Refuge
- 2019 Fort Worth Active Transportation Plan
- Downtown Fort Worth Plan 2023: Ten Year Strategic Action Plan
- 2014 A Cultural Plan Update for the City of Fort Worth

¹ See publicly available reports for more details on these two items.

² Fort Worth Comprehensive Plan, pXiii.

³ Fort Worth Comprehensive Plan, pXiii.

Each of these plans has components related to open space and provided some baseline information on how open space can benefit the citizens of Fort Worth in a variety of ways. This information helped guide the content included in the policy research and establish direction for the GIS analysis. Leveraging the work of these reports provided an initial set of goals, and were sources of data for a number of the GIS models. Some select examples of how these reports are used to help support the values of open space and guide the process for this analysis include:

2020 Comprehensive Plan: Highlights "conservation of Natural Resources" as a key part of the Fort Worth Way." In particular it lays out the value of natural features, calling out the "Trinity River, lakes, rolling prairie lands, trees, vegetation, and wildlife..." as important resources to protect and conserve. It provides further detail on the Trinity River, in particular. *Trinity River and its tributaries are important resources that provide a natural means of linking the City's recreation sites and open space, as well as providing trail linkages between neighborhoods and activity centers.² The plan goes on to recommend protecting riparian corridors to connect neighborhoods and serve as "natural buffers to filter pollutants and conserve natural habitats" while also connecting neighborhoods.³*

In addition to calling the values of natural resources, the Comprehensive Plan lists additional factors where open space is relevant, such as revitalizing urban villages, promoting pedestrian oriented growth centers, neighborhood vitality and preservation of western heritage. All these factors were included as criteria for the GIS prioritization analysis.

Park, Recreation and Open Space Master Plan lays out multiple high-level goals specific to open space. Number six for department goals and objectives is to "Preserve and enhance the City's natural, historical and cultural developed resources." They outline two primary ways to accomplish this goal:

- Implement current park master plans that address the preservation and restoration of natural open spaces including the following parks: Northwest Community Park, Fort Worth Nature Center & Refuge, Tandy Hills and Stratford Park Natural Areas, and Overton and Foster Parks.
- Implement current park master plans that address the preservation and restoration of historic and cultural landscapes including the following park facilities: Log Cabin Village, Fort Worth Botanic Gardens, Rockwood Golf Course, Heritage Plaza, the Fort Worth Zoo and Lake Worth.⁴

2018 Stormwater Management Program Master Plan includes recommendations and strategic direction to reduce flooding and improve water quality. The report includes to explore and implement voluntary buyout policies that could remove structures from flood prone areas, leaving conserved open space designed to flood and naturally soak up stormwater. The report also notes, more broadly that the "Natural Area Preservation, Conservation and Restoration" initiative would likely lead to a "reduction of flood and erosion risks as well as lower costs for future capital projects by allowing the drainage ways to function more naturally."⁵

Trinity River Strategic Master Plan: The plan lays out a clear vision statement, goals, and priority strategies. The stated goal areas include the environment, flood control, recreation, and water quality all aspects that tie directly to open space management. The environment goal in particular calls out open space with the goal to "expand, preserve, and enhance natural open space and environmental features along the Trinity River, and create opportunities for exploring nature." They recommend accomplishing this by creating "nodes and corridors of habitat and open space to balance conservation and development and to enhance the ecological integrity of the river and streams."⁶

⁴ Fort Worth Park, recreation, and open space master plan (2015). p25.

⁵ Stormwater Management Program Master Plan 2018. p56.

⁶ Trinity River Strategic Master Plan. p17.

The goals reflected within this plan were found to all be relevant and included as part of the open space conservation priority analysis, as protection of the environment, flood and erosion control, recreation, water quality and mobility are all core components of the expected benefits of open space.

2014: Lake Worth Vision Plan and Greenprint: This community-based planning effort showed that there was a high level of community support for protecting natural places, improving water quality, outdoor recreation and connectivity. The connectivity models for this project were based on demographic census data defining need, and opportunities such as vacant lands, corridors and flood planes to identify high priority corridors. A similar methodology was used as part of the Fort Worth open space conservation analysis, and results were compared to ensure inclusion of these areas identified as a priority from the Lake Worth Vision Plan and Greenprint process.

Appendix 4 GIS CRITERIA MATRIX

ANALYSIS RESULTS

COMBINED OPEN SPACE PRIORITIES PRIORITIES

LAYER NAME	METHODOLOGY	DATA INCLUDED/SOURCE
Combined open space priorities	 Combined the overall results from each category using the Weighted Sum tool. The weights are as follows: Recreation: 13.8% Community Health: 15.3% Equitable Access to Open Spaces: 12.8% Flood Control: 12.8% Stream, River, and Lake Health: 17.4% Economic Development: 8.1% Ecosystem Preservation: 19.5% Sliced the result into 6 priority classes (0–5) using the natural breaks classification method. 	Trust for Public Land Fort Worth Open Space Working Group
	 Applied the following two filters to further refine results: First filter: Removed parcels that have a both a future land use type of Single Family Residential and an improvement value >0. Second filter: Removed any area with non natural vegetation or natural vegetation area <0.5 ac. Assigned a priority value of 0 to any remaining areas with a priority value less than 3. 	

RECREATION

LAYER NAME	METHODOLOGY	DATA INCLUDED/SOURCE
Iconic Natural Places	 Built Iconic natural places shapefile from various sources. The places included are listed below. For numbers 1–17 below, created 0.5 mi buffer around iconic natural places features. Selected natural lands > 0.5 ac within these buffers . Selected all cross timbers vegetation that intersects with tree canopy, then combine with the natural lands. selected in the previous step. Assigned these combined areas a priority value of 5 if they are located within city limits and a priority value of 3 if located within a planned service area. All other areas within the study area were given a priority value of 0. Places included: Lake shorelines: 500' buffer around shoreline of Lake Arlington, Marine Creek Lake, and Benbrook Lake Lake Worth shoreline: 500' around shoreline + parks intersecting buffer Trinity River: 500' buffer around river Panther Island: polygons of Panther Island from zoning shapefile Airfield Falls Trailhead & Conservation Park: polygon of park Fort Worth Water Gardens: polygon of park (from parcel data) Dutch Branch Park: polygon of park Fort Worth Nature Center & Refuge: polygon of park/refuge Tandy Hills Natural Area: polygon from parks data Boadcast Hill: polygon from parks data Fort Worth Stockyards: polygon from parks data Fort Worth Stockyards: polygon from parks data Eroin Volth Stockyards: polygon from parks data Eroin Volth Stockyards: polygon from parks data Lades thill: polygon from parks data Lades thill: polygon from parks data Landscape view west FW looking towards Aledo from I20/I30 & NW FW looking towards Eagle Mountain Lake from Hwy 287 (a. Roadways, TxDOT b. Surface water polygons, TCEQ c. Parks, NCTCOG d. Parks, City of Fort Worth e. Zoning, City of Fort Worth f. TRWD Parks, compiled from parcels g. Parcels, City of Fort Worth h. Historic polygons, National Register of Historic Places i. Natural vegetation compiled from multiple sources j. Tree Canopy, TX Trees k. Vegetation, Texas Parks & Wildlife Ecological Mapping Systems

Historic Sites	 Build shapefile of CCC & WPA structures selected by the City of Fort Worth using lat/long from the Living New Deal website. The structures chosen to be included are listed below. Create 0.25 mi buffers around these CCC &WPA structures, historical markers, National Historic Registry points, National Historic Registry polygons and heritage trees. Select natural lands > 0.5 ac within the buffers and assign these areas priority value of 5. All other areas within the study area are given a priority value of 0. CCC & WPA structures selected for inclusion by the City of Fort Worth: Al Hayne Monument, Amon Carter-Riverside High School, Butler Place Public Housing Complex, Charles E. Nash Elementary School Landscaping, Former City Hall, Farrington Field, Fort Worth Botanic Garden, Fort Worth Nature Center & Refuge, Fort Worth Zoo Improvements, I.M. Terrell High School, J. P. Elder Middle School Annex Improvements, Lake Worth Improvements, Lake Worth Mosque Point shelter, Lincoln Park, Main Post Office (former) Murals, Marion Sansom Park Inspiration Point Shelter, North Side Senior High School, Oakhurst Scenic Drive, Oakland Lake Park, Oaklawn Elementary School, Polytechnic High School, Rockwood Park Golf Course, Sycamore Park, Trail Drivers Park 	 a. National Register of Historic Places (points, polygons) b. Historical Markers, Texas Historical Commission, https://atlas.thc.state.tx.us/ Data/GISData c. Heritage Trees, City of Fort Worth d. CCC & WPA Structures, compiled from https:// livingnewdeal.org/us/tx/ fort-worth/
Fill gaps in 10 minute walk to parks and open spaces	 Create access points for parks by placing points on the nearest walkable streets. The parks layer was compiled from various sources (NCTCOG, City of Fort Worth, TRWD, schools w/ joint use agreements). Create 0.5 mi walkable service areas for all access points. Select natural lands > 0.5 ac within the service areas and assign these areas priority value of 5 if they are inside the 820 loop, priority value 4 if outside the 820 loop but within city limits and priority value 3 if inside a planned service area. Areas of future land use of Infrastructure, Light Industrial, Heavy Industrial and Industrial Growth Center are removed from results. Assign all other areas within the study area a priority value of 0. DATA NOTE: Park access points are created in a GIS model, and are not manually/individually verified which may cause the model to indicate an area has access when it does not. Walkable streets were determined by speed limit and road type, so in some cases may not provide a safe walking route to park. 	 a. Parks, NCTCOG b. Parks, City of Fort Worth c. Trailheads, City of Fort Worth d. Open Space, City of Fort Worth e. Kayak access points, TRWD f. Trailheads, TRWD g. Schools w/ parks joint-use agreement for recreation use h. Future land use, City of Fort Worth i. Natural Vegetation, compiled from various sources
Trails and Connectivity	 Buffered all trails within the ATP and ATP Prioritization layer by 0.1 mile. Selected natural lands >=0.5 ac. within trail buffers. Assigned the following priority values to the resulting areas: 5 = trails in the ATP prioritization that have priority value of 5–10; 4 = trails in the ATP prioritization that have priority value 0-5; 3 = proposed trails in the ATP; 2 = existing trails in the ATP. Assigned all other areas within the study area a priority value of 0. 	 a. Active Transportation Plan (ATP)Trails, City of Fort Worth b. Active Transportation Plan (ATP) Trail Prioritization, City of Fort Worth c. Natural Vegetation, compiled from various sources

Natural landscapes adjacent to schools, libraries and community centers	 Merged points of interest (schools, libraries, community centers) and select the parcel that contains each point of interest. Buffered selected parcels by 0.25 miles. Selected natural lands > 0.5 ac within the buffers and assign these areas priority value of 5. Assigned all other areas within the study area a priority value of 0. 	 a. Features, NCTCOG (for selecting community centers, libraries, non-administrative educational sites) b. GF Facilities, City of Fort Worth (for selecting community centers and libraries) c. Schools, City of Fort Worth d. Parcels, City of Fort Worth e. Natural Vegetation, compiled from multiple sources
Recreation Overall	 Used a weighted calculation to overlay individual results. The following weights were used for each result above: Iconic Natural Places: 22% Historic Places: 16% Fill Gaps in 10 minute walk to parks and open spaces: 22% Trails and Connectivity: 24% Natural Landscapes adjacent to Schools, Libraries and Community Centers: 16% 	

After the overlay calculation, the values were divided into 6 priority classes (0–5) using equal interval classification method.

COMMUNITY HEALTH

LAYER NAME	METHODOLOGY	DATA INCLUDED/SOURCE
Daytime tempera- tures	 Split temperatures into two datasets: above average and below average. Selected below average areas if within 0.5mi of an above average area. Prioritized these selected below average areas into 5 classes with the coolest areas being the highest priority (5). Selected tree canopy within above average areas. Prioritized these selected tree canopy areas into 5 classes with the hottest areas being the highest priority (5). Combined the results created in steps 3 & 5 above . In this combined result, reduced the priority value by 1 in any areas outside planned service areas or full city limit. 	 a. Daytime Surface Temperature, TPL, 2020. Derived from Landsat thermal bands b. Tree canopy, Texas Trees, 2020
	8. Assigned all other areas within the study area a priority value of 0.	

Obesity	 The variable is described as: "Obesity among adults aged ≥18 years". Respondents aged ≥18 years who have a body mass index (BMI) ≥30.0 kg/m² calculated from self-reported weight and height. Exclude the following: Height: data from respondents measuring <3 ft or ≥8 ft Weight: data from respondents weighing <50 lbs or ≥650 lbs BMI: data from respondents with BMI <12 kg/m² ≥100 kg/m² Pregnant women Joined CDC 500 Cities data to census tract boundaries. Converted data to raster, reclassified and assigned priority values based on natural breaks of values at census tract level as follows: 44.1% - 53.1% = 5 38.5% - 44.0% = 4 34.0% - 38.4% = 3 30.2% - 33.9% = 2 22.4% - 30.1% = 1 DATA NOTE: Results are for city limits only, not full study area. 	 a. 500 Cities tabular data, CDC, 2019 b. Census Tracts as provided by CDC for use with 500 Cities data, 2019
Diabetes	 Variable is described as: "Diagnosed diabetes among adults aged ≥18 years". Respondents aged ≥18 years who report ever been told by a doctor, nurse, or other health professional that they have diabetes other than diabetes during pregnancy. 1. Joined CDC 500 Cities data to census tract boundaries. 2. Converted data to raster, reclassified and assigned priority values based on natural breaks of values at census tract level as follows: 17.4% - 24.1% = 5 13.7% - 17.3% = 4 10.6% - 13.6% = 3 7.8% - 10.5% = 2 4.2% - 7.7% = 1 3. Assigned all other areas within the study area a priority value of 0. 	 a. 500 Cities tabular data, CDC, 2019 b. Census Tracts as provided by CDC for use with 500 Cities data, 2019
Poor mental health	 Variable is described as: "Mental health not good for ≥14 days among adults aged ≥18 years". Respondents aged ≥18 years who report 14 or more days during the past 30 days during which their mental health was not good. 1. Joined CDC 500 Cities data to census tract boundaries. 2. Converted data to raster, reclassified and assigned priority values based on natural breaks of values at census tract level as follows: 18.4% - 23.7% = 5 16.2% - 18.3% = 4 13.8% - 16.1% = 3 11.3% - 13.7% = 2 8.2% - 11.2% = 1 3. Assigned all other areas within the study area a priority value of 0. 	 a. 500 Cities tabular data, CDC, 2019 b. Census Tracts as provided by CDC for use with 500 Cities data, 2019

Stroke	 Variable is described as: "Stroke among adults aged ≥18 years". Respondents aged ≥18 years who report ever having been told by a doctor, nurse, or other health professional that they have had a stroke. 1. Joined CDC 500 Cities data to census tract boundaries. 2. Converted data to raster, reclassified and assigned priority values based on natural breaks of values at census tract level as follows: 5.8% - 7.9% = 5 4.4% - 5.7% = 4 3.2% - 4.3% = 3 2.2% - 3.1% = 2 1.2% - 2.1% = 1 3. Assigned all other areas within the study area a priority value of 0. 	 a. 500 Cities tabular data, CDC, 2019 b. Census Tracts as provided by CDC for use with 500 Cities data, 2019
Asthma	 Variable is described as: "Current asthma prevalence among adults aged ≥18 years". Weighted number of respondents who answer "yes" both to both of the following questions: "Have you ever been told by a doctor, nurse, or other health professional that you have asthma?" and the question "Do you still have asthma? 1. Joined CDC 500 Cities data to census tract boundaries. 2. Converted data to raster, reclassified and assigned priority values based on natural breaks of values at census tract level as follows: 11.3% - 13.4% = 5 10.0% - 11.2% = 4 9.1% - 9.9% = 3 8.3% - 9.0% = 2 7.4% - 8.2% = 1 3. Assigned all other areas within the study area a priority value of 0. 	 a. 500 Cities tabular data, CDC, 2019 b. Census Tracts as provided by CDC for use with 500 Cities data, 2019
Natural areas near healthcare facilities	 Selected hospitals, micro hospitals and senior living facilities from NCTCOG point features shapefile. Chose the building footprint of the features of interest selected in step 1 above (first try City footprints, if none, check Microsoft building footprints) to represent the facility location; if no building footprint exists, the parcel is used to represent the facility location. Buffered facility location polygon (parcel or building footprint) by 500', 1,000' and 1,500'. Selected natural lands >=0.5 ac within the buffers. Reclassified so natural lands within 500' buffer are priority value 5; natural lands within 1,000' buffer are priority value 4; natural lands within 1,500' buffer are priority value 3. Assigned all other areas within the study area a priority value of 0. DATA NOTE: analysis only includes hospitals, micro hospitals and senior living facilities. 	 a. Features, NCTCOG b. Building footprints, City of Fort Worth c. Building footprints, Microsoft, 2018 d. Parcels, City of Fort Worth e. Natural Vegetation, compiled from multiple sources

Nighttime Tempera- tures	 Selected areas with warmer than average night time temperatures. Within these selected areas from Step 1, selected natural lands. Within these selected areas from Step 2, selected residential and mixed use areas based on future land use designations. Prioritized these areas based on income. Lowest income are the highest priority. The priority values for income are determined by the EJ Screen values in the Low Income criteria found in the Equity section of this project. Assigned all other areas within the study area a priority value of 0. 	 a. Nighttime Surface Temperatures, TPL, 2020. Derived from Landsat thermal bands on 7/5/2019 b. Natural Vegetation, compiled from multiple sources c. Future land use, City of Fort Worth d. Low income areas, EJ Screen, 2019 with priority values determined by Low Income criteria (see Equitable access to open spaces section below)
Community Health Overall	Used a weighted calculation to overlay individual results. The following weights were used for each result above: • Daytime temperatures: 7% • Obesity: 14% • Diabetes: 14% • Poor mental health: 14% • Stroke: 14% • Asthma: 14% • Natural lands near healthcare facilities: 9% • Nighttime temperatures: 7% After the overlay calculation, the values were divided into 6 priority classes (0–5) using equal interval classification method.	
EQUITABL	E ACCESS TO OPEN SPACES	
LAYER NAME	METHODOLOGY	DATA INCLUDED/SOURCE
Population Density	 Joined population estimates to block group polygons. Calculated population density (people per square mile). Converted to raster and assigned priority values based on natural breaks of values at block group level as follows: 16,911.8 – 27,689.3 people/sq mi = 5 9,323.2 – 16,911.7 people/sq mi = 4 	 a. Population, US Census Bureau, 2018 5-year estimates b. Block groups, US Census Bureau, 2018

5,264.2 - 9,323.1 people/sq mi = 3
2,401 - 5,264.1 people/sq mi = 2
0 - 2,400.9 people/sq mi = 1

4. Assigned all other areas within the study area a priority value of 0.

Minority Populations	 Converted Super Majority Minority Areas to raster and assigned a priority value of 5. Converted areas that are Majority Minority Areas to raster and assigned a priority value of 4. To prioritize the remainder of the study area, EJ Screen data was used. Block groups with >50% minority were assigned priority value of 4. The remainder of block groups were reclassified into priority values of 3, 2, 1 based on the natural breaks of the EJ Screen data. Assigned all other areas within the study area a priority value of 0. 	 a. Super Majority Minority Areas, City of Fort Worth b. Majority Minority Areas, City of Fort Worth c. EJScreen Demographic Indicators by Block Group, EPA
Low Income	 Variable is described as: "The percent of a block group's population in households where the household income is less than or equal to twice the federal 'poverty level'. 1. Converted block groups with EJScreen data to raster and assigned priority values based on natural breaks of values at census block group level as follows: 63.7% - 96.6% = 5 45.4% - 63.6% = 4 29.6% - 45.3% = 3 15.4% - 29.5% = 2 0% - 15.3% = 1 2. Assigned all other areas within the study area a priority value of 0. 	a. EJScreen Demographic Indicators by Block Group, EPA, 2019 (uses 2013–2017 ACS 5-year summary data)
Less than High School Education	 Variable is described as: "Percent of people age 25 or older in a block group whose education is short of a high school diploma." 1. Converted block groups with EJScreen data to raster and assigned priority values based on natural breaks of values at census block group level as follows: 50.0% - 82.7% = 5 32.0% - 49.9% = 4 17.3% - 31.9% = 3 7.2% - 17.2% = 2 0% - 7.1% = 1 2. Assigned all other areas within the study area a priority value of 0. 	a. EJScreen Demographic Indicators by Block Group, EPA, 2019 (uses 2013-2017 ACS 5-year summary data)
Linguistic Isolation	 Variable is described as: "Percent of people in a block group living in linguistically isolated households. A household in which all members age 14 years and over speak a non-English language and also speak English less than ""very well"" (have difficulty with English) is linguistically isolated." 1. Converted block groups with EJScreen data to raster and assigned priority values based on natural breaks of values at census block group level as follows: 42.6% - 62.8% = 5 25.6% - 42.5% = 4 13% - 25.5% = 3 4.6% - 12.9% = 2 0% - 4.5% = 1 2. Assigned all other areas within the study area a priority value of 0. 	a. EJScreen Demographic Indicators by Block Group, EPA, 2019 (uses 2013-2017 ACS 5-year summary data)

Children under age 5	 Variable is described as: "Percent of people in a block group under the age of 5". 1. Converted block groups with EJScreen data to raster and assigned priority values based on natural breaks of values at census block group level as follows: 14.0% - 23.5% = 5 10.0% - 13.9% = 4 6.9% - 9.9% = 3 3.6% - 6.8% = 2 0% - 3.5% = 1 2. Assigned all other areas within the study area a priority value of 0. 	a. EJScreen Demographic Indicators by Block Group, EPA, 2019 (uses 2013–2017 ACS 5-year summary data)
Adults over age 64	 Variable is described as: "Percent of people in a block group over the age of 64". 1. Converted block groups with EJScreen data to raster and assigned riority values based on natural breaks of values at census block group level as follows: 28.7% - 62.1% = 5 17.8% - 28.6% = 4 11% - 17.7% = 3 5.6% - 10.9% = 2 0% - 5.5% = 1 2. Assigned all other areas within the study area a priority value of 0. 	a. EJScreen Demographic Indicators by Block Group, EPA, 2019 (uses 2013–2017 ACS 5-year summary data)
People with disabilities	 Variable considers the following disabilities: hearing difficulty, vision difficulty, cognitive difficulty, ambulatory difficulty, self-care difficulty, independent living difficulty. 1. Joined census table to tract polygons. 2. Calculated percent of disabled people for each tract. 3. Converted tracts to raster and assigned priority values based on natural breaks of values at tract level as follows: 16.81% - 24.4% = 5 13.31% - 16.8% = 4 10.41% - 13.3% = 3 7.51% - 10.4% = 2 0.8% - 7.5% = 1 4. Assigned all other areas within the study area a priority value of 0. DATA NOTE: Input dataset is at Census Tract level. Census Tracts are more coarse than block groups. 	a. EJScreen Demographic Indicators by Block Group, EPA, 2019 (uses 2013–2017 ACS 5-year summary data)

Equitable Access to Open Spaces Overall	Used a weighted calculation to overlay individual results. The following weights were used for each result above: • Population density: 20% • Minority populations: 20% • Low income: 20% • Less than high school education: 6% • Linguistic isolation: 7% • Children under age 5: 9% • Adults over age 64: 9% • People with disabilities: 9% After the overlay calculation, the values were divided into 6 priority classes (0°5) using equal interval classification method.	
FLOOD CO	INTROL	
LAYER NAME	METHODOLOGY	DATA INCLUDED/SOURCE
Flood Risk Areas	 Created reported flooding areas. To do this, combined storm events, flood areas, and hazardous roadway overtopping AOIs were combined. Since the storm events were provided as points, the points were buffered 300'. This buffer distance was chosen to mimic the same buffer used around hazardous roadway overtoppings polygons (provided by the city). Any flood areas where "Mitigated" = 'yes' were not considered in the analysis. Priority value are assigned as follows: Priority value 5: City Flood Risk Areas, FEMA Combined Floodplain, areas of potential high water >=6" that also overlap reported flooding areas (created in Step 1) Priority value 4: areas of potential high water >=6" that do not overlap reported flooding areas (created in Step 1), areas of potential high water <6" that also overlap reported flooding areas (created in Step 1) Priority value 3: areas of potential high water <6" that do not overlap reported flooding areas (created in Step 1) Priority value 3: areas of potential high water <6" that do not overlap reported flooding areas (created in Step 1) Assigned all other areas within the study area a priority value of 0. 	 a. Storm events (point), City of Fort Worth b. Flood areas (polygon), City of Fort Worth c. Hazardous roadway overtopping AOIs (polygon), City of Fort Worth d. Potential high water (raster), City of Fort Worth e. City Flood Risk Areas, City of Fort Worth f. FEMA combined floodplain (includes 100-year floodplain)
Watersheds with high rates of impervious surface	 Clipped mapsheds to the study area and intersected with the impervious layer compiled from various sources. Calculated the percentage of impervious surface within each mapshed. Converted mapsheds are converted to raster and sliced into 5 categories based on natural breaks of the impervious percent value. The lower values are lower priority and have less impervious surface whereas the higher values are higher priority and have more impervious surface. Selected natural lands larger than 1 acre and assigned the priority value of the mapshed in which they are located. Assigned remaining areas within the study area (non-natural lands <1 acre) a priority value of 0. 	 a. Mapsheds, City of Fort Worth b. Impervious Cover, compiled from multiple sources c. Natural Vegetation, compiled from multiple sources

Flood Control Overall	 Used a weighted calculation to overlay individual results. The following weights were used for each result above: Flood Risk Areas: 63% Watersheds with high rates of impervious surface: 37% After the overlay calculation, the values were divided into 6 priority classes (0–5) using equal interval classification method. 	
STREAM, I	RIVER AND LAKE HEALTH	
LAYER NAME	METHODOLOGY	DATA INCLUDED/SOURCE
Protect natural buffers along waterbod- ies	 Buffered perennial water features (TCEQ lines, TCEQ polygons, NHD Area type of stream/river, NHD perennial stream and NHD perennial lake/pond) at 100' and 200'. Assign a priority value of 5 to the 100' buffer and priority value of 4 to the 200' buffer. Buffered intermittent water features (NHD intermittent stream, NHD intermittent lake/pond) at 50' and 100'. Assign a priority value of 3 to the 50' buffer and a priority value of 2 to the 100' buffer. All buffers are converted to raster and combined with cell statistics maximum. Merged together all water polygons, converted them to raster and removed them from the buffers using the con tool. This was done as a raster analysis (as opposed to a vector erase) due to the complexity and number of polygons. Selected the natural lands from within the buffers and assigned priority values of the buffer to the natural lands. Assigned all other areas within the study area a priority value of 0. 	 a. TCEQ Surface Water Polygon, TCEQ b. TCEQ Surface Water Line, TCEQ c. NHD Area, USGS, d. NHD Flowline, USGS e. NHD Waterbody, USGS f. Natural Vegetation, compiled from multiple sources
Reduce Erosion	 Reclassified erosion data provided by the City of Fort Worth: Values are reclassified based on the suggested 5-category breaks found in the documentation provided with the erosion potential layer. They are as follow: 0, 1, 2 in original data = very low erosion potential = 1 priority value 3 in original data = low erosion potential = 2 priority value 4 in original data = moderate erosion potential = 3 priority value 5 in original data = high erosion potential = 4 priority value 6, 7, 8 in original data = very high erosion potential = 5 priority value Assigned all other areas within the study area a priority value of 0. 	a. Erosion potential, City of Fort Worth
Protect natural land within areas draining to impaired waterways	 Selected the FEMA floodplain within 0.5miles of any impaired stream, then clipped by a buffer of 1mile around the impaired stream. This was done to capture only nearby floodplain. Selected the FEMA floodplain directly intersecting impaired lakes, then clipped by a buffer of 1 mile around the impaired lake. This was done to capture only nearby floodplain. Selected natural lands >=0.5 ac within these areas (created in Steps 1 & 2) and assigned a priority value of 5 Assigned all other areas within the study area a priority value of 0. 	 a. FEMA combined floodplain (includes only 100-year floodplain), FEMA data provided by City of Fort Worth b. FY19 Impaired Lakes, City of Fort Worth c. FY19 Impaired Rivers, City of Fort Worth d. Natural Vegetation, compiled from multiple sources"

Stream, River and Lake Health Overall	Used a weighted calculation to overlay individual results. The following weights were used for each result above: • Protect natural buffers along waterbodies: 40% • Reduce erosion: 25% • Protect natural buffers within areas that drain to impaired waterways: 35% After the overlay calculation, the values were divided into 6 priority classes (0–5) using equal interval classification method. ECONOMIC DEVELOPMENT	
LAYER NAME	METHODOLOGY	DATA INCLUDED/SOURCE
Hub for existing economic develop- ment	 Selected mixed use areas from the growth center polygons. Selected TIFS, #s 4, 9, 12, 15 based on recommendation of City of Fort Worth. Merged polygons selected in Steps 1 &2 with Urban Villages, Revitalization Target Areas, Neighborhood Improvement Areas, Neighborhood Empowerment Zones and Designated Investment Zones, and converted all to raster. Selected natural lands >=0.5 ac within the raster created in Step 3 and assigned a priority value of 5 Assigned all other areas within the study area a priority value of 0. DATA NOTE: Most input datasets are for city boundary only. Mixed use growth centers are only input dataset that extend into ETJ. 	 a. Urban Villages, City of Fort Worth b. Revitalization Target Areas, City of Fort Worth c. Neighborhood Improvement Areas, City of Fort Worth d. Neighborhood Empowerment Zones, City of Fort Worth e. Mixed use growth centers, City of Fort Worth f. Designated Investment Zones, City of Fort Worth g. TIF zones, City of Fort Worth h. Natural Vegetation, compiled from multiple sources
Higher density develop- ment future growth areas	 Selected categories of HDR, MU and UR from the future land use polygon layer. Created 0.25 mi service areas using a walkable network. Service areas were defined by intersecting a 100' buffer around selected land use categories and the walkable streets. Selected natural lands >=0.5 ac within the 0.25 mi walkable service areas and assigned priority value of 5 Assigned all other areas within the study area a priority value of 0. 	 a. Future land use, City of Fort Worth b. Natural Vegetation, compiled from multiple sources c. Streets, provided by City of Fort Worth
Industrial areas near residential	 Buffered residential areas by 0.5 mi. Selected industrial areas within the buffers created in Step 1. Within the selected industrial areas, selected natural lands >= 0.5 ac gave them a priority value of 5. Assigned all other areas within the study area a priority value of 0. 	a. Future land use, City of Fort Worthb. Natural Vegetation, compiled from multiple sources

Active Transporta- tion Trails Plan	 Created 0.25 mile buffer around proposed trails in the ATP. Assigned a priority value to the trail buffers based on the future land use in which they are located, as follows: Vacant, Undeveloped, Agricultural – 1 Rural Residential – 1 Suburban Residential – 1 Suburban Residential – 2 Manufactured Housing – 2 Low Density Residential – 3 Medium Density Residential – 4 High Density Residential – 5 Urban Residential – 5 Urban Residential – 5 Institutional – 5 Institutional – 5 Institutional – 2 Meavy Industrial – 2 Heavy Industrial – 2 Mixed-Use – 5 Industrial Growth Center – 2 Infrastructure – 0 100 Year Flood Plain – 0 Public Park, Recreation, Open Space – 0 Lakes and Ponds – 0 Reduced any areas outside planned service areas or full city limit by 1 priority point. Selected natural lands >=0.5ac and assigned the priority value as calculated in Steps 2 & 3. Assigned all other areas within the study area a priority value of 0. 	 a. Future land use, City of Fort Worth, b. Active Transportation Plan (ATP) c. Natural Vegetation, compiled from various sources
Develop- ment Pressure	 Remove values of 0 from the commercial permit raster. Reclassified the remaining values into 5 quantile classes and assigned priority values 1–5 to the classes with 5 being the areas of highest density of commercial development permits and 1 being the areas with lowest density of commercial development permits. Selected natural lands >=0.5 ac and assigned the priority value as calculated in Step 2. Assigned all other areas within the study area a priority value of 0. DATA NOTE: Results are for city boundary only, not full study area. 	 a. Commercial Permit 2020 Heat Raster, City of Fort Worth b. Natural Vegetation, compiled from multiple sources
Economic Develop- ment Overall	 Used a weighted calculation to overlay individual results. The following weights were used for each result above: Hub for existing economic development: 30% High density development future growth areas: 30% Industrial areas near residential: 10% Active Transportation Plan Trails: 20% Development Pressure: 10% After the overlay calculation, the values were divided into 6 priority classes (0–5) using equal interval classification method.	

	ECOSYSTEM PRESERVATION	
LAYER NAME	METHODOLOGY	DATA INCLUDED/SOURCE
Large contiguous areas of natural land	 Applied 25' buffer to all road. Removed these buffered areas from the natural lands layer. Created two region groups of natural lands: one inside the 820 loop and one outside the 820 loop. Within the 820 loop, selected regions larger than 1 acre and reclassified into 5 priority groups, with larger areas having the higher priority. Outside the 820 loop, selected regions larger than 5 acres and reclassifed into 5 priority groups, with larger areas having the higher priority. Combined the inside/outside 820 loop priority areas (created in Steps 4 & 5) with cell statistics maximum. Reduced the priority value of any areas outside planned service areas or full city limit by 2 priority points. Assigned all other areas within the study area a priority value of 0. 	 a. Natural Vegetation, compiled from multiple sources b. Roads, TXDOT
Wildlife Movement	 Buffered corridor polylines by 250'. Converted buffers to raster and assigned them a priority value of 5. Assigned all other areas within the study area a priority value of 0. 	a. Least-cost paths from green infrastructure analysis, Esri
Significant habitat and features	 Assigned a priority value of 5 to: wetlands, hydric soils, floodplain, and seeps are given a priority value of 5. Removed rural residential and suburban residential parcels with an improvement value > 0 from cross timber vegetation. The remaining cross timbers vegetation areas are assigned a priority value of 5. Assigned a priority value of 5 to the priority soils provided by the City of Fort Worth that are within prairie focus areas (also provided by the City of Fort Worth). Assigned a priority value of 4 to Prairie focus areas. These prairie areas are important, but slightly less priority than the priority soils that are located within the prairie areas (prioritized in Step 3). Assigned all other areas within the study area a priority value of 0. 	 a. Wetlands, NWI b. Hydric soils, NRCS soils downloaded from Esri c. Floodplain, FEMA provided by City of Fort Worth d. Prairie focus areas, City of Fort Worth e. Seeps, City of Fort Worth f. Priority soils, City of Fort Worth g. Vegetation, TX Parks and Wildlife Ecological Mapping System h. Future Land Use, City of Fort Worth i. Parcels, compiled and provided by City of Fort Worth

Known locations of at-risk species	 Removed observations older than 2010 from the EO data. Buffered point and line source features (observations of tracked species or communities that have not been added to an EO yet) by 250'. Merged features from Steps 1 & 2 together, converted to raster and assigned a priority value of 5. Selected natural lands >=0.5 ac and assigned the priority value as calculated in Step 3. Assigned all other areas within the study area a priority value of 0. DATA NOTE: available data on all at risk species is incomplete, and the data available is generalized into large circles. 	 a. Element occurrences (EOs) from TXNDD, TPWD b. Source Features (SF) point, line, polygon from TXNDD, TPWD c. Natural vegetation, compiled from multiple sources
Ecosystem Preserva- tion Overall	 Used a weighted calculation to overlay individual results. The following weights were used for each result above: Large contiguous areas of natural land: 30% Wildlife movement: 15% Significant habitat and features: 35% Known locations of as-risk species: 20% After the overlay calculation, the values were divided into 6 priority classes	

(0-5) using equal interval classification method.

Trust for Public Land is a national nonprofit that works to connect everyone to the benefits and joys of the outdoors.

tpl.org



3000 Pegasus Park Drive

214.377.8750